TE AUPOURI and THE CROWN **DEED TO AMEND TE AUPOURI DEED OF SETTLEMENT** M.N. RAJ (le RAJ

d q

THIS DEED is	s made on the	14	day of	DECEM	BER	2013
BETWEEN						
TE AUPOURI	("Te Aupouri")				t	
AND	. ,				- - - -	
	A NUI O TE AUF	POURI TRU	ST ("the gov	vernance entit	y")	
AND					· · · ·	
THE CROWN						
					,	
					4 4 1 1	
					۰.	
					•	
					د. م. کړ	
				-		
					ι	

P Page 1

1. BACKGROUND

- A. Te Aupouri and the Crown are parties to a Deed of Settlement dated 28 January 2012 ("Deed of Settlement").
- B. Te Aupouri and the Crown wish to enter this deed to formally record certain amendments to the Deed of Settlement, in accordance with clause 4.1 of the General Matters Schedule to the Deed of Settlement.

IT IS AGREED as follows:

EFFECTIVE DATE OF THIS DEED

1.1 This deed takes effect when it is properly executed by the parties.

AMENDMENTS TO THE DEED OF SETTLEMENT

- 1.2 The Deed of Settlement:
 - 1.2.1 is amended by making the amendments set out in Schedule 1 and Appendices 1 to 6 to this deed; but
- 1.2:2. remains unchanged except to the extent provided by this deed.

DEFINITIONS AND INTERPRETATION

- 1.3 Unless the context otherwise requires:
- 1.3:1 terms or expressions defined in the Deed of Settlement have the same meanings in this deed; and
 - 1.3.2 the rules of interpretation in the Deed of Settlement apply (with all appropriate changes) to this deed.

COUNTERPARTS

1.4 This deed may be signed in counterparts which together shall constitute one agreement binding on the parties, notwithstanding that both parties are not signatories to the original or same counterpart.

) Mill Page

Cherry Courts

SIGNED as a Deed to Amend on 14 December 2013

SIGNED for and on behalf of **THE CROWN** by the Minister for Treaty of Waitangi Negotiations in the presence of:

m 7

Signature of Witness

Z. N. Chi, Witness Name:

any Occupation:

Welli-Address:

SIGNED by the Trustees of the TE RŪNANGA NUI O TE AUPOURI TRUST in the presence of:

ellen.

Kein

Signature of Witness

Michael

Witness Name:

Occupation:

Address:

TU

Honourable Christopher Finlayson

Raymond SubritzRy

Waitai Ratima Pétera

١

Tui Elizabet

Peter-Lucas Kaaka Jones

Balei ኊ Louise Kathleen Mischewski

Ū

Massey Maahia Nathan

Witana

Page 3

SCHEDULE 1

AMENDMENTS TO THE DEED OF SETTLEMENT

Deed of Settlement **Current Part and** Amendment clause reference Throughout the Replace all references to "Te Aupöuri" with "Te Aupouri". deed, general matters schedule. documents schedule. property redress schedule and the attachments Part 3. clause Insert a macron on the word "urupā" so that it reads as follows: 3.48 "They explained that Motuopao was an important urupā and wāhi tapu, which meant it had to be excluded from the Muriwhenua block and Taylor's transaction." Replace heading before clause 6.126 with the following: Part 6, clause 6 126 "Central and South Conservation Areas and Ninety Mile Beach Marginal Strip". Replace clause 6.126 with the following: "6.126 The settlement legislation will provide that: 6,126,1 any part of the Central and South Conservation Areas and Ninety Mile Beach Marginal Strip (shown marked blue and green on the plan in part 6 of the attachments) below mean high water springs ceases to be a conservation area under the Conservation Act 1987: and 6.126.2 to avoid doubt, any part of the Central and South Conservation Areas and Ninety Mile Beach Marginal Strip below mean high water springs forms part of the common marine and coastal area." After the words "taiāwhiowhio noa" insert a fullstop, so that it reads as follows: Part 7. Manawhenua "Ko tōku mana, ko tōku reo Māori ngā kaiwhakamārama i tōku mātauranga ki te Statement, page taiao, rere ki uta, rere ki tai ā, taiāwhiowhio noa. Ko..." 68, second 1 , · paragraph Part 9. Replace clause 9.1.5 with: clause 9.1.5 "9.1.5 the fee simple estate in Te Tomo a Tāwhana (Twin Pā) sites as a historic reserve, subject to Te Rünanga Nui trustees providing the Crown with a registrable right of way easement in relation to Te Tomo a Tāwhana (Twin Pā) sites in the form set out in part 6.7 of the documents schedule with Te in er Runanga Nui trustees as the administering body for the reserve; and". Replace clause 9.35 with: Part 9. clause 9.35 "9.35 The Crown will pay Te Rūnanga Nui trustees \$380,000. This payment will be made on the balance cash payment date unless agreed otherwise. This payment is provided as redress in settlement of the historical claims and has been calculated having regard to the fact that Te Rünanga Nui trustees may, at their discretion, apply that amount to pursue cultural aspirations." 22.24

SCHEDULE 1: AMENDMENTS TO THE DEED OF SETTLEMENT

	Current Part and clause reference	Amendment Replace clause 10.1 with:				
	Part 10,					
· · · · ·	clause 10.1	"10.1 The Crown will pay Te Rūnanga Nui trustees on the partial cash payment date \$9,424,160, being 80% of \$11,780,200, being the financial and commercial redress amount of \$21,040,000 less:				
t i se		10.1.1 the on-account payment of \$4,110,000 referred to in clause 10.2; and				
		10.1.2 \$5,149,800, being the total transfer values of the commercial redress properties being transferred to Te Rūnanga Nui trustees on the settlement date.				
		10.1A The Crown will pay Te Rūnanga Nui trustees on the balance cash payment date \$2,356,040, being the remaining 20% of \$11,780,200 referred to in clause 10.1."				
	Part 10,	Replace clause 10.2 with:				
- - 	clause 10.2	"10.2 The parties acknowledge that on 7 February 2012 \$4,110,000 was paid to Te Rūnanga Nui trustees on account of the settlement."				

A state

a a se

, . .

• • • .

the state .

Kh

1.15.1

. 1.

÷

1. 2-

SCHEDULE 1: AMENDMENTS TO THE DEED OF SETTLEMENT

	Current Part and clause reference	Amendment
	Part 12, clauses 12.2 to	Replace clauses 12.2 to 12.6 with new clauses 12.2 to 12.7 (with consequential re- numbering to the remainder of part 12):
	12.6	"12.2 The Crown must pay to Te Rünanga Nui trustees:
	' , .	12.2.1 on the balance cash payment date, interest on the following amounts:
n an Star Bargara - Ei Star Star	на, се с с	(a) \$21,040,000, being the financial and commercial redress amount;
	ter anno 1999 ann an 1997 anns 1997 1997 - Charles Anno 1997 anns an 1997	(b) \$16,930,000, being the financial and commercial redress amount less the on-account payment; and
		(c) \$7,505,840, being the amount referred to in clause 12.2.1(b) less the amount of \$9,424,160 referred to in clause 10.1; and
1 1	and the state of the	12.2.2 on the settlement date, interest on \$5,149,800 being the total transfer values of the commercial redress properties being transferred to Te Rünanga Nui trustees on the settlement date.
a she an	• • •	12.3 The interest under clause 12.2.1(a) is payable for the period:
and the second sec	 A Comparison of the second seco	12.3.1 beginning on 16 January 2010 being the date of the Te Hiku agreement in principle; and
an an tao an		12.3.2 ending on 6 February 2012 being the day before the on-account payment was made.
strating ,	e e santa	12.4 The interest under clause 12.2.1(b) is payable for the period:
an ¹⁹ an Arian Marine Angelana	, 177 - 172	12.4.1 beginning on 7 February 2012 being the date the on-account payment was made; and
en e		12.4.2 ending on the day before the partial cash payment date.
and the second second	$\Phi^{(0)}_{i} = - \frac{1}{2} \left(\frac{1}{2} - \frac{1}{2} \right) \left(\frac$	12.5 The interest under clause 12.2.1(c) is payable for the period:
and a second second	 A state of the second se	12.5.1 beginning on the partial cash payment date; and
	and the state of the second	12.5.2 ending on the day before the balance cash payment date.
and so the second	and the second second	12.6 The interest under clause 12.2.2 is payable for the period:
the Colorest	and a strange to the second	12.6.1 beginning on the balance cash payment date; and
1		
a that a sign of		
		12.7.1 payable at the rate from time to time set as the official cash rate by the Reserve Bank, calculated on a daily basis but not compounding;
The Context of the	e en ar terre de en	12.7.2 subject to any tax payable in relation to them; and
an a	g the grant of the second s	12.7.3 payable after withholding any tax required by legislation to be withheld."

Руч Раде б М. Л.

SCHEDULE 1: AMENDMENTS TO THE DEED OF SETTLEMENT

General Matters Schedule

	Ceneral matters Of	
	Current Part and paragraph reference	Amendment
	Part 3, paragraph 3.6.2	Replace paragraph 3.6.2 with: "3.6.2 the Crown is:
		C/- The Solicitor-General Crown Law Office Level 3 The Justice Centre 19 Aitken Street PO Box 2858 Wellington 6011
(Facsimile No. 04 473 3482".
	Part 5, paragraph 5.1	After the definition of "authorised person", insert a new definition of "balance cash payment date" as follows:
and the second s	liv E	"balance cash payment date means a date that is:
		(a) no later than ten (10) business days after the date the Crown receives a request in writing from Te Rūnanga Nui trustees for the amounts payable by the Crown under clauses 10.1A, 12.2.1 and 9.35 (or, in respect of clause 9.35, any other date agreed between the parties) to be paid, such request to be made prior to the settlement date; and
en de la companya de La companya de la comp La companya de la comp		(b) no earlier than the Crown receives notice in writing from Te Rūnanga Nui trustees that the draft settlement bill is in a satisfactory form for introduction to Parliament;".
	Part 5, Paragraph 5.1	After the definition of " deed plan ", insert a new definition of " deed to amend " as follows: " deed to amend means the deed to amend the deed of settlement signed by Te Rūnanga Nui trustees and the Crown in December 2013; and".
	Part 5, paragraph 5.1	After the definition of "on-account payment", insert a new definition of "partial cash payment date" as follows:
	an an an an Anna an Anna an Anna An Anna Anna	"partial cash payment date means a date that is five (5) business days after the date the deed to amend was properly executed by Te Rūnanga Nui trustees and the Crown in respect of the amount payable by the Crown under clause 10.1; and".
	,	Replace the definition of "settlement date" with:
	paragraph 5.1	"settlement date means the date that is 60 business days after the date on which the settlement legislation comes into force, and".

M.N. L

· · · · - · ·

Page 7

en and the second second second

,

,

۰.

. .

'n .

SCHEDULE 1: AMENDMENTS TO THE DEED OF SETTLEMENT

Property Redress Schedule

Part 5,	Replace the address for LINZ with:].
paragraph 5.2	"Level 7, Radio New Zealand House, 155 The Terrace PO Box 5501	an tao amin'ny faritr'i Angla. Angla amin'ny faritr'i Angla. Angla amin'ny faritr'i Angla.	
	Wellington 6011".	e (j. 1 Nation 12 e f. 1	
	Replace the address for the Office of Treaty Settlements with:		
:	"Level 3, The Justice Centre, 19 Aitken Street DX SX10111 Wellington 6140".	·	

1.

Documents Schedule

. . .

1996 - 199**6 - 1**998

(

	Current Part	Amendment		4 ¹	
•	Part 2.3: Protocol	Insert "or" at the end of subparagr	aph 3.1.3.		:
-11 A	with the Minister of Energy and	After subparagraph 3.1.3, insert a	new subparagra	ph as follows	
, t+	Resources, Attachment B	"3.1.4 affect any interests under Act 2011 (Section [numbe		Coastal Area	(Takutai Moana)
•	Part 3	Replace Part 3 with the Letter of C	commitment attac	ched as Appe	ndix 1 to this deed.
. *	Part 5, Statement of association	On page 114, paragraph 5 (after h word "cooperation" so it reads as it		e the word "co	operation" with the
	between Te Aupouri and Kuaka (godwit)	"Kuaka are central to Te Aupouri i leadership and cooperation."	dentity and rever	ed as a symb	ol of unity,
					· · · ·
- 1	Part 6.7	After part 6.7, insert Te Tomo a Ta attached as Appendix 2 to this dee		i) sites right o	t way easement

Attachments

Current Part	Amendment
Part 2.2	Replace the deed plan for Te Tomo a Tāwhana (Twin Pā) sites (OTS-091-34) with the deed plan attached as Appendix 3 to this deed to amend.
Part 2.2	Replace the deed plan for Beach site B (OTS-091-33) with the deed plan attached as Appendix 4 to this deed to amend.
Part 2.2	Replace the deed plan for Central and South Conservation Areas with the deed plan named Central and South Conservation Areas and Ninety Mile Beach Marginal Strip attached as Appendix 5 to this deed to amend.
Part 3	Replace Part 3 with the RFR land tables attached as Appendix 6 to this deed to amend.

1 . . .

Page 8

 $\{1, 1\}$

ì ÷

The Parties

1: The Parties to this letter of commitment ("Letter") are:

> 1.1 Te Hiku o Te Ika Iwi as represented by and through the respective Post Settlement Governance Entities (the "PSGEs") of Ngāti Kuri; Te Aupouri; NgāiTakoto: and Te Rarawa:

1.2 The Department of Internal Affairs/Te Tari Taiwhenua (the Department); and

1.3 The Museum of New Zealand, Te Papa Tongarewa ("Te Papa Tongarewa")

together "the Parties".

A summary of the role and functions of each of the Parties is provided in Annex A.

2. Te Hiku o te ika iwi means those iwi who have mana whenua and exercise tino rangatiratanga and kaitiakitanga in Te Hiku o Te Ika, namely:

2.1 Ngāti Kuri; and

2.2 Te Aupouri; and

2.3 NgāiTakoto; and

2.4 Ngāti Kahu; and

2.5 Te Rarawa.

Although Ngāti Kahu is not a party to this Letter at the date of execution, Ngāti Kahu may become a party to this Letter at any time by giving one month's written notice to the parties.

In the event that Ngāti Kahu is not a party to this Letter, the term Te Hiku o Te Ika Iwi shall mean the four iwi of Te Hiku o Te Ika that are parties to this Letter and Te Hiku o Te Ika shall have a corresponding meaning.

Definitions

N. N. S. M. State of Strategy and Strategy a

计正确分析 的复数形式 化

"Inventories"

3.

4

. d. 154.

means list of information.

Te Hiku o Te Ika Iwi as represented by and through the respective Post "Iwi parties" Settlement Governance Entities (the "PSGEs") of Ngāti Kuri; Te Aupouri: NgāiTakoto: and Te Rarawa are for the purposes of this Letter of Commitment referred to as the "lwi parties".

"Crown parties" The Department of Internal Affairs with a focus on the National Library of New Zealand and Archives New Zealand functions, and Te Papa Tongarewa are for the purposes of this Letter of Commitment referred to the contract of the second as the "Crown parties". A summary of the role and functions of each of the parties is provided in Annex A.

"Deaccessioned" the permanent removal of an item from the collections of Te Papa Tongarewa.

"National Library" National Library of New Zealand, Te Puna Mātauranga o Aotearoa (includes the Alexander Turnbull Library).

"Taonga" Taonga includes but is not limited to artifacts, heirlooms, human remains, manuscripts, archives, records, information data (including multi-media formats such as sound, still and moving images).

Context

6.

.7.

9

5. The Crown has signed deeds of settlement ("the Deeds of Settlement"), settling the historical claims of the following Te Hiku o Te Ika Iwi.

- 5.1 NgāiTakoto
- 5.2 Ngāti Kuri
- 5.3 Te Aupouri
- 5.4 Te Rarawa
- Under the Deeds of Settlement, the Crown and the lwi parties agreed to the development of this Letter to facilitate the;
 - 6.1 care and management of;
 - 6.2 access to and use of;
 - 6.3 development and revitalisation of;
 - 6.4 involvement in agreed education initiatives associated with; and
 - 6.5 involvement in research undertaken by the Crown parties or jointly with the livi parties on;

Te Hiku o Te Ika Iwi taonga whether held by Te Hiku o Te Ika whānau and hapū, or the Crown parties.

The Parties have entered into this Letter consistent with the partnership principle underlying Te Tiriti o Waitangi/Treaty of Waitangi.

8. The Parties acknowledge that this common commitment is intended to support the contribution that the Parties make towards the shared vision between the Crown and the lwi parties as set out at paragraph 12 and the achievement of the outcome set out at paragraph 15.

This Letter of Commitment is one of a suite of documents including the Social Accord and the Department portfolio agreement that together sets out the relationship expectations of and the commitments made between the Department of Internal Affairs and the lwi parties. The specific expectations of and commitments made between Te Papa and the lwi parties are set out in this Letter of commitment.

Purpose

10. The purpose of this Letter is to give greater definition to how the parties intend to develop an enduring relationship and collaborate on matters related to the care and

management, use, development and revitalisation of, and access to, Te Hiku o Te Ika Iwi taonga.

11. The Parties recognise the following matters, which will guide them in giving effect to the purpose of this Letter and will be discussed as part of the development of the work plans:

11.1 the significance of Te Hiku o Te Ika Iwi taonga to the maintenance and development of Te Hiku o Te Ika culture and to enriching the cultural life of New Zealand;

- 11.2 that Te Hiku o Te Ika iwi taonga is held and looked after by Te Hiku o Te Ika whānau, and hapū, and also by the Crown parties to this Letter;
- 11.3 that active and meaningful engagement by the Crown parties with Te Hiku o Te lka in the care and management, use, development and revitalisation of, and access to, Te Hiku o Te Ika iwi taonga is required as agreed in the work plans; and

11.4 the need for an enduring and collaborative relationship to be developed between the lwi parties and the Crown parties.

Vision

12. The Crown and the lwi parties have a shared vision:

The communities, whanau, hapū and iwi of Te Hiku o Te Ika are culturally, socially and economically prosperous. Kia whiwhi nga hapori, whānau, hapū me nga iwi o Te Hiku o Te Ika i te oranga tonutanga, kia ranea.

13. The Parties will contribute to the achievement of the shared vision.

This vision recognises the important connection between Te Hiku whānau, hapū and iwi with their taonga and the importance of this relationship to the wellbeing of their people.

Outcome

14.

15. The Parties are committed to making a contribution to the following outcome:

Culturally strong Te Hiku o Te Ika: the members of Te Hiku o Te Ika Iwi have a strong and vital culture, history, language and identity; including the preservation and protection of taonga both tangible and intangible.

- 16. The Parties recognise that Te Hiku o Te Ika Iwi has responsibilities in relation to taonga that is both tangible and intangible, such as te reo Māori and Mātauranga Māori.
- 17. The Parties recognise that the department has responsibilities in relation to the preservation and protection of taonga that is tangible only.
- 18. The department will also contribute to other relevant outcomes as mutually agreed.

Effect

19. The Parties acknowledge that this Letter is not intended to constitute a contract between the parties or to be enforceable by law. However, the Parties are committed

-			DEED TO AMEND TE AUP	OURI DEED OF SETTI	EMENT			
		APPEND Develo	IX 1: LETTER OF COMMITMENT REL PMENT AND REVITALISATION OF, A	ATING TO THE CARE	AND MANAG	ement, us IWI Taong	E, A	· · · · · · · · · · · · · · · · · · ·
anton tra Storage ato	1 • 1		rking together in good faith in a pution to the achievement of the				make a	
a se se se se se se se se se se se	20.		rcing of activities under this Lett e department's priorities and the				nd align	
	21.	Letter	vi parties acknowledge that all are subject to the legislative rig parties operate and the terms u s.	phts and obligation	s under whi	ch the res	spective	n de ^{la} comp a de la companya na servici
	Devel	opment	t of Work Plans	<u>.</u> .			• •	
	22.	single consis	12 months of the signing of this work plan with the lwi parties tent with the purpose of this Let tually agreed that may be specif	s on matters of co tter and, on a case	bllective imp by case ba	ortance t sis, other	hat: are matters	1993 - 1993 1993 - 1995 1993 - 1994 - 1994 1993 - 1995 - 1995 19
n i julija se	· · ·	22.1	provide the detail of the com respective Crown party;	mitments agreed	by the lwi	parties an	d each	
ing sinten av	. × 4	;22.2 ;	set out a timetable and milestor	nes for delivering o	n any agreed	l commitn	ients;	
$\left(e^{i\phi_{1}}\right)^{1} \in \left(0, 1\right)$	13 - ¹ 4 - 4	22.3	confirm the responsibilities for commitments;	or the various Pa	rties in mee	eting the	agreed	
e e serve d'Alexan	хл. • •	22.4	identify a process for resolving	any issues or dispu	ites;			
		22.5	identify key contact persons for	the Parties;				
tan ay sha		22.6	provide for mutually agreed out	comes; and			at a sura a	an an that are
	, t -	22.7	provide for the work plans to be	reviewed at an An	nual Hui.	· · ·	•	tan ang ang ang ang ang ang ang ang ang a
	23.	respec	opics for the work plans will b tive Crown party and will ref ns and duties of the Parties.				specific	
	Work	Plan To	opics			i '	1. 1. 1	к
	Work	Plan To	pics Shared by all Parties		-		; ,	ta și tra
	24.		ial topics for each of the respecter not limited to, the topics identifi		joint work p	ans may i	include,	
1 de Estav	25.	Collab parties	orative care and management	of Te Hiku o Te II	ka lwi taong	a held by	Crown	
e		25.1	to facilitate access for member taonga.	rs Te Hiku o Te Ik	a lwi to Te	Hiku o Te	lka lwi	•
Ale por en	•	25.2	to provide ad v ice and guidan importance to the lwi parties.	ce on taonga and	d cultural h	eritage is	sues of	
an tha tha an Chan an tha an tha an tha			to work collaboratively with the develop and maintain inventorie				able, to	en a le da y é Transferencia

 $z \to \bar z$

. . .

Page 12 Rh M.V

· · · · · · · · · · · · · · · · · · ·		DEED TO AMEND TE AUPOURI DEED OF SETTLEMENT	· · · ·
		DIX 1: LETTER OF COMMITMENT RELATING TO THE CARE AND MANAGEMENT, DPMENT AND REVITALISATION OF, AND ACCESS TO, TE HIKU O TE IKI IWI TAOI	
	25.4	to work collaboratively with the lwi parties to research Te Hiku o taonga.	Te Ika Iwi
·	25.5	to work with the lwi parties to develop metadata for Te Hiku o Te lka k	wi taonga.
an a	25.6	to work collaboratively with the lwi parties on taonga care, manager storage.	ment, and
an a		to develop mutually beneficial research projects that enha understanding of Te Hiku o Te Ika lwi taonga and Te Hiku o Te Ika lwi	
26.	Sharin heritag	ng knowledge and expertise associated with Te Hiku o Te Ika, lv ge:	vi cultural
e di setto di segn Secondo di secono Secondo di secono	26.1	to share access to databases and/or catalogues specific to collect taonga, subject to licence and contractual arrangements conce databases and/or catalogues.	
	26.2	to share information relating to:	* 17
	n an	26.2.1 database use and research methodologies specific to, or the applied towards, Te Hiku o Te Ika lwi taonga;	at can be
an a	e (17)	26.2.2 ways in which the lwi parties can encourage the use of their community and education; and	taonga in
and a the construction National Construction		26.2.3 the history and cultural significance of Te Hiku o Te Ika lo where the lwi parties consider it appropriate to share this inform	
n da an an an Anna Anna Anna Anna Anna A	26.3	to work together on exhibition planning processes and related activitie to Te Hiku o Te lka lwi taonga.	es specific
n gonar a stradara. Na stradar a stradara	26.4	to seek advice from the lwi parties, regarding specific policy an guidance as it relates to Te Hiku o Te Ika lwi taonga on issues they appropriate to share.	
27. *** /		tunities for increased learning and capacity building relating to Te Hiku onga through:	
	27.1	conservation and training in taonga preservation;	An space of the
	27.2	collection management systems;	and the second second
	27.3	digitisation initiatives; and	
•	27.4	training and development, with possible internships.	
Work	Plan To	opics Specific to Crown parties	
28.		tial topics for Crown parties' respective work plans may include, bu I to, the topics identified below.	it are not

Page KL) 1. ./) 11

·			DEED TO AMEND TE AUPOURI DEED OF SETTLEMENT	
	4 .	APPEND DEVELC	IX 1: LETTER OF COMMITMENT RELATING TO THE CARE AND MANAGEMENT, USE, OPMENT AND REVITALISATION OF, AND ACCESS TO, TE HIKU O TE IKI IWI TAONGA	
en en la companya de			opics Particular to the Department of Internal Affairs National Library of I functions	•
	29.	Collab	porative care and management of taonga:	
			to work with the lwi parties to develop processes to record what material relating to Te Hiku o Te Ika Iwi taonga is being accessed from the collections.	
			to work with the lwi parties to facilitate the access of members of ngā iwi, ngā hapū me ngā whānau o Te Hiku o Te Ika to material relating to Te Hiku o Te Ika lwi taonga, for example the provision of copies of material.	n ola ener Secondaria Antonia
an a			to work with the lwi parties to develop protocols concerning the use of and access to material relating to Te Hiku o Te Ika lwi taonga.	
		29.4	to work with the lwi parties to develop exhibition opportunities relating to Te Hiku o Te lka lwi taonga.	۰۰ ۱۹۹۹ - ۲۰۰۹ ۱۹۹۹ - ۲۰۰۹ - ۲۰۰۹ - ۲۰۰۹
$\int_{ x \leq 1} \frac{e^{i x}}{ x \leq 1} = \frac{1}{2} \frac{e^{i x}}{ x }$			to provide the lwi parties with the opportunity to share their mātauranga regarding key activities and events at National Library relating to Te Hiku o Te Ika lwi taonga.	n 1990 - State 1990 - State 1990 - State 1990 - State
the data to d	30.	Sharin	g knowledge and expertise associated with Te Hiku o Te Ika Iwi taonga:	
u Marsan (Marsan), Ala		30.1	to share knowledge and expertise on known Te Hiku o Te Ika Iwi taonga held in New Zealand and overseas.	
, , , , , , , , , , , , , , , , , , ,	a toga y	30.2	to broker relationships with New Zealand and international libraries and heritage organisations.	
۰.	31.	Educa	tion initiatives:	
e de Alexa y Made A	de esta a s	: 31. 1	to share National Library knowledge and expertise related to literacy and learning.	
	Work I functio			
• • (=	32.	Collab	orative care and management of taonga:	
			to work with the lwi parties to develop processes to record what material relating to Te Hiku o Te Ika lwi taonga is being accessed from the collections.	n in sin en Nites to see se
	•	tur et e	to work with the lwi parties to facilitate the access of members of ngā iwi, ngā hapū me ngā whānau o Te Hiku o Te Ika to material relating to Te Hiku o Te Ika iwi taonga, for example the provision of copies of material.	n territoria. En l'alterna
n an			to work with the lwi parties to develop protocols concerning the use of and access to material relating to Te Hiku o Te Ika lwi taonga.	
Ngalan Santa Ngalan Santa Santa Ngalan Santa Santa	· · · ·	32.4	to develop a process whereby Te Hiku o Te Ika Iwi taonga is identified and the Iwi parties have the opportunity to acquire such taonga in accordance with process set out in section 25 of the Public Records Act 2005.	a ¹ an an An
anta di seguna di s Anto di seguna di seg Anto di seguna di seg		32.5	to develop a process to provide information to the lwi parties on the type of research being conducted when Te Hiku o Te Ika lwi taonga is being accessed.	

Page 14 (\mathcal{D}) K hu

£ s

		·	DEED TO AMEND TE AUPOURI DEED OF SETTLEMENT	
	. <u>i</u>	APPEND DEVELC	IX 1: LETTER OF COMMITMENT RELATING TO THE CARE AND MANAGEMENT, USE, OPMENT AND REVITALISATION OF, AND ACCESS TO, TE HIKU O TE IKI IWI TAONGA	
	33.	Monite	pring delivery of service:	
		33.1	to develop processes to monitor the effectiveness of the relationship with and services to the lwi parties in achieving outcomes mutually agreed in the work. plans.	
	34.	Analy	sis and reporting:)
			to prepare and prioritise a list of key questions to ask regularly in written reports to the lwi parties which will help Archives New Zealand achieve outcomes mutually agreed in the work plans.	
	35.	Advice	e for public offices and local authorities on access to Te Hiku o Te Ika lwi taonga:	$\sim 2^{-1}$
a de transmissiones e ser en la ser en la e ser en la		00.1	to consult with the lwi parties, and advise public offices and local authorities on best practice in making access decisions for access to Te Hiku o Te Ika lwi taonga held as public archives and local authority archives.	andri an an an Ar An An An An An An
$\sum_{i=1}^{n-1} \left(\frac{1}{1-\alpha_i} - \frac{1}{\alpha_i} + \frac{1}{\alpha_i} \right)$	Work	Plan To	opics Particular to Te Papa Tongarewa	
an a	36.		pa Tongarewa will work with the lwi parties in relation to the work plan topics set this section consistently with the principle of Mana Taonga which:	
n a tratactica 1	, <u>;</u> +	36.1	recognises the relationships between iwi, hapū and whānau with their taonga; and	
n de Constant 1917 - De Galeria 1917 - De Meria			seeks the input of communities for guidance on how their taonga should be managed, cared for, exhibited, or represented and gives all people who have taonga in Te Papa Tongarewa's collections a special connection to the marae – Rongomaraeroa; and	
an ta sa ing Tang ta sa ga atao a		36.3	shapes and informs many of the museum's activities and provides guidance for staff in the research, care, and management of taonga.	
	37.	Collab	porative Care and Management of Taonga:	· · · · · · · · · · · · · · · · · · ·
ester i	t, i,	37.1	to maintain an inventory of Te Hiku o Te Ika iwi taonga held at Te Papa Tongarewa.	
		37.2 ,	to work with the lwi parties to develop processes to record what material relating to Te Hiku o Te lka lwi taonga is being accessed from the collections.	s
the second second	•	n n st	to work with the lwi parties to facilitate the access of members of ngā iwi, ngā hapū me ngā whānau o Te Hiku o Te Ika to material relating to Te Hiku o Te Ika lwi taonga, for example the provision of copies of material.	
i e statistica i statistica e statistica Maria tatistica Maria tatistica	· · ·	in an in Ar an	access of others to material relating to Te Hiku o Te Ika iwi taonga. For example advising Te Hiku o Te Ika of any access restrictions to taonga required	
tan Santa Santa Santa Santa			to develop a process to provide information to the lwi parties on the type of research being conducted when Te Hiku o Te Ika lwi taonga is being accessed.	
s	•	37.6	to work with the lwi parties to develop exhibition opportunities.	pri ing

(QQ) Rev Page 15 M.M. A M

¢ ()

; • <u>.</u>		DEED TO AMEND TE AUPOURI DEED OF SETTLEMENT	
		DIX 1: LETTER OF COMMITMENT RELATING TO THE CARE AND MANAGEMENT, USE, DPMENT AND REVITALISATION OF, AND ACCESS TO, TE HIKU O TE IKI IWI TAONGA	
Maria California (California)	37.7	to provide opportunities to promote Te Hiku o Te Ika lwi artists at Te Papa Tongarewa.	I
38.	Educa	ation and training initiatives:	
	38.1	to work with the lwi parties regarding education initiatives including on how their stories may be included in existing resources and the development of new resources.	
	38.2	to work with the lwi parties to develop training opportunities for members of ngā iwi, ngā hapū me ngā whānau o Te Hiku o Te Ika.	
na (* 24. šv. – 2 . 39.) 5 ∋ 1 µ - √y		ovide the lwi parties the opportunity to share their mātauranga regarding key ies and events at Te Papa Tongarewa:	r . 1997 -
the constant	39.1	to recognise the PGSEs of the Te Hiku o Te Ika lwi as iwi authorities for those iwi in relation to taonga issues.)
$= \sum_{\substack{i=1,\dots,n\\j \in I}} \sum_{\substack{i=1,\dots,n\\j \in I}} \frac{1}{i} \sum_{\substack{i=1,\dots,n\\j \in I}}$	39.2	to recognise the priority that Te Hiku o Te Ika place on the acquisition of their taonga that is deaccessioned by Te Papa Tongarewa, and consult with them and provide them with the opportunity to acquire such taonga.	
. Na stran Statistica - 40. to s 199	Sharir kaupa	ng knowledge and expertise associated with Te Hiku o Te Ika cultural heritage pa:	3. 24 − 1 − 1
n and the Book and the regularized states	40.1	to share knowledge and expertise associated with Te Hiku o Te Ika Iwi cultura heritage kaupapa, including the following:	
a da ang kana na ang kana	· '	40.1.1 Legislation (e.g. the Protected Objects Act) museum policies and practices.	1
and construction and	¢ °.		see Tala at a second
	1.57.3	40.1.3 Te Hiku o Te Ika iwi taonga held in New Zealand and overseas.	ange war en en e
		to actively facilitate Te Hiku o Te Ika relationships with New Zealand and international museums, galleries and heritage organisations.	n de la grande de la 1 November 1997 - Parla de la grande de
	40.3	to actively facilitate opportunities for access and reconnection of Te Hiku on Te Ika iwi taonga.))
	Te Pa	pa Tongarewa and the lwi parties will also work together on:	
(1,1,1,1,1,1,1,1,1,1,1,1,1,1,1,1,1,1,1,	41.1		ne et en forsense. Extres forense XV
a de produce de la companya de la co	41.2	Advice on cultural centre development.	
	41.3	Commercial Initiatives - (e.g. publications).	
	41.4	lwi Exhibition partnership.	en na san san san san san san san san san
a the second	41.5	Contributing to a central portal - web links.	
			a general de las Asia

M.N. L P1 H U h

		DEED TO AWIEND TE	E AUPOURI DEED OF SETTLEMENT	
		PENDIX 1: LETTER OF COMMITMEN EVELOPMENT AND REVITALISATION	IT RELATING TO THE CARE AND MANAGEMENT, UNIT OF, AND ACCESS TO, TE HIKU O TE IKI IWI TAON	JSE, IGA
	Ongo	g Relationships		· · · · · · ·
	42.	The Parties agree to meet annual	lly ("Annual Hui"), at a date to be mutually ag	reed.
a di seri di se	43.	The inaugural Annual Hui of the his Letter.	Parties will be held within 3 months of the	signing of
and a second of the	44.	The Parties will jointly take respor	nsibility for confirming the Annual Hui and hu	i agenda:
	45.	Each party will meet its own cost o	of attending the Annual Hui.	n ar shara
	Comn	nication		en de Reiser de la composition de la co La composition de la c
	46.	he Parties commit to:		
		6.1 maintain effective commun arising from this Letter and	nication with one another on any concerns a d its implementation;	nd issues
$\sum_{\alpha \in \mathcal{A}_{\alpha}} e^{-i\alpha \alpha} e^{-i\alpha $	jini s	6.2 as far as reasonably pract management and staff;	ticable, provide opportunities for meetings o	f relevant
\$12 the start of the start of the start			acticable, train relevant employees of the I le aware of this Letter and the practical tas	
	 	•••	ticable, inform other organisations with whom ncies and stakeholders about this Letter a	
na ^{ta} ti satista	e e e e	6.5 include a copy of this Lette	er on the Crown parties' websites.	i, 2
<i>i</i>	Chang	s to Policy and Legislation Affe	ecting this Letter	
		herever practicable, with the l	itments in this Letter, the Crown parties wi lwi parties on policy development or revie ka lwi taonga and provide for opportunities f lopments.	ew which are requ
Program Ser	n ar ti	evelopment or any proposed leg	ults with the public or with Māori generally gislative amendment to the statutes under ch impacts on the purpose of this Letter, th	on policy which the
ya ta sa kata da sa Mana kata sa sa			e proposed policy development or proposed l onsultation will be occurring;	legislative
e de la companya de	•	decision-making process,	n sufficient information and time for participat including 'the preparation and making of any of the matters that are subject to the cor	informed
n ag Chailtean Stairtean An Stairtean			with an open mind and genuinely consider a ubmissions of the lwi parties in relation to a the consultation;	
			÷	

De Ras M.M.

Page 17 *P*1

ţ

•

. ئە

÷.

., '

< 14

٠.

DEED TO AMEND TE AUPOURI DEED OF SETTLEMENT APPENDIX 1: LETTER OF COMMITMENT RELATING TO THE CARE AND MANAGEMENT, USE, DEVELOPMENT AND REVITALISATION OF, AND ACCESS TO, TE HIKU O TE IKI IWI TAONGA 48.4 use best endeavours to meet when requested by either party to discuss options to resolve concerns: and 48.5 advise the lwi parties of the final outcome of any such consultation. **Dispute Resolution** 49. In the event that the Parties cannot agree on the implementation of this Letter, or agree . revised terms following a five yearly review of this Letter, then a meeting will be convened between the Trust and the Chief Executive and then the Minister of Internal Affairs or, in the case of Te Papa Tongarewa, the Chairperson of the Board with any party giving at least one month's notice of request for a meeting. 1.15 **Review Provision** This Letter will be reviewed by the Parties every five years or earlier where there is a 50: . • change or a proposed change to the legislation or policy relevant to the Crown parties that have the potential to affect the matters covered by this Letter. This review will take place at the Annual Hui of the Parties, to ensure that the commitments entered into in this Letter remain relevant and continue to capture the purpose of this Letter. 51. The Parties will negotiate any amendments to provisions at this time and may sign a new Letter which will take effect upon signing. Chairperson Colin MacDonald Te Rūnanga o NgāiTakoto: Chief Executive **Department of Internal Affairs** Date: Te Tari Taiwhenua Date: Mike Houlihan Chairperson Te Manawa O Ngāti Kuri Trust: • • • Chief Executive $(x_{1})_{i \in \mathbb{N}} = (x_{1})_{i \in \mathbb{N}} = (x_{1})_{i \in \mathbb{N}}$ Museum of New Zealand Date: Te Papa Tongarewa Date: . . 1.014 Chairperson Rhonda Paku Te Runanga Nui o Te Aupouri Trust: Acting Kaihautū , and the second second Museum of New Zealand Te Papa Tongarewa Date: Date: 1.1.2 Chairperson Te Rünanga o Te Rarawa:

Date:

e esta asola Nacional

Page 18

Annex A: Description of the lwi parties and summary of the role and functions of the Crown parties

Te Rünanga Nui o Te Aupouri Trust

Te Rūnanga Nui o Te Aupouri Trust ("Te Rūnanga Nui") is the post-settlement governance entity for Te Aupouri. Te Rūnanga Nui is responsible for administering both the historical and fisheries settlements on behalf of the present and future members of Te Aupouri andm through its subsidiaries, the commercial and social development of Te Aupouri. Prior to the establishment of Te Rūnanga Nui, Te Aupouri had been represented by a number of different iwi entities including the Aupouri Maori Trust Board, Te Aupouri Fisheries Trust and Te Rūnanga o Te Aupouri Incorporated. The last of the other entities will be wound up when the Te Aupouri Settlement Act is passed and Te Rūnanga Nui will then be the single iwi authority for Te Aupouri.

The Deed of Settlement between Te Aupouri and the Crown was signed on 28 January 2012, and it is expected that the Settlement Legislation will be enacted sometime in 2014. The Trust Deed and the Deed of Settlement are available from Te Rūnanga Nui offices or online at www.teaupouri.iwi.nz

Department of Internal Affairs, Te Tari Taiwhenua

The Department of Internal Affairs (the Department) serves and connects people, communities and government to build a safe, prosperous and respected nation. The Department is responsible to six Ministers administering one Vote across seven. Ministerial portfolios.

2. The Department's portfolios are Internal Affairs (including the Government Chief Information Office, the National Library and Archives New Zealand), Ministerial Services, Ethnic Affairs, Civil Defence, Racing, Local Government and the Community and Voluntary sector (including the Office for the Community and Voluntary Sector).

The Minister of Internal Affairs oversees the Government's ownership interests in the Department which encompass its strategy, capability, integrity and financial performance.

4. The Department:

1.

: 3.

a: provides direct services to people, communities and government;

b. provides policy advice to government;

even, start to c. a regulates peoples activity, encourages compliance and enforces the law; and

d. monitors performance.

Another Standard Conternal Affairs National Library of New Zealand, Te Puna Mātauranga o Aotearoa functions

5. On 1 February 2011, the National Library of New Zealand was integrated into the Department of Internal Affairs.

Page 19

6.

7.

计存在分词 化

h. ·

- The National Library of New Zealand is set up under the National Library of New Zealand (Te Puna Mātauranga o Aotearoa) Act 2003 ("Act"). Under section 7 of the Act, the purpose of the National Library is to enrich the cultural and economic life of New Zealand and its interchanges with other nations by, as appropriate: ·
- a. collecting, preserving, and protecting documents, particularly those relating to New Zealand, and making them accessible for all the people of New Zealand, in a manner consistent with their status as documentary heritage and taonga; and
 - supplementing and furthering the work of other libraries in New Zealand; and
- working collaboratively with other institutions having similar purposes, including C. those forming part of the international library community.
- The Alexander Turnbull Library forms part of the National Library. Under section 12 of the Act, the purposes of the Alexander Turnbull Library are:
- to preserve, protect, develop, and make accessible for all the people of New ; a. Zealand the collections of that library in perpetuity and in a manner consistent with their status as documentary heritage and taonga; and
- to develop the research collections and the services of the Alexander Turnbull h Library, particularly in the fields of New Zealand and Pacific studies and rare books; and
- c. to develop and maintain a comprehensive collection of documents relating to New Zealand and the people of New Zealand.

Department of Internal Affairs Archives New Zealand, Te Rua Mahara o te Kāwanatanga) functions

- On 1 February 2011, Archives New Zealand was integrated into the Department of 8. Internal Affairs.
- The Public Records Act 2005 sets out the functions of the Chief Archivist and the role of 9. the archives repository, Archives New Zealand.

The Chief Archivist has a leadership role in advising on and monitoring the information 10. management practices of public sector agencies. This includes developing standards ÷ for information creation and maintenance, and providing advice and training for those implementing these standards. In due course public records of long-term value become. public archives under the control of the Chief Archivist. Among the public archives there are records that are considered taonga of Te Hiku o Te Ika. The Chief Archivist is also responsible for ensuring the preservation of public archives, and facilitating public access to and use of public archives.

e este 11. The Chief Archivist has a responsibility to provide leadership and support for archival a Art and a activities across New Zealand including the safekeeping of private, iwi, hapū, and community records. Archives New Zealand endeavours to improve access for Māori and other communities to records of significance to them. Maintaining a presence and working with iwi, hapu and the wider community, ensures the Chief Archivist is able to consult effectively with Māori on recordkeeping and archive issues.

12. Records of long-term value are transferred to the public archive on the authority of the Second Second Chief Archivist who has the statutory responsibility to determine whether to keep or dispose of public records.

Page 20

	DEED TO AMEND TE AUPOURI DEED OF SETTLEMENT
an a	APPENDIX 1: LETTER OF COMMITMENT RELATING TO THE CARE AND MANAGEMENT, USE, DEVELOPMENT AND REVITALISATION OF, AND ACCESS TO, TE HIKU O TE IKI IWI TAONGA
13.	The majority of the public archives are held in Archives New Zealand's repositories in Auckland, Wellington, Christchurch and Dunedin. Some public Archives are held by approved repositories.
. 14. ,	Access to the public archive is promoted through a variety of technological formats and by way of customer assistance and support in each of Archives New Zealand's four reading rooms across the country, a remote enquiries service, and an increasing online digital presence.
The	Museum of New Zealand Te Papa Tongarewa (Te Papa)
and the first state of the	Gallery. Its purpose, as stated in the Act, is to "provide a forum in which the nation may present, explore, and preserve both the heritage of its cultures and knowledge of the
. (The Museum of New Zealand Te Papa Tongarewa Act defines Te Papa's functions as to:
seletine english sere	a. collect works of art and items relating to history and the natural environment;
n en grande en de la seconda de la second La seconda de la seconda de La seconda de la seconda de	b. be an accessible national depository for collections of art and items relating to history and the natural environment;
	.c. develop, conserve and house securely the collections of art and items relating to history and the natural environment;
an a	d. exhibit, or make available for exhibition by other public art galleries, museums, and allied organisations, such material from its collections as the Board determines;
a taka shina ata	e. conduct research into matters relating to the collections or associated areas of interest and to assist others in such research;
en en en en	f. provide an education service in connection with its collections;
	g. disseminate information relating to its collections, and to any other matters relating to the Museum and its functions;
an a	service, and in providing appropriate support to other institutions and organisations
e hja vite vete	i. co-operate with other institutions and organisations having objectives similar to those of Te Papa;
s i standard de la seconda	j. make best use of the collections in the national interest; and
an an Anna Anna Anna	k. design, construct and commission any building or structure required by the Museum.
17.	In performing its functions Te Papa must:
toto and and Anna anna Anna anna	a. have regard to the ethnic and cultural diversity of the people of New Zealand, and the contributions they have made and continue to make to New Zealand's cultural life and the fabric of New Zealand society;

M.N. OD

e II

- b. endeavour to ensure both that the Museum expresses and recognises the mana and significance of Māori, European and other major traditions and cultural heritages and that the Museum provides the means for every such culture to contribute effectively to the Museum as a statement of New Zealand's identity; and
- c. endeavour to ensure that the Museum is a source of pride for all New Zealanders.

Core Values

- 18. Te Papa is guided by the following core values:
 - a. Kaitiakitanga as guardian of the nation's collections;
 - b. Manaakitanga in caring for our communities;
 - c. Mātauranga through seeking and sharing knowledge and learning;
 - d. Whanaungatanga in caring for each other; and
 - e. Hiranga in aspiring to excellence.

Strategic Direction

- 19. Te Papa's vision for the future is e huri ngākau ana changing hearts, e huri whakaaro ana changing minds, and e huri oranga ana changing lives. The Museum's role is to act as a forum for change in Aotearoa New Zealand. It is to help people form ideas about the world, through experiencing and sharing different perspectives, so that they can take action from an informed position.
- 20. At the heart of Te Papa's vision and long-term strategy are the philosophies of, Mana Taonga, Museology and Learning.

Mana Taonga

21. Mana Taonga encapsulates the relationship between people, taonga and narratives. It enables Te Papa to design and disseminate models of collaboration and co-creation that shares authority and control with iwi, whilst recognizing, embracing and representing the changing demographics of Aotearoa New Zealand.

Museology

22. Te Papa works in collaboration with communities and individuals to deliver experiences that are current, fast moving, impactful, meaningful and relevant nationally and globally,

Learning

- 23. Te Papa encourages experimentation that allows us to try new ideas and generate new knowledge, upon which we reflect and adapt our beliefs and actions, change behaviours and enhance our performance.
- 24. The aim is that all experiences in Te Papa engage and inspire people, and help them to learn how they can have a positive impact on Aotearoa New Zealand and the world.

25. In developing the vision and long-term strategy, Te Papa recognises that it is operating in a dynamic and diverse country. All Te Papa's activities are informed by an awareness of the value and significance of Tangata Whenua and all other peoples who have made Aotearoa New Zealand home.

ία er a

1.114

÷

.

The strategic priorities outlined below present the greatest opportunity for effecting 26. change. They also identify how Te Papa itself will develop and change in order to achieve its vision.

1. 1. 1.

::::,.,

.

and the second second

۰,

. .

- C 1.10 and states a

1 ! $1 \cdot t^2$ • • • Sheet in the state

the generative

•. .

an cont

 $(-\frac{1}{2})$. . . , , · . ·

No. 2 March 1997 Advention .

11. -

. V -Page 23 kp V

Strategic priorities

(

	Perspectives	Impact	on the nation - strategic p	oriorities	
	To reflect New Zealand's identities, past, present, and future, both nationally and internationally, Te Papa will prioritise the following.	Accessing all areas Te Papa will share its collections, skills and knowledge with the diverse communities across Aotearoa New Zealand and overseas.	Being a forum for the future As a cultural and intellectual leader, Te Papa will signpost pathways to the future by initiating, hosting and engaging in debates that explore a wide range of contemporary issues.	Housing the treasures Taonga (treasures), within the guardianship of Te Papa will be at the heart of the Museum's activities.	
	To preserve taonga (treasures), and nurture exploration, curiosity and debate, Te Papa will prioritise the following.	Saving the planet Te Rapa will engage and excite by conducting leading edge research and by communicating and modelling environmentally responsible practices that are smart, accessible, and inspiring.	Connecting with people Te Papa will make learning an engaging and entertaining experience. Te Papa will set the highest possible standards for an integrated and welcoming experience.	Sharing authority Te Papa will share decision-making with iwi (tribes), communities, and individuals with respect to managing and understanding their taonga (treasures).	
1	Perspectives	Developing Te Papa - strategic priorities			
	To invest, learn and empower, Te Papa will prioritise the following.	Going digital Te Papa will use communication technologies to achieve its strategic priorities.	Keeping fit Te Papa will recognise that every experience is an opportunity for shared learning and that its future depends on the continuous development of its staff.	Staying in touch Te Papa will be aware that communication is two-way, and built on trust and transparency.	
	To be a successful business, Te Papa will prioritise the following.	Getting down to business Te Papa will be commercially successful, entrepreneurial by nature, and disciplined with its business processes.	Telling our story Te Papa will be a persuasive and inspiring advocate on its own behalf and that of the museum, gallery, and heritage sector.	Building sustainable leadership Te Papa will be proactive, flexible, and nimble in its systems, processes, and decision-making.	

Rp A Page 24 ЬIJ

		· · · ·	¥	a bar da se
				ENT
		IAWA (TWIN PĀ) SITES RIGHT C	T WAI EASEW	
		Form 3		
, stratenis per Ea	asement instrum	nent to grant easement or <i>profit à p</i> or create land covenant	rendre,	
	Sections	90A and 90F, Land Transfer Act 1952	, j	n shi na shekara. Ta ka shekara
· · · · · · · · · · · · · · · · · · ·	;	í		1
Land registration distric	<u>ct</u>	ВАР	CODE	
North Auckland				
	•	·		
Grantor		Surname must be <u>underlined</u>	· · · · · · · · · · · · · · · · · · ·	1
Te Runanga Nui o Te	Aupouri		1	
Grantee		Surname must be <u>underlined</u>		en en e
	en in Right of N	ew Zealand acting by and through t	he Minister of	
Conservation				
				-
Grant* of easement or p			1	1 .
the Grantee (and, if so s	stated, in gross) th	r of the servient tenement(s) set out in Sch ne easement(s) or <i>profit à prendre</i> set out ule A, with the rights and powers or provis	t in Schedule A, or	
the Grantee (and, if so s creates the covenant(s) Annexure Schedule(s).	stated, in gross) th set out in Schedu	ne easement(s) or <i>profit à prendre</i> set out ule A, with the rights and powers or provis	t in Schedule A, or	
the Grantee (and, if so so creates the covenant(s)	stated, in gross) th	ne easement(s) or profit à prendre set out	t in Schedule A, or	
the Grantee (and, if so s creates the covenant(s) Annexure Schedule(s). Dated this Attestation	stated, in gross) th set out in Schedu	ne easement(s) or <i>profit à prendre</i> set out ule A, with the rights and powers or provis 20	t in Schedule A, or	1
the Grantee (and, if so s creates the covenant(s) Annexure Schedule(s).	stated, in gross) th set out in Schedu	ne easement(s) or <i>profit à prendre</i> set out ule A, with the rights and powers or provis	t in Schedule A, or	- - - -
the Grantee (and, if so s creates the covenant(s) Annexure Schedule(s). Dated this Attestation	stated, in gross) th set out in Schedu	20 Signed in my presence by the Grantor	t in Schedule A, or	
the Grantee (and, if so s creates the covenant(s) Annexure Schedule(s). Dated this Attestation	stated, in gross) th set out in Schedu	Pre-easement(s) or profit à prendre set outure ule A, with the rights and powers or provis 20 Signed in my presence by the Grantor Signature of witness	t in Schedule A, or sions set out in the	
the Grantee (and, if so s creates the covenant(s) Annexure Schedule(s). Dated this Attestation	stated, in gross) th set out in Schedu	20 Signed in my presence by the Grantor	t in Schedule A, or sions set out in the	
the Grantee (and, if so so creates the covenant(s) Annexure Schedule(s).	stated, in gross) the set out in Schedu	Pre-easement(s) or profit à prendre set outure uie A, with the rights and powers or provis 20 Signed in my presence by the Grantor Signature of witness Witness to complete in BLOCK letters printed) Witness name	t in Schedule A, or sions set out in the	
the Grantee (and, if so s creates the covenant(s) Annexure Schedule(s). Dated this Attestation See annexure schedule Signature [common seal]	stated, in gross) the set out in Schedu	Pre-easement(s) or profit à prendre set outure A, with the rights and powers or provis 20 Signed in my presence by the Grantor Signature of witness Witness to complete in BLOCK letters printed) Witness name Occupation	t in Schedule A, or sions set out in the	
the Grantee (and, if so so creates the covenant(s) Annexure Schedule(s).	stated, in gross) the set out in Schedu	Pre-easement(s) or profit à prendre set outure uie A, with the rights and powers or provis 20 Signed in my presence by the Grantor Signature of witness Witness to complete in BLOCK letters printed) Witness name	t in Schedule A, or sions set out in the	
the Grantee (and, if so s creates the covenant(s) Annexure Schedule(s). Dated this Attestation See annexure schedule Signature [common seal]	stated, in gross) the set out in Schedu	Pre-easement(s) or profit à prendre set outure A, with the rights and powers or provis 20 Signed in my presence by the Grantor Signature of witness Witness to complete in BLOCK letters printed) Witness name Occupation	t in Schedule A, or sions set out in the	
the Grantee (and, if so so creates the covenant(s) Annexure Schedule(s).	stated, in gross) the set out in Schedu	Precision Prevention 20 20 Signed in my presence by the Grantor Signature of witness Witness to complete in BLOCK letters printed) Witness name Occupation Address Signed in my presence by the Grantee	t in Schedule A, or sions set out in the	
the Grantee (and, if so so creates the covenant(s) Annexure Schedule(s).	stated, in gross) the set out in Schedu	Pre easement(s) or profit à prendre set outure A, with the rights and powers or provis 20 Signed in my presence by the Grantor Signature of witness Witness to complete in BLOCK letters printed) Witness name Occupation Address Signed in my presence by the Grantee	t in Schedule A, or sions set out in the (unless legibly	
the Grantee (and, if so so creates the covenant(s) Annexure Schedule(s).	stated, in gross) the set out in Schedu	Precision Prevention 20 20 Signed in my presence by the Grantor Signature of witness Witness to complete in BLOCK letters printed) Witness name Occupation Address Signed in my presence by the Grantee	t in Schedule A, or sions set out in the (unless legibly	
the Grantee (and, if so s creates the covenant(s) Annexure Schedule(s). Dated this Attestation See annexure schedule Signature [common seal] of Grantor See annexure schedule Signature [common seal] Signature [common seal]	stated, in gross) th set out in Schedu day of	Pre easement(s) or profit à prendre set outure A, with the rights and powers or provis 20 Signed in my presence by the Grantor Signature of witness Witness to complete in BLOCK letters printed) Witness name Occupation Address Signature of witness Witness name Occupation Address Signature of witness Witness to complete in BLOCK letters	t in Schedule A, or sions set out in the (unless legibly	
the Grantee (and, if so s creates the covenant(s) Annexure Schedule(s). Dated this Attestation See annexure schedule Signature [common seal] of Grantor See annexure schedule	stated, in gross) th set out in Schedu day of	De easement(s) or profit à prendre set outure A, with the rights and powers or provis 20 Signed in my presence by the Grantor Signature of witness Witness to complete in BLOCK letters printed) Witness name Occupation Address Signature of witness Witness name Occupation Address Signature of witness Witness to complete in BLOCK letters printed) Witness name Occupation Address Signature of witness Witness to complete in BLOCK letters printed) Witness to complete in BLOCK letters Printed) Witness to complete in BLOCK letters	t in Schedule A, or sions set out in the (unless legibly	
the Grantee (and, if so s creates the covenant(s) Annexure Schedule(s). Dated this Attestation See annexure schedule Signature [common seal] of Grantor See annexure schedule Signature [common seal] Signature [common seal]	stated, in gross) th set out in Schedu day of	Pre easement(s) or profit à prendre set outure A, with the rights and powers or provis 20 Signed in my presence by the Grantor Signature of witness Witness to complete in BLOCK letters printed) Witness name Occupation Address Signature of witness Witness name	t in Schedule A, or sions set out in the (unless legibly	

[Solicitor for] the Grantee

M.N. Kal LI

APPENDIX 2: TOMO A TĀWHAWA (TWIN PĀ) SITES RIGHT OF WAY EASEMENT

Annexure Schedule 1

Schedule A

Continue in additional Annexure Schedule if required

in and an and a second s	Purpose (nature and extent) of easement, <i>profit</i> , or covenant	Shown (plan reference)	Servient tenement (Identifier/CT)	Dominant ten (Identifier/CT gross)	ement <i>or</i> in	
$\sum_{i=1}^{n+1} \frac{1}{i} \sum_{i=1}^{n+1} \frac{1}{i$	Right of Way	[Marked with a red dashed line on deed plan OTS-091-34 sheet 2 (subject to survey].	[need to add in Parcel appellation and CT reference following the survey]	In gross	t _e y	
			The Grantor's Land			
			The Grantor's Land		<u></u>	

where the Easements rights and powers (including terms, covenants, and conditions)

Unless otherwise provided below, the rights and powers implied in specific classes of easement are those prescribed by the Land Transfer Regulations 2002.

The implied rights and powers are varied by the provisions set out in Annexure Schedule 2.

All signing parties and either their witnesses or solicitors must sign or initial in this box

M.N. 26 RA

APPENDIX 2: TOMO A TÂWHAWA (TWIN PĂ) SITES RIGHT OF WAY EASEMENT

Annexure Schedule 2

Background

A. The Grantor is the registered proprietor of that land contained in computer freehold] which is held for historic purposes under the Reserves Act 1977. reaister [

The parties acknowledge and agree the Grantee maintains public access, signage and Β. roading on the Servient Land associated with Te Tomo a Tawhana Historic Reserve.

The Grantor has agreed to grant to the Grantee a right of way over the Servient Land on the terms and conditions set out in this Easement. 1. Barren

D. The parties have entered into this Easement to record the arrangements between them.

Right of Way

1 2 2

n Na Alexandre Britan Angli

. .

The Grantor grants to the Grantee the right of way over that part of the Servient Land - - - - **1.** - - - described as [to be surveyed - [] metres wide over area marked [A] on []] ("the Easement Land").

Right of Way Easement Terms and Conditions

2. The Grantee shall have the full, free, uninterrupted and unrestricted right, liberty and privilege to pass and re-pass from time to time and at all times, on foot, or with or without Vehicles over and along the Easement Land subject to the following conditions:

(a) in exercising such rights of access the Grantee shall use reasonable endeavours to minimise and avoid any unnecessary damage to the Easement Land and shall take all reasonable and proper precautions to guard against danger on the Servient Land and, notwithstanding clause 3, shall immediately reinstate the Easement Land or any improvements thereon (including restoring the surface thereof and replanting vegetation) where any damage is caused in the process of exercising any rights under this Easement;

(b) the Grantee shall at its cost repair any roads, tracks, fences, gates, or other structures on the Servient Land which are damaged by the Grantee;

(e) the Grantee shall be entitled to install and replace any roading equipment or structures (including signage) necessary to exercise its rights under this Easement and shall repair and maintain such roading equipment and structures at its cost in all things, so as to keep them in good order, condition and repair and to prevent them from becoming a danger or nuisance; 1. 1. 1.

DEED TO AMEND TE AUPOURI DEED OF SETTLEMENT APPENDIX 2: TOMO A TĂWHAWA (TWIN PĂ) SITES RIGHT OF WAY EASEMENT (f) · the Grantee may take such measures as it reasonably thinks necessary for the safety of persons or property on or about the Easement Land including without limitation the right to erect fences, barriers and signs and notices warning of any danger and to erect, renew and maintain gates together with all necessary fittings and fixtures across any road or track on the Easement Land. The Grantee must obtain the Grantor's prior written consent before taking any such measures; and the Grantee will not light any fire on or adjacent to the Easement Land. (g) **Repair and Maintenance** The Grantee shall at its cost keep in good order, repair and condition the right of way 3. over the Easement Land **PROVIDED THAT** the Grantee shall not be liable to contribute towards the cost of repairing any damage to the Easement Land which was . the sole result of the Grantor's negligent use of the Easement Land. 4.4.4.4. When carrying out any repairs, maintenance or improvements to roading under clause 3, the Grantee shall not: (a) widen the road; or alter the location of the road; or (b) (d) change the nature of the surface of the road; or (e) and park or store equipment or material on the Servient Land, alle and known without the Grantor's prior written approval, such approval not to be unreasonably N 1997 withheld or delayed. 4.6.6.7 If the Grantor or the Grantee desire to upgrade the right of way for the convenience of **5**. its servants, agents and lawful visitors then it shall first obtain the approval in writing from the other party and then proceed to carry out such works and future maintenance of those works at its own cost. 7. : The Grantee shall not at any time, except with the prior written approval of the Grantor, and carry out any earthworks or cut down, pull out, dig up, use, burn, remove or otherwise dispose of any vegetation on the Servient Land nor shall the Grantee authorise such 1. 21 cutting down, pulling out, digging up, use, burning, removal or other disposal of any 1221 vegetation without the prior written approval of the Grantor. 1919 - 1 C 8. The Grantee shall comply at all times with all statutes and regulations and obtain all approvals, consents and authorisations as are necessary for the Grantee to conduct ÷ . the activities permitted by this Easement. . . . 1. 1. . . . $(1,2) \in \{1,2\}$ (1, 1)

APPENDIX 2: TOMO A TĀWHAWA (TWIN PĀ) SITES RIGHT OF WAY EASEMENT

Roading and Equipment Property of Grantee

The roading and any equipment or structure constructed or installed on the Easement Land shall remain the property of the Grantee and may at any time be removed by it PROVIDED THAT any damage caused by such removal shall immediately be remedied by the Grantee at its cost. If within six (6) months after the date when written notice of such damage is provided to the Grantee by the Grantor, it fails to remedy such damage, the Grantor may, after first having given the Grantee at least one (1) month's written notice of its intention to do so, remedy all or any of the damage and recover the cost for this from the Grantee.

Dispute Resolution

.9.

. . .

 $f_{1}^{-1} \in \mathcal{N}_{1}$

10. (a) In the event of any dispute arising between the parties in respect of or in connection with this Easement, the parties shall, without prejudice to any other and the land and right or entitlement they may have under this Easement or otherwise, explore and such that the dispute can be resolved by use of the alternative dispute resolution technique of mediation. The rules governing such techniques shall be agreed between the parties or as recommended by the New Zealand Law Society or as set of the New Zealand Chapter of LEADR (Lawyers Engaged in Alternative Dispute Resolution).

In the event the dispute is not resolved within twenty-eight days of written notice by one party to the other of the dispute (or such further period agreed in writing between the parties), either party may refer the dispute to arbitration under the provisions of the Arbitration Act 1996 or any successor legislation. The arbitrator shall be agreed between the parties within 10 days of written notice of the referral by the referring party to the other or failing agreement appointed by the President of the New Zealand Law Society. In either case, the arbitrator shall not be a person who has participated in any informal dispute resolution procedure in respect of the dispute.

Notices

11.

(

(b) and the second second

a sa sa

ALC: A REP

All notices and communications under this Easement shall be deemed to have been received when delivered personally, sent by prepaid post or by facsimile to such address as either party shall notify to the other from time to time.

No Power to Terminate

12. There is no implied power in this Easement for the Grantor to terminate the easement rights due to the Grantee breaching any term of this Easement for any other reason, it being the intention of the parties that the easement rights will continue forever unless surrendered.

Access

13.

The Grantee acknowledges that despite the terms of this Easement for so long as the Servient Land remains subject to the Reserves Act 1977, the Grantor and members of the public have (in accordance with the Reserves Act 1977) full and unencumbered access to pass and re-pass at all times on foot across and along the Easement Land.

Kh ¹ *1 1* ²⁹

e i san e se	· · ·	DEED TO AMEND TE AUPOURI DEED OF SETTLEMENT	
$V = \frac{1}{2} \left(\frac{1}{2} \right)^2$		APPENDIX 2: TOMO A TĀWHAWA (TWIN PÅ) SITES RIGHT OF WAY EASEMENT	
	Defini	itions and Interpretation	, i a standard a
• • •	14. 1	Definitions: In this Easement unless the context otherwise requires:	a da antes A da antes
		"Easement" means this easement;	an an an Art
ng terragi ti ∙aga an		"Easement Land " means that part of the Servient Land over which the right of way under this Easement is granted marked [A] on SO Plan [];	
n an		"Grantee " means Her Majesty the Queen in right of New Zealand acting by and through the Minister of Conservation and includes the servants, tenants, agents, workmen, licensees and invitees of the Grantee and members of the public;	
late (a traca) A test production	an digina. Ngan	"Grantor" means the trustees from time to time of Te Runanga Nui o Te Aupouri and includes any licensee, lessee, its employees, contractors, invitees, successors or assigns; and	م المعروف المعالم معالي المريخ المعالم راهم ما معالم الم
("Servient Land" means all the land in [computer freehold register []].	4 Å
	14. j. 1.	" Roading " means all pavings, paths and established routes on the Servient Land and includes all materials which form part of such routes.	1 1 1
8 - 1, 1, 1, 1, 1, 1, 1, 1, 1, 1, 1, 1, 1,		"Vehicles" means construction and maintenance vehicles, four wheel drive vehicles, quad bikes or other similar motorbikes required by the Grantee to carry plant, materials and equipment onto the Easement Land for the purposes of exercising its rights under this Easement.	
	14.2	Interpretation: In the interpretation of this Easement, unless the context otherwise requires:	
Paris and a star Alfanta an Alfana	te pë	(a) the headings and subheadings appear as a matter of convenience and shall not affect the interpretation of this Easement;	an an an ta
		(b) references to any statute, regulation or other statutory instrument or bylaw are references to the statute, regulation, instrument or bylaw as from time to time amended and includes substitution provisions that substantially correspond to those referred to; and	÷ . *
		(c) the singular includes the plural and vice versa and words incorporating any gender shall include every gender.	
			· . · · .

year v j^o ff hu

and a second and a second and a second and a second and a second and a second and a second and a second and a second sec

-				
APPENDIX 2:	TOMO A TÂWHAWA	(TWIN PĀ)	SITES RIGHT O	F WAY EASEMENT

	Annexure Schedule 2	و معرف المراز و فالو و معرود م
	Schedule 2	an a
		$\sum_{i=1}^{n} e_{i} \sum_{j=1}^{n} e_{j} \sum_{i=1}^{n} e_{i} \sum_{j=1}^{n} e_{i} \sum_{j=1}^{n$
SIGNED as a Deed on [date]		an a
SIGNED by [insert trustee names of] Te Runanga Nui o Te Aupouri as Grantor in the presence of:	<pre>}</pre>	i posta de la companya de la company Nota de la companya d
	Signature	in an an Star Star (Star) Star (Star) Star (Star)
Witness signature	- All the second second	an a
Full name	- - Alton and a torus - Alton and a torus	
Address Occupation		an an San an an San Angelan an Ang Angelan an Angelan an A Angelan an Angelan an A
		n y staget de son d En son de son
SIGNED by	· · · · · · · · · · · · · · · · · · ·	
Her Majesty the Queen in right of New Zealand acting by and through the Minister of Conservation as Grantee in the presence of:))) Signature	andra an Andra andra and Andra andra andr
	Signature	

Full name

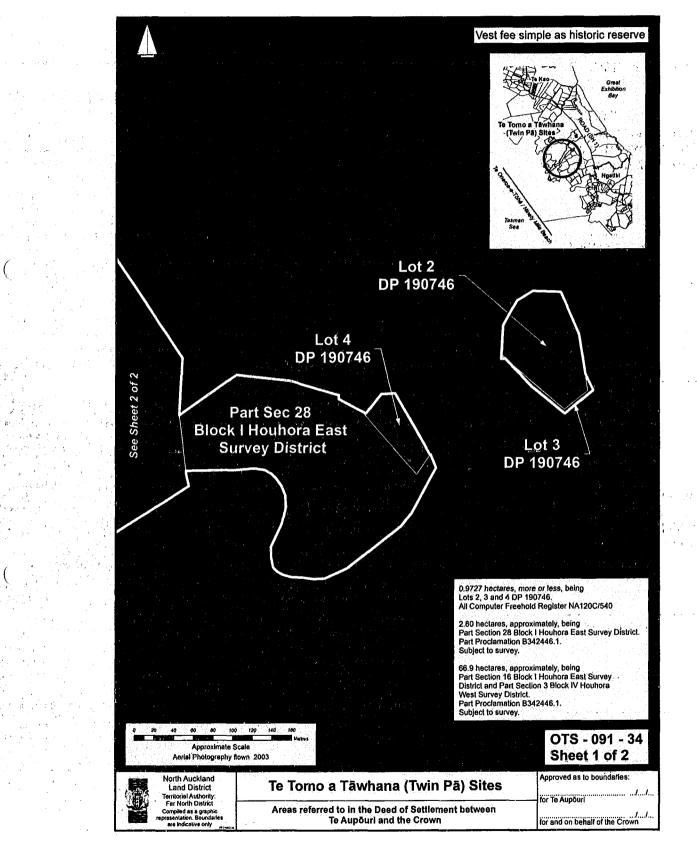
(

Address

Occupation

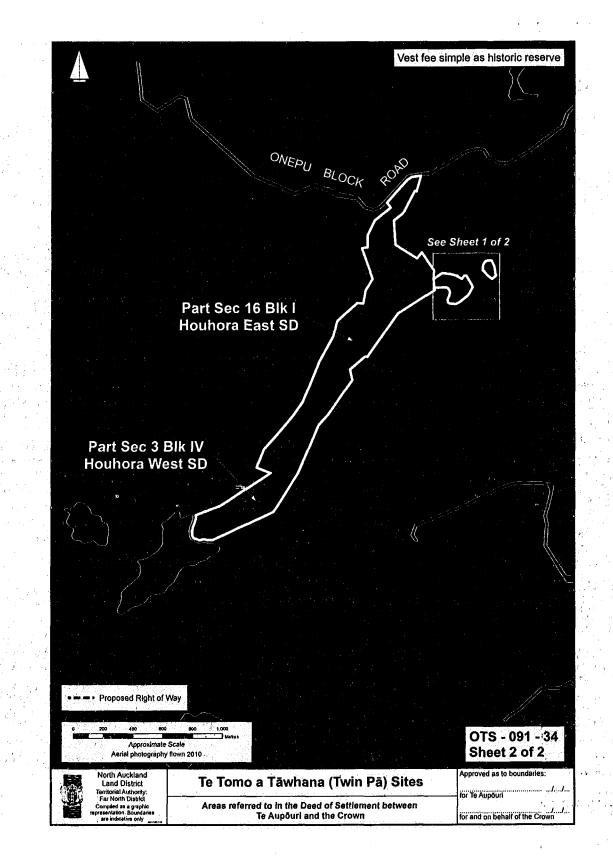
31 Kal M.N.



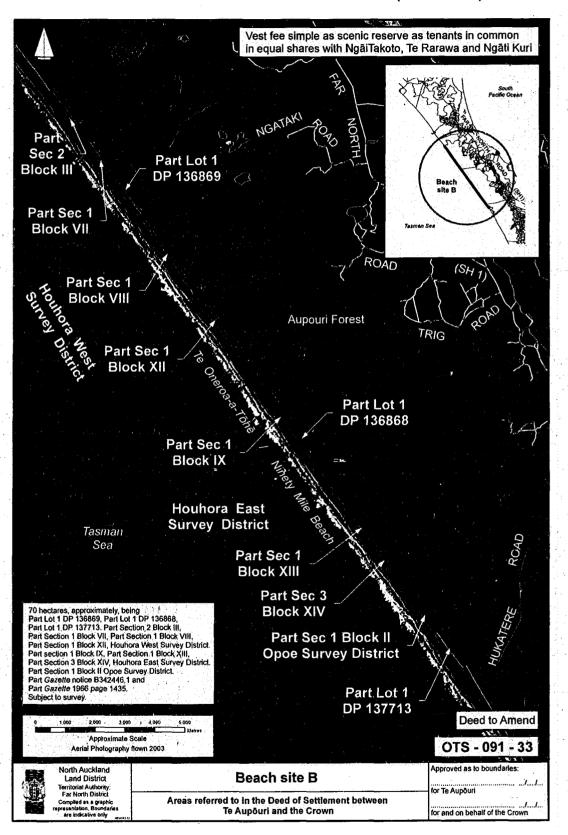


4/1

APPENDIX 3: DEED PLANS FOR TE TOMO A TĂWHANA (TWIN PĀ) SITES (OTS-091-34)



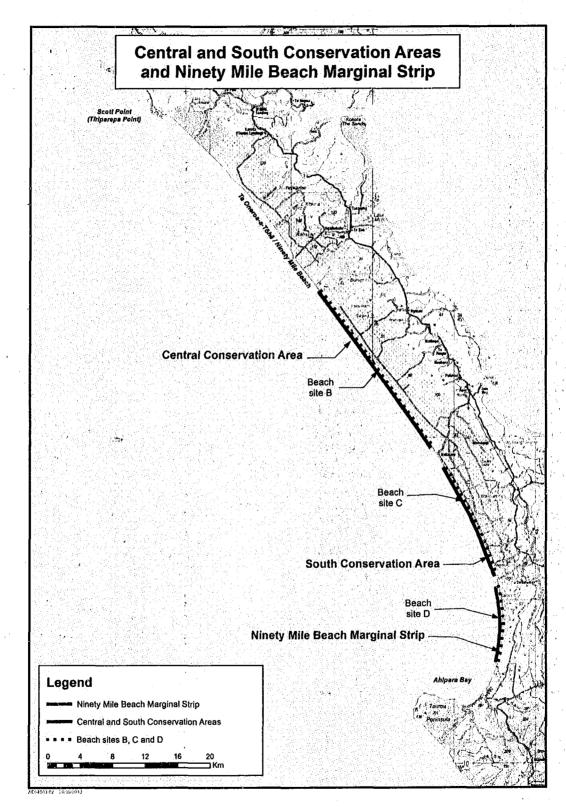
M.N.33 Rail



APPENDIX 4: DEED PLAN FOR BEACH SITE B (OTS-091-33)

M.N. P) K2 (1 (2)

APPENDIX 5: DEED PLAN FOR CENTRAL AND SOUTH CONSERVATION AREAS AND NINETY MILE BEACH MARGINAL STRIP



es (M.N.C

APPENDIX 6: RFR LAND

Shared RFR Land

 $(\underline{h}, \underline{h})_{i} = (-h, h)_{i} = (-h, h)_{i} = (-h, h)_{i}$

Г

•••

l'art-pro • • ••• (

staj (berez)	LAND HOLDING A	GENCY: Land Information New Zealand	lew Zealand		
	Address and Property ID	Legal Description	Other Relevant Iwi		
n an an An an Anna Anna Anna Anna Anna Anna	Norton Road, Motutangi ID 10008	8.75 hectares, approximately, being Sections 1 and 2 SO 67296 and Parts Wharemaru Block. Subject to survey.	Ngāti Kahu NgāiTakoto		
	Cox Road, Motutangi ID 10009	1:59 hectares, approximately, being Parts Wharemaru Block, adjoining Section 51 and Part Section 76 Block V Opoe Survey District. Subject to survey.	Ngāti Kahu NgāiTakoto		
	Far North Road, Motutangi ID 10012	0:0963 hectares, approximately, being Closed Road (SO 28253), adjoining Section 19 Block V Opoe Survey District and Lot 2 DP 201131. Subject to survey.	Ngãti Kahu NgãiTakoto		
	Far North Road, Motutangi ID 10013	0.0001 hectares, more or less, being Closed Road (SO 28253), between Lot 1 DP 346860 and Part Section 38 Block IV Opoe Survey District.	Ngāti Kahu NgāiTakoto		
	West off Kumi Road, Awanui ID 10030	1.30 hectares, approximately, being Part Awanui Riverbed adjoining Maimaru A3B, A3C1 and A3C2 and Part Lot 17 DP 1126. Subject to survey.	Ngãti Kahu NgãiTakoto		
	Paparore Road, Opoe ID 10011	0.93 hectares, approximately, being Part Rotoroa KGR Extension adjoining Sections 35 and 85 Block VII Opoe Survey District. Subject to survey.	Ngãti Kahu Ngãi∓akoto		

	· · ·		
an an an	LAND HOLDING	AGENCY: Department of Conservation	
	Address or other Description	Legal Description	Other Relevant lwi
	Muiata Pa Historic Reserve	2.0187 hectares, more or less, being Lot 1 DP 75668 and Section 84 Block XV Houhora East Survey District. All <i>Gazette</i> 1979 p 263.	Ngāti Kahu NgāiTakoto
	Motutangi Scenic Reserve	0.2265 hectares, more or less, being Section 23 Block III Opoe Survey District. All <i>Gazette</i> 1980 p 317.	Ngāti Kahu NgāiTakoto
	East Beach Conservation Area	723.6833 hectares, approximately, being Sections 5, 6, 7, 8, 9, 10, 11, 12, 13, 15, 16, 17 and 18 and Part Section 19 Block I Rangaunu Survey District. Subject to survey.	Ngāti Kahu NgāiTakoto
4		56.5 hectares, approximately, being Parts Muriwhenua South adjoining Section 56 Block IV Opoe Survey District. Subject to survey.	1 A. 1975.
e di entre in e 10 de la compositione		468.4 hectares, approximately, being Crown land adjoining Section 56 Block IV Opoe Survey District. Subject to survey.	

en la

1997 - A. A. A.

.

......

APPENDIX 6: RFR LAND

÷

	LAND HOLDING AGENCY: Department of Conservation		
	Address or other Description	Legal Description	Other Relevant Iwi
		40.4 hectares, approximately, being Crown Land north of Stephensons Grant. Subject to survey.	
and the second s		404.6 hectares, approximately, being Part Stephensons Grant. Subject to survey.	
		516.2 hectares, approximately, being Parts Wharemaru Block, adjoining Stephensons Grant. Subject to survey.	ed grand and a
e e se a la presente de la presente La presente de la pres		52.1361 hectares, more or less, being Section 9 Block III Opoe Survey District.	
· · · · ·	Okohine Conservation Area	23.5 hectares, approximately, being Part Section 125 Block V Opoe Survey District. Subject to survey.	Ngāti Kahu NgāiTakoto
	Waikaramu Lake Conservation Area	247.7 hectares, approximately, being Crown Land Reserved from Sale and Waikaramu Lakebed. Subject to survey.	Ngāti Kahu NgāiTakoto

	LAND HOLDING A	GENCY: Housing New Zealand Corporation	
• • • •	Address and Property ID	Legal Description	Other Relevant lwi
en de la composition en 1920 - Martino Santo en 1920 - En 1920 - Santo en 1920 - En 1920 - Santo	7001336 Awanui	0.0720 hectares, more or less, being Lot 4 DP 91629. All Computer Freehold Register NA48A/596.	Ngāti Kahu NgāiTakoto

· · · ·	LAND HOLDING A	GENCY: Housing New Zealand Corporation	
	Property ID and Address	Legal Description	Other Relevant Iwi
	1439270 Kaitaia	0.0561 hectares, more or less, being Lot 1 DP 197505. All Computer Freehold Register NA126D/154.	Ngāti Kahu NgāiTakoto Te Rarawa
	3816560 Kaitaia	0.0300 hectares, more or less, being Lot 2 DP 197505 and Lot 4 DP 197505 (half share). All Computer Freehold Register NA126D/155.	Ngāti Kahu NgāiTakoto Te Rarawa
	3816580 Kaitaia	0.0397 hectares, more or less, being Lot 3 DP 197505 and 4 DP 197505 (half share). All Computer Freehold Register NA126D/156.	Ngāti Kahu NgāiTakoto Te Rarawa
	3932970 Kaitaia	0.0895 hectares, more or less, being Lot 2 DP 33834. All Computer Freehold Register NA100C/798.	Ngāti Kahu NgāiTakoto Te Rarawa
	2178970 Kaitaia	0.0273 hectares, more or less, being Lot 2 DP 203565 and Lot 3 DP 203565 (half share). All Computer Freehold Register NA132A/763.	Ngāti Kahu NgāiTakoto Te Rarawa

137 M. 1/ N

APPENDIX 6: RFR LAND

	Property ID and Address	Legal Description	Other Relevant Iwi
	2178960 Kaitaia	0.0308 hectares, more or less, being Lot 1 DP 203565 and 3 DP 203565 (half share). All Computer Freehold Register NA132A/762.	Ngāti Kahu [,] NgāiTakoto Te Rarawa
	4002842 Kaitaia	0.1287 hectares, more or less, being Lot 1 DP 39759. All Computer Freehold Register NA1046/49.	Ngāti Kahu NgāiTakoto Te Rarawa
	1396630 Kaitaia	0.0696 hectares, more or less, being Lot 20 DP 69291. All Computer Freehold Register NA54A/1160.	Ngāti Kahu NgāiTakoto Te Rarawa
	1396640 Kaitaia	0.0666 hectares, more or less, being Lot 21 DP 69291. All Computer Freehold Register NA99C/15.	Ngāti Kahu NgāiTakoto Te Rarawa
	1396650 Kaitaia	0.0676 hectares, more or less, being Lot 22 DP 69291. All Computer Freehold Register NA99C/16.	Ngāti Kahu NgāiTakoto Te Rarawa
	1374540 Kaitaia	0.1065 hectares, more or less, being Lot 28 DP 69291. All Computer Freehold Register NA55A/699.	Ngāti Kahu NgāiTakoto Te Rarawa
	1396620 Kaitaia	0.0889 hectares, more or less, being Lot 15 DP 69291. All Computer Freehold Register NA99C/14.	Ngāti Kahu NgāiTakoto Te Rarawa
and An an an agus agus a An Al Maria an An Al	1199500 Kaitaia	0.0683 hectares, more or less, being Lot 11 DP 69291. All Computer Freehold Register NA100C/795.	Ngāti Kahu NgāiTakoto Te Rarawa
n an	7005268 Kaitaia	0.0840 hectares, more or less, being Lot 3 DP 66607. All Computer Freehold Register NA22B/1078.	Ngāti Kahu NgāiTakoto Te Rarawa
	1415190 Kaitaia	0.0657 hectares, more or less, being Lot 9 DP 72868. All Computer Freehold Register NA46A/922.	Ngāti Kahu NgāiTakoto Te Rarawa
i Agelondo Alexando Alexando Alexando Ale Alexando Alexando Alex	1396880 Kaitaia	0.0657 hectares, more or less, being Lot 21 DP 72868. All Computer Freehold Register NA102D/445.	Ngāti Kahu NgāiTakoto Te Rarawa
	7006525 Kaitaia	0.0786 hectares, more or less, being Lot 2 DP 88721. All Computer Freehold Register NA43C/244.	Ngāti Kahu NgāiTakoto Te Rarawa
na an Na amin'ny faritr'ora Na £rana amin'ny faritr'ora	7004501 Kaitaia	0.0948 hectares, more or less, being Lot 27 DP 76196. All Computer Freehold Register NA86D/810.	Ngāti Kahu NgāiTakoto Te Rarawa

11 387 (b) U.11

. .; , • 4.4

1 с.².

Property ID and Address	Legal Description	Other Relevant Iwi
4000127 Kaitaia	0.0809 hectares, more or less, being Lot 1 DP 88114. All Computer Freehold Register NA45C/933.	Ngāti Kahu NgāiTakoto Te Rarawa
7005168 Kaitaia	0.0675 hectares, more or less, being Lot 15 DP 56312. All Computer Freehold Register NA8C/187.	Ngāti Kahu NgāiTakoto Te Rarawa
1427300 Kaitaia	0.0669 hectares, more or less, being Lot 14 DP 80264. All Computer Freehold Register NA36D/1174.	Ngāti Kahu NgāiTakoto Te Rarawa
1407570 Kaitaia	0.0675 hectares, more or less, being Lot 20 DP 56312. All Computer Freehold Register NA47A/43.	Ngāti Kahu NgāiTakoto Te Rarawa
1426120 Kaitaia	0.0706 hectares, more or less, being Lot 18 DP 80264. All Computer Freehold Register NA36D/1178.	Ngāti Kahu NgāiTakoto Te Rarawa
7004499 Kaitaia	0.0921 hectares, more or less, being Lot 5 DP 49999. All Computer Freehold Register NA49A/1186.	Ngāti Kahu NgāiTakoto Te Rarawa
7004441 Kaitaia	0.0655 hectares, more or less, being Lot 60 DP 83778. All Computer Freehold Register NA40A/879.	Ngāti Kahu NgāiTakoto Te Rarawa
7003916 Kaitaia	0.0684 hectares, more or less, being Lot 58 DP 83778. All Computer Freehold Register NA77D/209.	Ngāti Kahu NgāiTakoto Te Rarawa
2289000 Kaitaia	0.0652 hectares, more or less, being Lot 74 DP 119296. All Computer Freehold Register NA68C/336.	Ngāti Kahu NgāiTakoto Te Rarawa
1415620 Kaitaia	0.0890 hectares, more or less, being Lot 43 DP 83778 and Lot 69 DP 83779. All Computer Freehold Register NA40A/862.	Ngāti Kahu NgāiTakoto Te Rarawa
1427430 Kaitaia	0.0798 hectares, more or less, being Lot 44 DP 83778 and Lot 69 DP 83779. All Computer Freehold Register NA40A/863.	Ngāti Kahu NgāiTakoto Te Rarawa
1415610 Kaitaia	0.0794 hectares, more or less, being Lot 42 DP 83778 and Lot 69 DP 837779. All Computer Freehold Register NA40A/861.	Ngāti Kahu NgāiTakoto Te Rarawa
1069020 Kaitaia	0.0835 hectares, more or less, being Lot 1 DP 176707. All Computer Freehold Register NA105B/245.	Ngāti Kahu NgāiTakoto Te Rarawa

APPENDIX 6: RFR LAND

M.11. J. RA 39 MB.

APPENDIX 6: RFR LAND

LAN	HOLDING A	GENCY: Housing New Zealand Corporation	an - Constant Alberta Maria Maria Avan and Alberta - Alberta II.
Prope Addre	erty ID and ess	Legal Description	Other Relevant Iwi
70009 Kaitai	,	0.1255 hectares, more or less, being Lot 10 and Part Lot 9 DP 43413. All Computer Freehold Register NA3D/392.	Ngāti Kahu NgāiTakoto Te Rarawa
21813 Kaitai		0.0650 hectares, more or less, being Lot 80 DP 119296. All Computer Freehold Register NA68C/342.	Ngāti Kahu NgāiTakoto Te Rarawa
38013 Kaitai		0.0666 hectares, more or less, being Lot 62 DP 83778. All Computer Freehold Register NA40A/881.	Ngāti Kahu NgāiTakoto Te Rarawa
21813 Kaitai		0.0650 hectares, more or less, being Lot 81 DP 119296. All Computer Freehold Register NA68C/343.	Ngāti Kahu NgāiTakoto Te Rarawa
40026 Kaitaia		0.1199 hectares, more or less, being Lot 157 DP 12724. All Computer Freehold Register NA105D/197.	Ngāti Kahu NgāiTakoto Te Rarawa
14151 Kaitaia	· · · · · · · · · · · · · · · · · · ·	0.0665 hectares, more or less, being Lot 45 DP 83778. All Computer Freehold Register NA40A/864.	Ngāti Kahu NgāiTakoto Te Rarawa
22890 Kaitaia		0.0656 hectares, more or less, being Lot 82 DP 119296. All Computer Freehold Register NA68C/344.	Ngāti Kahu NgāiTakoto Te Rarawa
70051 Kaitaia		0.0906 hectares, more or less, being Lot 86 DP 119296. All Computer Freehold Register NA68C/348.	Ngāti Kahu NgāiTakoto Te Rarawa
70039 Kaitaia	· · · · · · · · · · · · · · · · · · ·	0.0802 hectares, more or less, being Part Lot 6 DP 40908. All Computer Freehold Register NA61D/600.	Ngāti Kahu NgāiTakoto Te Rarawa
70050 Kaitaia	1	0.0772 hectares, more or less, being Lot 83 DP 119296. All Computer Freehold Register NA68C/345.	Ngāti Kahu NgāiTakoto Te Rarawa
70051 Kaitaia	1.1	0.0718 hectares, more or less, being Lot 66 DP 83778. All Computer Freehold Register NA40A/885.	Ngāti Kahu NgāiTakoto Te Rarawa
10676 Kaitaia		0.0812 hectares, more or less, being Lot 7 DP 40908. All Computer Freehold Register NA105B/247.	Ngāti Kahu NgãiTakoto Te Rarawa
14382 Kaitaia		0.0657 hectares, more or less, being Lot 33 DP 72798. All Computer Freehold Register NA28D/114.	Ngāti Kahu NgāiTakoto Te Rarawa

(Min ، 40 ⁄ h

APPENDIX	6:	RFR LAND	

LAND HOLDING AGENCY: Housing New Zealand Corporation		
Property ID and Address	Legal Description	Other Relevant lwi
7005355 Kaitaia	0.1262 hectares, more or less, being Lot 93 DP 119296. All Computer Freehold Register NA68C/355.	Ngāti Kahu NgāiTakoto Te Rarawa
7004400 Kaitaia	0.0658 hectares, more or less, being Lot 16 DP 63427. All Computer Freehold Register NA24C/1019.	Ngāti Kahu NgāiTakoto Te Rarawa
7003594 Kaitaia	0.0656 hectares, more or less, being Lot 1 DP 89954. All Computer Freehold Register NA47B/131.	Ngāti Kahu NgāiTakoto Te Rarawa
7000699 Kaitaia	0.0908 hectares, more or less, being Lot 9 DP 63427. All Computer Freehold Register NA24C/1012.	Ngāti Kahu NgāiTakoto Te Rarawa
1427790 Kaitaia	0.0709 hectares, more or less, being Lot 2 DP 70338. All Computer Freehold Register NA50B/584.	Ngāti Kahu NgāiTakoto Te Rarawa
1173990 Kaitaia	0.0760 hectares, more or less, being Lot 98 DP 119296. All Computer Freehold Register NA68C/360.	Ngāti Kahu NgāiTakoto Te Rarawa
1415030 Kaitaia	0.1095 hectares, more or less, being Lot 8 DP 72798 All Computer Freehold Register NA46C/138.	Ngāti Kahu NgāiTakoto Te Rarawa
7004144 Kaitaia	0.0813 hectares, more or less, being Lot 103 DP 119296. All Computer Freehold Register NA68C/365.	Ngāti Kahu NgāiTakoto Te Rarawa
1173970 Kaitaia	0.0836 hectares, more or less, being Lots 107 and 110 DP 119296. All Computer Freehold Register NA68C/369.	Ngāti Kahu NgāiTakoto Te Rarawa
7003735 Kaitaia	0.0653 hectares, more or less, being Lot 10 DP 14626. All Computer Freehold Register NA250/57.	Ngāti Kahu NgāiTakoto Te Rarawa
7000760 Kaitaia	0.0974 hectares, more or less, being Lot 15 DP 58828. All Computer Freehold Register NA13B/787.	Ngāti Kahu NgāiTakoto Te Rarawa
1173980 Kaitaia	0.0803 hectares, more or less, being Lot 99 DP 119296. All Computer Freehold Register NA68C/361.	Ngāti Kahu NgāiTakoto Te Rarawa
7004145 Kaitaia	0.0711 hectares, more or less, being Lot 102 DP 119296. All Computer Freehold Register NA68C/364.	Ngāti Kahu NgāiTakoto Te Rarawa

En 41/(

.

,

. •

i

.

1

.

.....

APPENDIX 6: RFR LAND

	Dronowity ID and	al Description Other Relevant I	
	Property ID and Address	Legal Description	
	7000965 Kaitaia	0.0780 hectares, more or less, being Lot 10 DP 72798. All Computer Freehold Register NA28D/91.	Ngāti Kahu NgāiTakoto Te Rarawa
1. 1. 1. 1 1. 1. 1. 1 1. 1. 1. 1 1. 1. 1. 1	3794460 Kaitaia	0.0658 hectares, more or less, being Lot 23 DP 63427. All Computer Freehold Register NA24C/1025.	Ngāti Kahu NgāiTakoto Te Rarawa
	1412680 Kaitaia	0.0679 hectares, more or less, being Lot 9 D P 78739. All Computer Freehold Register NA50B/579.	Ngāti Kahu NgāiTakoto Te Rarawa
	1360420 Kaitaia	0.1260 hectares, more or less, being Lot 1 DP 53857. All Computer Freehold Register NA50B/1159.	Ngāti Kahu NgāiTakoto Te Rarawa
	1412690 Kaitaia	0.0716 hectares, more or less, being Lot 10 DP 78739. All Computer Freehold Register NA50B/580.	Ngāti Kahu NgāiTakoto Te Rarawa
e A A an	7000910 Kaitaia	0.0711 hectares, more or less, being Lot 11 DP 78739. All Computer Freehold Register NA61A/7.	Ngāti Kahu NgāiTakoto Te Rarawa
	1069400 Kaitaia	0.0911 hectares, more or less, being Lot 2 DP 53857. All Computer Freehold Register NA50B/1160.	Ngāti Kahu NgāiTakoto Te Rarawa
	7004442 Kaitaia	0.0525 hectares, more or less, being Lot 3 DP 109118. All Computer Freehold Register NA61C/25.	Ngāti Kahu NgāiTakoto Te Rarawa
	1069410 Kaitaia	0.0688 hectares, more or less, being Lot 3 DP 53857. All Computer Freehold Register NA50B/1161.	Ngāti Kahu NgāiTakoto Te Rarawa
1. 1. 1. 1. 1. 1. 1. 1. 1. 1. 1. 1. 1. 1	1360430 Kaitaia	0.1012 hectares, more or less, being Lot 4 DP 53857. All Computer Freehold Register NA50B/1162.	Ngāti Kahu NgāiTakoto Te Rarawa
· · · · · · · · · · · · · · · · · · ·	1373960 Kaitaia	0.1019 hectares, more or less, being Lot 5 DP 53857. All Computer Freehold Register NA50B/1163.	Ngāti Kahu NgāiTakoto Te Rarawa
	1439240 Kaitaia	0.0842 hectares, more or less, being Lot 4 DP 78739. All Computer Freehold Register NA64A/12.	Ngāti Kahu NgāiTakoto Te Rarawa
* . * * · · ·	1360600 Kaitaia	0.0658 hectares, more or less, being Lot 1 DP 54761. All Computer Freehold Register NA100C/425.	Ngāti Kahu NgāiTakoto Te Rarawa

ра (1 М.М. Д⁴² (1

,

an and a

v ,= 1, 11 ٩. ٢

 $\gamma_{1,1}$ ÷

. • .

.

APPENDIX 6: RFR LAND

a ing si Sassia

•	Property ID and Address	Legal Description	Other Relevant Iwi
1997 - 1997 - 1997 1997 - 1997 - 1997 1997 - 1997 - 1997 - 1997 - 1997 1997 - 1997 - 1997 - 1997 - 1997 - 1997	1360620 Kaitaia	0.0665 hectares, more or less, being Lot 10 DP 54761. All Computer Freehold Register NA102D/440.	Ngāti Kahu NgāiTakoto Te Rarawa
	1360610 Kaitaia	0.0658 hectares, more or less, being Lot 2 DP 54761. All Computer Freehold Register NA102D/433.	Ngāti Kahu NgāiTakoto Te Rarawa
	1374490 Kaitaia	0.0291 hectares, more or less, being Lot 2 DP 204212 and Lot 3 DP 204212 (half share). All Computer Freehold Register NA131A/874.	Ngāti Kahu NgāiTakoto Te Rarawa
	1373730 Kaitaia	0.0726 hectares, more or less, being Lot 9 DP 54761. All Computer Freehold Register NA102D/439.	Ngāti Kahu NgāiTakoto Te Rarawa
	1370230 Kaitaia	0.0660 hectares, more or less, being Lot 3 DP 54761. All Computer Freehold Register NA102D/434.	Ngāti Kahu NgāiTakoto Te Rarawa
	1374480 Kaitaia	0.0415 hectares, more or less, being Lot 1 DP 204212 and Lot 3 DP 204212 (half share). All Computer Freehold Register NA131A/873.	Ngāti Kahu NgāiTakoto Te Rarawa
	1415010 Kaitaia	0.0331 hectares, more or less, being Lot 1 DP 201807 and Lot 3 DP 201807 (half share). All Computer Freehold Register NA130B/565.	Ngāti Kahu NgāiTakoto Te Rarawa
n 1995 - Angels 1995 - Angels Status	2291300 Kaitaia	0.1098 hectares, more or less, being Lot 14 DP 71496. All Computer Freehold Register NA52D/1168.	Ngāti Kahu NgāiTakoto Te Rarawa
an an an Arian An Arian An Arian An Arian An Arian An Arian	1370240 Kaitaia	0.0728 hectares, more or less, being Lot 4 DP 54761. All Computer Freehold Register NA102D/435.	Ngāti Kahu NgāiTakoto Te Rarawa
	1373810 Kaitaia	0.1080 hectares, more or less, being Lot 8 DP 54761. All Computer Freehold Register NA4102D/438.	Ngāti Kahu NgāiTakoto Te Rarawa
	1373720 Kaitaia	0.0883 hectares, more or less, being Lot 7 DP 54761. All Computer Freehold Register NA102D/437.	Ngāti Kahu NgāiTakoto Te Rarawa
	1373710 Kaitaia	0.0701 hectares, more or less, being Lot 5 DP 54761. All Computer Freehold Register NA102D/436.	Ngāti Kahu NgāiTakoto Te Rarawa
	1415000 Kaitaia	0.0499 hectares, more or less, being Lot 2 DP 201807 and 3 DP 201807 (half share). All Computer Freehold Register NA130B/566.	Ngāti Kahu NgāiTakoto Te Rarawa

KN ... U

.

٠,

A. 1997

í.,

5.00

1

÷.,

, t

. Sec. 11

 $\{ i_{i}, j_{i} \}$.

τ.

۰., ۱

APPENDIX 6: RFR LAND

	Property ID and Address	Legal Description	Other Relevant Iwi
	1439230 Kaitaia	0.0684 hectares, more or less, being Lot 7 DP 71496. All Computer Freehold Register NA27D/255.	Ngāti Kahu NgāiTakoto Te Rarawa
1. 11. 1 1. 1 1. 1 1. 1 1. 1 1. 1 1. 1	1393250 Kaitaia	0.0925 hectares, more or less, being Lot 11 DP 71496. All Computer Freehold Register NA35A/1209.	Ngāti Kahu NgāiTakoto Te Rarawa
· · · ·	2195920 Kaitaia	0.0689 hectares, more or less, being Lot 9 DP 71496. All Computer Freehold Register NA42B/630.	Ngāti Kahu NgāiTakoto Te Rarawa
	7003605 Kaitaia	0.0992 hectares, more or less, being Lot 14 DP 70333. All Computer Freehold Register NA27A/332.	Ngāti Kahu NgāiTakoto Te Rarawa
	1397310 Kaitaia	0.0657 hectares, more or less, being Lot 26 DP 70333. All Computer Freehold Register NA27A/343.	Ngāti Kahu NgāiTakoto Te Rarawa
· · ·	7000757 Kaitaia	0.0898 hectares, more or less, being Lot 1 DP 44687. All Computer Freehold Register NA1956/31.	Ngāti Kahu NgāiTakoto Te Rarawa
1	1397320 Kaitaia	0.0882 hectares, more or less, being Lot 28 DP 70333. All Computer Freehold Register NA27A/345.	Ngāti Kahu NgāiTakoto Te Rarawa
• •••	1397330 Kaitaia	0.0867 hectares, more or less, being Lot 29 DP 70333. All Computer Freehold Register NA27A/346.	Ngāti Kahu NgāiTakoto Te Rarawa
4 1 1 1	7000912 Kaitaia	0.0755 hectares, more or less, being Lot 30 DP 70333. All Computer Freehold Register NA27A/347.	Ngāti Kahu NgāiTakoto Te Rarawa
t na fat Nietzy	7003764 Kaitaia	0.0658 hectares, more or less, being Lot 1 DP 63426. All Computer Freehold Register NA19C/305.	Ngāti Kahu NgāiTakoto Te Rarawa
1. 15 1. 15	2189750 Kaitaia	0.0680 hectares, more or less, being Lot 4 DP 196106. All Computer Freehold Register NA124C/191.	Ngāti Kahu NgāiTakoto Te Rarawa
. : : :	2189720 Kaitaia	0.0527 hectares, more or less, being Lot 1 DP 196106. All Computer Freehold Register NA124C/188.	Ngāti Kahu NgāiTakoto Te Rarawa
	3943920 Kaitaia	0.0426 hectares, more or less, being Lot 5 DP 201965 and Lot 6 DP 201965 (one fifth share). All Computer Freehold Register NA130C/5.	Ngāti Kahu NgāiTakoto Te Rarawa

RA (

1

APPENDIX 6: RFR LAND

Property ID and Address	Legal Description	Other Relevant Iwi
3943900 Kaitaia	0.0219 hectares, more or less, being Lot 4 DP 201965 and Lot 6 DP 201965 (one fifth share). All Computer Freehold Register NA130C/4.	Ngāti Kahu NgāiTakoto Te Rarawa
2189740 Kaitaia	0.0483 hectares, more or less, being Lot 3 DP 196106. All Computer Freehold Register NA124C/190.	Ngāti Kahu NgāiTakoto Te Rarawa
3943890 Kaitaia	0.0234 hectares, more or less, being Lot 3 DP 201965 and Lot 6 DP 201965 (one fifth share). All Computer Freehold Register NA130C/3.	Ngāti Kahu NgāiTakoto Te Rarawa
3943870 Kaitala	0.0271 hectares, more or less, being Lot 2 DP 201965 and Lot 6 DP 201965 (one fifth share). All Computer Freehold Register NA130C/2.	Ngāti Kahu NgāiTakoto Te Rarawa
2189730 Kaitaia	0.0847 hectares, more or less, being Lot 2 DP 196106. All Computer Freehold Register NA124C/189.	Ngāti Kahu NgāiTakoto Te Rarawa
3943840 Kaitaia	0.0279 hectares, more or less, being Lot 1 DP 201965 and 6 DP 201965 (one fifth share). All Computer Freehold Register NA130C/1.	Ngāti Kahu NgãiTakoto Te Rarawa
7003922 Kaitaia	0.0857 hectares, more or less, being Lot 22 DP 44802. All Computer Freehold Register NA1674/10.	Ngāti Kahu NgāiTakoto Te Rarawa
1195240 Kaitaia	0.1128 hectares, more or less, being Lot 323 DP 14289. All Computer Freehold Register NA52B/801.	Ngāti Kahu NgāiTakoto Te Rarawa
7005855 Kaitaia	0.1077 hectares, more or less, being Lot 18 DP 44802. All Computer Freehold Register NA1554/27.	Ngāti Kahu NgāiTakoto Te Rarawa
1064690 Kaitaia	0.0857 hectares, more or less, being Lot 3 DP 42009. All Computer Freehold Register NA45A/690.	Ngāti Kahu NgāiTakoto, Te Rarawa
1064580 Kaitaia	0.0900 hectares, more or less, being Lot 24 DP 38127. All Computer Freehold Register NA45A/682.	Ngāti Kahu NgāiTakoto Te Rarawa
1065570 Kaitaia	0.1921 hectares, more or less, being Lot 2 DP 200918. All Computer Freehold Register NA129B/313.	Ngāti Kahu NgāiTakoto Te Rarawa
1065560 Kaitaia	0.0493 hectares, more or less, being Lot 1 DP 200918. All Computer Freehold Register NA129B/312.	Ngāti Kahu NgāiTakoto Te Rarawa

Kh 45 (

a the second

۰.

ιi

21 (1, 1)÷ ·

<u>,</u> г

ι, έ

:

. . . .

APPENDIX 6: RFR I

an s State 1993 Raine Reg

a a shiri Galariya ƙasar

	Property ID and Address	Legal Description	Other Relevant Iwi
n Sinne Anna Anna Anna Anna Anna Anna	1062920 Kaitaia	0.1303 hectares, more or less, being Lot 4 DP 48022. All Computer Freehold Register NA46C/513.	Ngāti Kahu NgāiTakoto Te Rarawa
	1064490 Kaitaia	0.1191 hectares, more or less, being Lot 29 DP 38127. All Computer Freehold Register NA45A/686.	Ngāti Kahu NgāiTakoto Te Rarawa
· · · ·	1062990 Kaitaia	0.1029 hectares, more or less, being Lot 11 DP 38127. All Computer Freehold Register NA45A/680.	Ngāti Kahu NgãiTakoto Te Rarawa
· · ·	1427480 Kaitaia	0.1156 hectares, more or less, being Lot 5 DP 48022. All Computer Freehold Register NA46C/514.	Ngāti Kahu Ngāi Takoto Te Rarawa
	1063000 Kaitaia	0.0612 hectares, more or less, being Lot 1 DP 200573. All Computer Freehold Register NA129B/156.	Ngāti Kahu NgāiTakoto Te Rarawa
•	1063010 Kaitaia	0.0643 hectares, more or less, being Lot 2 DP 200573. All Computer Freehold Register NA129B/157.	Ngāti Kahu NgāiTakoto Te Rarawa
	1064640 Kaitaia	0.0474 hectares, more or less, being Lot 2 DP 201146. All Computer Freehold Register NA129B/417.	Ngāti Kahu NgāiTakoto Te Rarawa
• • •	7000753 Kaitaia	0.0825 hectares, more or less, being Lot 7 DP 48022. All Computer Freehold Register NA46C/516.	Ngāti Kahu NgāiTakoto Te Rarawa
	1062960 Kaitaia	0.0857 hectares, more or less, being Lot 8 DP 38120. All Computer Freehold Register NA46C/511.	Ngāti Kahu NgāiTakoto Te Rarawa
• • , • *;	1064630 Kaitaia	0.1559 hectares, more or less, being Lot 1 DP 201146. All Computer Freehold Register NA129B/416.	Ngāti Kahu′ NgāiTakoto Te Rarawa
• • • • •	1061190 Kaitaia	0.0739 hectares, more or less, being Lot 2 DP 200776. All Computer Freehold Register NA129B/233.	Ngāti Kahu NgāiTakoto Te Rarawa
	1064720 Kaltaia	0.0489 hectares, more or less, being Lot 3 DP 200573. All Computer Freehold Register NA129B/158.	Ngāti Kahu NgāiTakoto Te Rarawa
	1061180 Kaitaia	0.0707 hectares, more or less, being Lot 1 DP 200776. All Computer Freehold Register NA129B/232.	Ngäti Kahu NgāiTakoto Te Rarawa

M.N. AG

. . 4

÷ -

APPENDIX 6: RFR LAND

Property ID and Address	Legal Description	Other Relevant Iwi
1064730 Kaitaia	0.0687 hectares, more or less, being Lot 4 DP 200573. All Computer Freehold Register NA129B/159.	Ngāti Kahu NgāiTakoto Te Rarawa
1062980 Kaitaia	0.0827 hectares, more or less, being Lot 10 DP 38120. All Computer Freehold Register NA46C/512.	Ngāti Kahù NgāiTakoto Te Rarawa
1061150 Kaitaia	0.1138 hectares, more or less, being Lot 15 DP 45215. All Computer Freehold Register NA31C/762.	Ngāti Kahu NgāiTakoto Te Rarawa
1438790 [,] Kaitaia	0.0568 hectares, more or less, being Lot 1 DP 202423 and Lot 6 DP 202423 (one fifth share). All Computer Freehold Register NA131A/21.	Ngāti Kahu NgāiTakoto Te Rarawa
1438800 ′Kaitaia	0.0448 hectares, more or less, being Lot 2 DP 202423 and Lot 6 DP 202423 (one fifth share). All Computer Freehold Register NA131A/22.	Ngāti Kahu NgāiTakoto Te Rarawa
1438810. Kaitaia	0.0516 hectares, more or less, being Lot 3 DP 202423 and Lot 6 DP 202423 (one fifth share). All Computer Freehold Register NA131A/23.	Ngāti Kahu NgāiTakoto Te Rarawa
1061440 Kaitaia	0.1136 hectares, more or less, being Lot 18 DP 38101. All Computer Freehold Register NA31C/756.	Ngāti Kahu NgāiTakoto Te Rarawa
1438830 Kaitaia	0.0401 hectares, more or less, being Lot 5 DP 202423 and Lot 6 DP 202423 (one fifth share). All Computer Freehold Register NA131A/25.	Ngāti Kahu NgāiTakoto Te Rarawa
1438820 Kaitaia	0.0402 hectares, more or less, being Lot 4 DP 202423 and 6 DP 202423 (one fifth share). All Computer Freehold Register NA131A/24.	Ngāti Kahu NgāiTakoto Te Rarawa
1061460 Kaitaia	0.0651 hectares, more or less, being Lot 1 DP 154600. All Computer Freehold Register NA92B/598.	Ngāti Kahu NgāiTakoto Te Rarawa
1064790 Kaitaia	0.0638 hectares, more or less, being Lot 2 DP 153985. All Computer Freehold Register NA92A/365.	Ngāti Kahu NgāiTakoto Te Rarawa
1064780 Kaitaia	0.0537 hectares, more or less, being Lot 1 DP 153985. All Computer Freehold Register NA92A/364.	Ngāti Kahu NgāiTakoto Te Rarawa
1217020 Kaitaia	0.0650 hectares, more or less, being Lot 2 DP 154600 and Lot 6 DP 154600 (one third share). All Computer Freehold Register NA92B/599.	Ngāti Kahu NgāiTakoto Te Rarawa

H.N. 1 47

.

11

.

ς,

Property ID and	Legal Description	Other Relevant Iwi
Address		
1217170	0.0650 hectares, more or less, being Lot 5 DP	Ngāti Kahu
Kaitaia	154600. All Computer Freehold Register NA92B/602.	NgāiTakoto Te Rarawa
1061470	0.0618 hectares, more or less, being Lot 3 DP 154600	Ngāti Kahu
Kaitaia	and 6 DP 154600 (one third share). All Computer Freehold Register NA92B/600.	NgāiTakoto Te Rarawa
1217120	0.0652 hectares, more or less, being Lot 4 DP 154600	Ngāti Kahu
Kaitaia	and Lot 6 DP 154600 (one third share). All Computer Freehold Register NA92B/601.	NgāiTakoto Te Rarawa
1415070	0.0660 hectares, more or less, being Lot 1 DP 79788.	Ngāti Kahu
Kaitaia	All Computer Freehold Register NA36C/523.	NgāiTakoto Te Rarawa
1415040	0.0666 hectares, more or less, being Lot 3 DP 79788.	Ngāti Kahu
Kaitaia	All Computer Freehold Register NA36C/525.	NgāiTakoto Te Rarawa
7006841	0.0880 hectares, more or less, being Lot 1 DP	Ngāti Kahu
Kaitaia	172135. All Computer Freehold Register NA105A/885.	NgāiTakoto Te Rarawa
1415080	0.0664 hectares, more or less, being Lot 16 DP	Ngāti Kahu NgāiTakoto
Kaitaia	79788. All Computer Freehold Register NA36C/537.	Te Rarawa
1068840	. 0.0830 hectares, more or less, being Lot 3 DP 42727. All Computer Freehold Register NA41D/118.	Ngāti Kahu NgāiTakoto
Kaitaia		Te Rarawa
1068850	0.0384 hectares, more or less, being Lot 1 DP 194928. All Computer Freehold Register NA123B/412.	Ngāti Kahu NgāiTakoto
Kaitaia		Te Rarawa
7000958	0.0658 hectares, more or less, being Lot 3 DP 61779 All Computer Freehold Register NA17C/909.	Ngāti Kahu NgāiTakoto
Kaitaia		Te Rarawa
1068860	0.0425 hectares, more or less, being Lot 2 DP	Ngāti Kahu NgāiTakoto
Kaitaia	194928. All Computer Freehold Register NA123B/413.	Te Rarawa
1068640	0.1396 hectares, more or less, being Lot 8 DP 42727.	Ngāti Kahu NgāiTakoto
Kaitaia	All Computer Freehold Register NA41D/1120	Te Rarawa
7000937	0.0658 hectares, more or less, being Lot 4 DP 61030.	Ngāti Kahu
Kaitaia	All Computer Freehold Register NA17C/903.	NgāiTakoto Te Rarawa

APPENDIX 6: RFR LAND

۰.

H.11. 48

	LAND HOLDING A	GENCY: Housing New Zealand Corporation	
· ·	Property ID and Address	Legal Description	Other Relevant Iwi
	7000938 Kaitaia	0.0708 hectares, more or less, being Lot 3 DP 61030. All Computer Freehold Register NA17C/902.	Ngāti Kahu NgāiTakoto Te Rarawa
	1439260 Kaitaia	0.0809 hectares, more or less, being Lot 3 DP 49527. All Computer Freehold Register NA16A/998.	Ngāti Kahu NgāiTakoto Te Rarawa
	7006451 Waipapakauri	0.0825 hectares, more or less, being Lot 1 DP 115061. All Computer Freehold Register NA65C/57.	Ngāti Kahu NgāiTakoto Te Rarawa
	7001335 Awanui	0.0915 hectares, more or less, being Lot 7 DP 91629. All Computer Freehold Register NA48A/599.	Ngāti Kahu NgāiTakoto Te Rarawa

andar Maria Maria Maria Maria Maria

 A state . .

		AGENCY: Land Information New Zealand	
	Address or Property ID	Legal Description	Other Relevant Iwi
	Far North Road,	0.32 hectares, approximately, being Part Rotorua KGR	Ngāti Kahu
	Opoe	Extension between Section 45 Block VII Opoe Survey	NgāiTakoto
	ID 10007	District and Lot 2 DP 369519. Subject to survey.	Te Rarawa
n in territori General Estate († 191		2.30 hectares, approximately, being Parts Muriwhenua South adjoining Part Section 54 Block V Opoe Survey District. Subject to survey.	Ngāti Kahu NgāiTakoto Te Rarawa
2 - 1 - 1 - 1 - 1 - 1 - 1 - 1 - 1 - 1 -	Eden Terrace,	0.4884 hectares, more or less, being Part Lot 13 DP	Ngāti Kahu
	Kaitaia	39501 and Lot 3 and Part Lot 10 DP 25798. Subject to	NgāiTakoto
	ID 10291	survey.	Te Rarawa
	Kitchener Road,	0.94 hectares, approximately, Part Old Awanui	Ngāti Kahu
	Kaitaia	Riverbed adjacent to Lots 1, 58, 10-11 and 17-19 DP	NgāiTakoto
	ID 10292	73198 and Lots 2-4 DP 77439. Subject to survey.	Te Rarawa

 $\mathcal{A}^{*} = \{ i, j \}$

APPENDIX 6: RFR LAND

M.N. **/**49 ЬM

;

the second

÷

.

.

. .

APPENDIX 6: RFR LAND

n i Sirika National Sirika National Sirika

	LAND HOLDING A	AGENCY: New Zealand Police	
	Address or Property ID	Legal Description	Other Relevant lwi
	Kaitaia Police Station, 15-17 Redan Road	0.3867 hectares, more or less, being Lot 1 DP 184490. All Computer Freehold Register NA112A/783.	Ngāti Kahu NgāiTakoto Te Rarawa
;	2 Matilda Place, Kaitaia	0.0663 hectares, more or less, being Lot 1 DP 72868. All Computer Freehold Register NA107B/435.	Ngāti Kahu NgāiTakoto Te Rarawa
	2B Matilda Place, Kaitaia	0.0920 hectares, more or less, being Lot 3 DP 72868. All Computer Freehold Register NA40C/118.	Ngāti Kahu NgāiTakoto Te Rarawa
	2C Matilda Place, Kaitaia	0.0845 hectares, more or less, being Lot 4 DP 72868. All Computer Freehold Register NA35B/822.	Ngāti Kahu NgāiTakoto Te Rarawa
	31 Grigg St, Kaitaia	0.0770 hectares, more or less, being Lot 52 DP 83778. All Computer Freehold NA112A/576.	Ngāti Kahu NgāiTakoto Te Rarawa

•••		AGENCY: Ministry of Education	
	Address or Property ID	Legal Description	Other Relevant lwi
	Northland Polytechnic (Northtec), 21 South Rd, Kaitaia	0.3299 hectares, approximately, being Lots 1 and 20 and Part Lot 21 DP 14963. All Computer Freehold Register NA89C/585. Subject to survey.	Ngāti Kahu NgāiTakoto Te Rarawa
	Teachers Residence 60-62 Redan Road, Kaitaia	0.2390 hectares more or less, being Section 31 Block V Takahue Survey District. All <i>Gazette</i> 1948 p 350.	Ngāti Kahu NgāiTakoto Te Rarawa

M-N. Ka (00) 1 50 RM

лу.,

APPENDIX 6: RFR LAND

× .

Address or Property ID	Legal Description	Other Relevant Iwi
Waipapakauri Beach Conservation Area	21.5 hectares, approximately, being Crown Land, adjoining Lot 1 DP 137182. Subject to survey.	Ngāti Kahu NgāiTakoto Te Raráwa
Lake Ngatu Recreation Reserve	15.0 hectares, approximately, being Part Section 99 Block VIII Opoe Survey District. Part <i>Gazette</i> 1980 p 3082. Subject to survey.	Ngāti Kahu NgāiTakoto Te Rarawa
Sweetwater Dune Lakes Conservation Area	 7.6220 hectares, more or less, being Section 3 SO 64320. 66.0 hectares, approximately, being Lake Heather and Lake Rotoroa. Subject to survey. 	Ngāti Kahu NgāiTakoto Te Rarawa
Sweetwater Scenic Reserve	20.0 hectares, approximately, being Stopped Road as shown "A" on SO 67214. All <i>Gazette</i> 1994 p 2982. Subject to survey.	Ngāti Kahu NgāiTakoto Te Rarawa
Waipapakauri Beach North Conservation Area	1.18 hectares, approximately, being Part Section 1 Block XV Opoe Survey District. Subject to survey.	Ngăti Kahu NgăiTakoto Te Rarawa
Unahi Conservation Area	1.0 hectares, approximately, being Sections 39 and 40 Block X Rangaunu Survey District and Part Section 4 Block VI Rangaunu Survey District. Subject to survey.	Ngāti Kahu NgāiTakoto Te Rarawa
Awanui River Local Purpose (Esplanade)	0.3728 hectares, approximately, being Parts Lot 3A DP 2899, as shown coloured yellow on SO 29355. Part <i>Gazett</i> e 1995 p 1911. Subject to survey.	Ngāti Kahu NgāiTakoto Te Rarawa
Reserve	0.1080 hectares, approximately, being Part Old Land Claim 214, as shown coloured yellow on SO 29355. Part <i>Gazette</i> 1995 p 1911. Subject to survey.	
en daar aan di Gaar ah di barange Galage	0.3262 hectares, approximately, being Part Old Land Claim 214, as shown coloured yellow on SO 29355. Part <i>Gazette</i> 1995 p 1911. Subject to survey.	n de la constante Servició de la constante Servició de la constante
	0.4245 hectares, approximately, being Parts Lot 3B DP 2899, as shown coloured yellow on SO 29355. Part <i>Gazette</i> 1995 p 797. Subject to survey.	ويونون کې رومېږي. د د د د د د د د
Gill Road Scenic Reserve	2.5874 hectares, approximately, being Parts Old Land Claim 159, as shown coloured purple on SO 22087/4. Part Gazette 1995 p 1911. Subject to Survey.	Ngāti Kahu NgāiTakoto Te Rarawa
Waipapakauri Local Purpose Reserve	2.2384 hectares, approximately, being Part Bed of the Waipapakauri River, as shown coloured sepia on SO 32751. Part <i>Gazette</i> 1995 p 1911. Subject to survey.	Ngāti Kahu NgāiTakoto Te Rarawa
n an an Araba An Anna Anna An Anna Anna	0.4426 hectares, approximately, being Part Bed of the Waipapakauri River, as shown coloured sepia on SO 32751. Part <i>Gazette</i> 1995 p 1911. Subject to survey.	

V.11-1

Address or Property ID	Legal Description	Other Relevant Iwi
Waipapakauri Scenic Reserve	11.7230 hectares, more or less, being Section 10 SO 365322. All Computer Freehold Register 307035.	Ngāti Kahu NgāiTakoto
	4.9183 hectares, more or less, being Sections 1 and 2 SO 403346. All Computer Interest Register 427600.	Te Rarawa

an an an tais Tais an tais

 \mathbf{h}

. .

LAND HOLDING AGENCY: Housing New Zealand Corporation		
 Address or Property ID	Legal Description	Other Relevant Iwi
4002913	0.4012 hectares, more or less, being Lot 1 DP 190149.	Ngāti Kahu
Kaitaia	All Computer Freehold Register NA120B/203.	Te Rarawa
7000907	0.0626 more or less, being Lot 1 DP 212057.	Ngāti Kahu
Ahipara	All Computer Freehold Register NA138C/584.	Te Rarawa

.

$\sim r_{ee}^{-1}$	LAND HOLDING AGENCY: Land Information New Zealand		
	Address or Property ID	Legal Description	Other Relevant Iwi
	Okahu Road, Kaitaia ID 10040	0.1163 hectares, more or less, being Section 1 SO 68141.	Ngāti Kahu Te Rarawa
· · · · · · · · · · · · · · · · · · ·	Ahipara Road, Kaitaia ID 10251	0.0390 hectares, more or less, being Lot 5 DP 138309.	Ngāti Kahu Te Rarawa

LAND HOLDING AGENCY: Department of Conservation			
Address or other Description	Legal Description	Other Relevant Iwi	
Ahipara Recreation Reserve (those parts within Te Aupouri Area of Interest)	1.3785 hectares, approximately, being Ahipara 2B55. All GN 579670.1. Subject to survey.	Ngāti Kahu Te Rarawa	
Kaitaia Scenic Reserve	7.6890 hectares, more or less, being Section 43 Block X Takahue Survey District. All <i>Gazette</i> 1924 p 2172.	Ngāti Kahu Te Rarawa	

L.N-A 52

hM

Ĵ.

1

 $\mathbf{r} \in \mathcal{I}$

APPENDIX 6: RFR LAND

e e e e		AND HOLDING AGENCY: Department of Conservation		
	Address or other Description	Legal Description	Other Relevant Iwi	
	Herekino Forest (Part Northland Conservation Park)	256.9374 hectares, more or less, being Sections 96.8842 and 160.0531 Block IX Takahue Survey District. All <i>Gazette</i> 1938 page 815.	Ngāti Kahu Te Rarawa	
	(those parts within Te Aupouri Area of Interest)	165.1117 hectares, more or less, being Section 9 Block XIV Takahue Survey District. Part <i>Gazette 1</i> 925 page 1834.		
		82.34 hectares, approximately, being Parts Uwhiro Block Part <i>Gazette</i> 1906 page 1427. Subject to survey.		
	St. Sec. 6	586.54 hectares, approximately, being Parts Takahue 1. Subject to survey. Part <i>Gazette</i> 1906 page 1427 and Part <i>Gazette</i> 1935 page 2785. Subject to survey.		
		168.1775 hectares, approximately, being Part Section 28 Block X Takahue Survey District. Part <i>Gazette</i> 1952 page 199. Subject to survey.		
n og en og skolarister Nacional for en forsen og Nacional for en forsen og skolarister		2793.5567 hectares, approximately, being Parts Orowhana Block. Part <i>Gazette</i> 1925 page 549, Part <i>Gazette</i> 1906 page 1427 and Part <i>Gazette</i> 1935 page 2785. Subject to survey.		
n an		23.1657 hectares, more or less, being Section 46 Block X Takahue Survey District. All <i>Gazette</i> 1980 page 3269.		
et a distriction and p transformer generation		272.2497 hectares, more or less, being Sections 31, 56 and 58 Block X Takahue Survey District. Part <i>Gazette</i> 1952 page 422:		
n en staten Nord Weight St		34.1959 hectares, more or less, being Pukepoto 4A1 and 4B2. All <i>Gazette</i> notice B870397.1 and all Computer Interest Register NA82C/288.		
n Lattico - All Jacob Lattico - Allo Jacob Lattico - Allo		107.0899 hectares, more or less, being Section 61 Block X Takahue Survey District. All <i>Gazette</i> 1967 page 1017.	n an an Artain Airtean Airtean	
		2.4534 hectares, more or less, being Part Lot 4 DP 28278. All Computer Freehold Register NA 706/78.	ter ter ser en	
	$(1, \dots, n_{n-1})$	47.82 hectares, approximately, being Part Kaitaia B. Subject to survey. Section 23 Reserves and other Lands Disposal and Public Bodies Empowering Act 1924. Subject to survey.	n an Anna an Anna an Anna an Anna Anna Anna	
	n an an an Arrange an Arrange An Arrange an Arrange an Arrange Arrange an Arrange an A Arrange an Arrange an Ar	25.06 hectares, approximately, being Parts Kaitaia A. Part <i>Gazette</i> 1935 page 2785 and Part Section 23 Reserves and other Lands Disposal and Public Bodies Empowering Act 1924. Subject to survey.	and the second sec	
n an an tha a Tha an tha an t		6.0903 hectares, more or less, being Sections 37, 38 and 39 Block X Takahue Survey District. All <i>Gazette</i> 1967 page 1146.	i serie serie de la composition de la composition de la composition de la composition de la composition de la composition de la composition de la composition de la composition de la composition de la composition de la composition de la composition de la compositio	

M.N. RA (0) J 53

.

1

1 . .

۰. .

алана 1970 - Сарана 1970 - Сарана	LAND HOLDING A	GENCY: Housing New Zealand Corporation	
	Address or other Description	Legal Description	Other Relevant Iwi
ν. 	7003770 Houhora	0.3232 hectares, more or less, being Lot 1 DP 89596. All Computer Freehold Register NA46D/297.	Ngāti Kuri
	7006452 Houhora	0.6034 hectares, more or less, being Lot 1 DP 106824. All Computer Freehold Register NA59C/437.	Ngāti Kuri

		GENCY: Department of Conservation	
•	Address or other Description	Legal Description	Other Relevant Iwi
	Kermadec Islands Nature Reserve (all Islands)	3360.00 hectares, approximately, being the Kermadec Islands. Subject to survey.	Ngāti Kuri
	Three Kings Islands Nature Reserve. (Manawatāwhi).	684.7281 hectares, more or less, being Three Kings Islands or Manawa Tahi Islands. All Computer Freehold Register NA149/231.	Ngāti Kuri
	Motuopao Island Nature Reserve	,29.1 hectares, approximately, being Motuopao Island. All <i>Gazette</i> 1962 p 2118. Subject to survey.	Nģāti Kuri
	Te Paki Road	0.5 hectares, approximately, being Part Muriwhenua Block. Balance Gazette 1983 p 485. Subject to survey.	Ngāti Kuri
n seu ago contra an Chair ann an Aistean an Chair an Chairtean an		14055 hectares, approximately, being Allotments 16, 17, 18, Parts Allotment 13 Parish of Muriwhenua and Parts Section 41 SO434210. Part Gazette notice B322652.1. Subject to survey.	Ngāti Kuri
na shekara ka		1.3670 hectares, approximately, being Sections 5 and 6 SO 434210. Part Gazette 2013, page 3063.	
	la senten en fatter de Senten de la fatter de la senten de la senten La senten de la sente	0.02 hectares, approximately, being Part Section 14 SO 434210. Part Gazette 2013, page 3063. Subject to survey.	-
		0.72 hectares, approximately, being Parts Muriwhenua Block. Part Gazette 2005 page 1912. Subject to survey.	
		489.0600 hectares, more or less, being Lot 2 DP 70355. All Computer Freehold Register NA27A/351.	
an a		4.1707 hectares, more or less, being Lot 2 DP 56356. All Computer Freehold Register NA26B/949.	
na starge star Nationalista Nationalista		634.0000 hectares, more or less, being Lot 1 DP 117432. All Computer Freehold Register NA66D/302.	
	North Cape Scientific Reserve	682.7046 hectares, more or less, being Section 1 Block V North Cape Survey District. All GN A33438.	Ngāti Kuri

54

 \mathbf{s}_{i}^{t}

,

į,

 $\{\alpha,\beta_1,\beta_2\}$ Repair 2

i

.

۰,

٩.,

·:/ ·

15 5

APPENDIX 6: RFR LAND

APPENDIX 6: RFR LAND

· ·		GENCY: Department of Conservation	
	Address or other Description	Legal Description	Other Relevant Iwi
	Mokaikai Scenic Reserve	292.0 hectares, approximately, being Part Ohao 2B and 2C. Part <i>Gazette</i> notice B322652.2. Subject to survey.	Ngāti Kuri
		1431.0 hectares, approximately, being Part Mokaikai Block. Balance Computer Freehold Registers NA738/244 (1/2 share); NA2108/28 (3/8 share) and Computer Freehold Registers NA1A/1450 (1/8 share). Subject to survey.	
an tana An arat	Lake Taeore Wildlife	18.3120 hectares, approximately, being Lake Taeore. All <i>Gazette</i> 1982 p 2785. Subject to survey.	Ngāti Kuri
n e e e Strenger (n. 1927)	Management Reserve	7.0900 hectares, more or less, being Section 10 Block XIII Tarawara Survey District. All <i>Gazette</i> notice B274620.1.	andra an Sana ang ang an Sana ang ang ang ang Sana ang ang ang ang ang ang ang ang ang
	Bulrush Lake Conservation Area	22.9470 hectares, more or less, being Sections 9 and 12 Block IV Houhora West Survey District.	Ngāti Kuri
	Te Ramanuka Conservation Area	0.4209 hectares, more or less, being Section II Block IV Houhora West Survey District. All Gazette 1985 p 2717.	Ngāti Kuri
n an		125 hectares, approximately, being Parts Section 3 Block IV Houhora West Survey District. Subject to survey.	
		25 hectares, approximately, being Parts Section 1 Block IV Houhora West Survey District. Subject to survey.	
Y LOCET	e i goog e t	13 hectares, approximately, being Swan Lake. Subject to survey.	
	by a straight of the	21 hectares, approximately, being Lake Half. Subject to survey.	n an ann an Anna Anna An Stàitean Anna Anna Anna An Anna Anna Anna Anna
	ev sun de la companya de la company A companya de la comp	44 hectares, approximately, being Part Section 4 Block IV Houhora West Survey District; Part Gazette 1961 p 911. Subject to survey.	
	Cape View Conservation Area	20.0010 hectares, more or less, being Section 1 SO 65969.	Ngāti Kuri

LAND HOLDING AGENCY: Department of Conservation		
Address or other Description	Legal Description	Other Relevant lwi
Paxton Point Conservation Area	418 hectares, approximately, being Section 29 Block I, Section 1 Block Houhora East Survey District, Part Section 9 Block XIII Tarawara Survey District and Section 2 SO 58712. Subject to survey.	Ngāti Kuri NgāiTakoto

K.N. Rh

55 hu

APPENDIX 6: RFR LAND

LAND HOLDING AGENCY: New Zealand Police		
Address or other Description	Legal Description	Other Relevant Iwi
Houhora Police Station, Lamb Road	0.2443 hectares, more or less, being Lots 1, 2 and 3 DP 44000. All Computer Freehold Register NA105D/620.	Ngāti Kuri NgāiTakoto Ngāti Kahu

LAND HOLDING AGENCY: Ministry of Education		
Address or other Description	Legal Description	Other Relevant Iwi
Pukenui School	1.3191 hectares, approximately, being Lots 39, 40, 41, 42 and 43 DP 44000, Part Lot 3 DP 11051 and Section 3A Block XI Houhora East Survey District. All <i>Gazette</i> notice A289422. Subject to survey.	Ngāti Kuri NgāiTakoto Ngāti Kahu
an a	0.1895 hectares, more or less being Lots 44 and 45 DP 44000. All <i>Gazette</i> notice. B712489.2.	

M.M. RA 56