TARANAKI WHĀNUI KI TE UPOKO O TE IKA

and

THE PORT NICHOLSON BLOCK SETTLEMENT TRUST

and

THE SOVEREIGN

in right of New Zealand

·):)

17

DEED OF SETTLEMENT:

RFR LAND SCHEDULE

Ì

Right of First Refusal Properties - General

AGENCY	Property name	LEGAL DESCRIPTIONS
Department of Conservation	Wrights Hill Road Stewardship	1.9458 hectares more or less being Part Lots 2, 5 and 6 DP 1440, Part Lots 8, 9 and 10, Block H, DP 1543, Part Section 9 Upper Kaiwharawhara District and Part Section 55 Karori District. Part GN 516873.
Department of Conservation	Wrights Hill Recreation Reserve	3.6815 hectares more or less being Section 15 Upper Kaiwharawhara District. All CFR WN54C/957.
Department of Conservation	Waitohu Road Stewardship	0.0103 hectares more or less being Section 139 Harbour District. Part CFR WN427/300.
Department of Conservation	Lowry Bay Scenic Reserve Site One	0.3007 hectares more or less being Lot 15 DP 42970. All CFR WN15C/1192.
Department of Conservation	Lowry Bay Scenic Reserve Site Two	43.6555 hectares more or less being Section 115 Harbour District. All CFR WN8A/1460, All CFR WN8A/1461 and T. 233268.1.
Department of Conservation	Wainuiomata Scenic Reserve	159.4800 hectares more or less being Section 106 Wainuiomata District, All CFR WN20C/1390, Balance T. 869442 and All T. 427535.3.
Department of Conservation	Bracken Street Stewardship	2.8169 hectares more or less being Sections 978 and 979 Hutt District. All Gazette 1998 page 1111.



233

.

 $\overline{}$

AGENCY	Property name	LEGAL DESCRIPTIONS
AGENCY Department of Conservation	Property name Part Rimutaka Forest Park	LEGAL DESCRIPTIONS 667.4000 ha more or less being Lot 1 DP 54486. All B.368051.1. 4830.0000 ha more or less being Section 111 Wainuiomata District. All CFR WN29C/242. 640.7202 ha more or less being Part Sections 19, 20, 21 and 83 Wainuiomata District and Lot 4 DP 23716. Balance CFR WN21A/861. 10.7041 ha more or less being Part Lot 1 DP 24739. Balance CFR WN11A/469. 2.6100 ha more or less being Lot 1 DP 56279. All CFR WN29B/419. 0.8340 ha more or less being Lot 2 DP 50482. All CFR WN22C/579. 0.4737 ha more or less being Lot 1 DP 55528. All CFR WN25B/141. 9.3229 ha more or less being Lot 1 DP 15042. All CFR WN52B/141. 9.3229 ha more or less being Lot 1 DP 24739. All Transfer A028861. 3.8996 ha more or less being Part Lot 1 DP 23716. Balance CFR WN5C/157. 33.9936 ha more or less being Section 98 Wainuiomata District. All CFR WN35/17. 123.4756 ha more or less being Lot 1 DP 49996. All CFR WN20A/540 76.6382 ha more or less being Part Lot 2 DP 8747. Balance Transfer 865440.
Department of Conservation	Fort Street Stewardship	0.3086 hectares more or less being Lot 23 DP 9828. All GN 596080.1.
Department of Conservation	Point Halswell Public Reserve	0.9207 hectares more or less being Part Halswell Miltary Reserve and Part Section 1 Watts Peninsula District. Section 3 of the Massey Burial - Ground Act 1925.



234

_

AGENCY	Property name	LEGAL DESCRIPTIONS
Department of Conservation	Government Buildings Historic Reserve	1.1732 hectares more or less being Section 1 SO 37161. All GN 246890.1.
Department of Conservation	Turnbull House Historic Reserve	0.0539 hectares more or less being Lot 3 DP 2991. All CFR WN237/291. 0.0107 hectares more or less being Lot 3 DP 10325. All CFR WN436/191. 0.0132 hectares more or less being Lot 1 Plan A/2948. All CFR WN436/125.
Department of Conservation	Fitzherbert Scenic Reserve	7.2910 hectares more or less being Lot 3 DP 83597. All CFR WN50D/287.
Department of Conservation	Otari Stewardship Area	20.2519 hectares more or less being Part Otari A2 and A3. All GN B728976.1 and 2.1173 hectares, more or less, being Part Section 1 SO 35925. All GN B 800393.2.
Department of Conservation	Turakirae Head Scientific Reserve	70.6350 ha more or less being Lots 1, 2, 4 and 5 DP 35261 and Lots 3, 6 and 7 DP 35262. All CFR WN12D/1496. 56.9630 ha more or less being Lot 1 DP 47456. All CFR WN21C/357.
Department of Conservation	Coromandel Street Stewardship	0.3462 hectares more or less being Section 1342 Town of Wellington. All CFR WN38A/760.
Land Information New Zealand	Ex NCEC Chartwell	0.1715 hectares more or less being Lot 74 DP 32081. Part GN 873330.
Land Information New Zealand	TRELISSICK PARK	0.0030 hectares more or less being Section 1 SO 33736. Part GN 489283.1.
Land Information New Zealand	FITZHERBERT RD WAINUIOMATA	0.0379 hectares more or less being Part Lot 23 DP 14197. Part GN 763246.

- - - -



AGENCY	Property name	LEGAL DESCRIPTIONS
Land Information New Zealand	JACKSON ST PETONE	0.1518 hectares more or less being Part Lot 2 DP 13037. Part T. 315264.
Land Information New Zealand	COAST RD WAINUIOMATA	1.1246 hectares more or less being Part Orongorongo B3 and B4.
Land Information New Zealand	Fitzroy Bay Horokiwi Quarries Limited	10.5 hectares approximately being Part Old Seabed.
Land Information New Zealand	Wharehoa Kohanga Reo	0.3924 hectares more or less being Section 938 Hutt District. AI CFR WN40D/909.
Land Information New Zealand	TRACTION WORKSHOPS	0.1394 hectares more or less being Lot 1 DP 327548. All CFR 112046.
Land Information New Zealand	KAIWHARAWHARA STREAM BANK	Pt Lot 91 Deeds Plans 153, Section 1 SO 21109, Pt Lot 1 DP 10955, Pt Lot 1 DP 7591, Pt Lot 1 DP 10714, Pt Lot 82 Deeds 153, Pt Lot 1 and 2 DP 6732, Pt Lots 1 and 2 DP 6757, GN A037532.
Land Information New Zealand	Egmont St	0.0444 hectares approximately being Part Section 183 Town of Wellington. Deeds Index 1/183. 0.0370 hectares approximately being Part Section 184 Town of Wellington. Deeds Index 1/184.



. –

AGENCY	Property name	LEGAL DESCRIPTIONS
Land Information New Zealand	Site of Australian High Commission	 0.3759 hectares more or less being Part Section 1296 Town of Wellington. All Proc 5388, All Proc 513558 and All Proc 553235. 0.0008 hectares more or less being Part Section 615 Town of Wellington. All Proc 996980.
Land Information New Zealand	Abel Smith St	0.4421 hectares more or less being Section 1226 Town of Wellington. Part Proc 590269.
Land Information New Zealand	Clifton Tce	0.4496 hectares more or less being Section 1 SO 30711. All T.333092.
Ministry of Justice	Supreme Court	0.3166 hectares more or less being Section 1 SO 37081. All CFR WN43B/18
Ministry of Justice	Supreme Court	0.0697 hectares more or less being Section 1 SO 37067. All CFR WN42D/1000. 0.0925 hectares more or less being Section 2 SO 37067. All CFR WN43B/1.
Ministry of Justice	Court of Appeal	0.2986 hectares more or less being Part Section 1 SO 37158. Balance CFR WN44A/241.
Ministry of Justice	Wellington High Court	0.2315 hectares more or less being Section 1 SO 35741. All CFR WN43B/185. 0.0989 hectares more or less being Section 2 SO 35741. All CFR WN43B/186.
Ministry of Justice	Wellington District Court	0.1641 hectares more or less being Sections 1, 2 and 3 Thorndon Reclamation and Lot 1 DP 6634. All CFR WN41D/189.
Department of Corrections	Wellington Prison	1.0901 hectares more or less being Part Lot 4 Block XII DP 858. All CFR WN46B/923.

....



AGENCY	Property name	LEGAL DESCRIPTIONS
Department of Corrections	Wellington Prison	0.4527 hectares more or less being Part Lot 4 DP 4741 and Section 1 SO 24508. All CFR WN46B/926.
Department of Corrections	Wellington Prison	4.7775 hectares more or less being Part Lot 1 DP 8458. All CFR WN46B/924.
Department of Corrections	Wellington Prison	0.5084 hectares more or less being Part Lot 1 DP 4741. All CFR WN46B/927.
Department of Corrections	Wellington Prison	6.2561 hectares more or less being Section 1 SO 37939. All CFR 80469.
New Zealand Police	Wainuiomata Police Station	0.1089 hectares more or less being Lots 18 and 19 DP 17210 and Lots 1 and 2 DP 25430. All GN 665194.1.
New Zealand Police	Kilbirnie CPC	0.0635 hectares more or less being Section 24 Evans Bay District. All CFR WN859/12.
New Zealand Police	Wellington Dog Section	1.2805 hectares more or less being Lot 3 DP 74987. All CFR WN42A/534.
New Zealand Police	Petone CPC	0.1075 hectares more or less being Part Section 6 Hutt District. All GN B285810.1.
New Zealand Police	Electronics workshop	0.0110 hectares more or less being Section 1 SO 24543. Balance GN 553232. 0.1562 hectares more or less being Lots 9, 10, 11, 13, 14, 15, 16 and 18 and Part Lots 8, 12 and 17 DP 1776. All GN 556430.
New Zealand Police	Eastbourne Police Station	0.2142 hectares more or less being Lots 5 and 6 DP 1679. All CFR WN234/218.
Ministry of Social Development		0.1065 hectares more or less being Lot 23 DP 1612. All GN 328532.1.



AGENCY	Property name	LEGAL DESCRIPTIONS
Ministry of Social Development		0.1110 hectares more or less being Lots 11 and 12 DP 23718. Part Gazette 1975 page 1411.
Ministry of Social Development		0.4131 hectares more or less being Lot 10 DP 23091. All GN 766224.
Ministry of Social Development	Epuni Care & Protection Unit	0.4249 hectares more or less being Lot 7 DP 19629. Part Proc 5268. 0.9921 hectares more or less being Part Section 117 Epuni Hamlet. Part CFR WN478/254.
Ministry of Education	Arakura School	2.6961 hectares more or less being Part Lot 9 DP 19728. Balance Proc 477260.
Ministry of Education	Berhampore School	1.0524 hectares more or less being Lot 10 DP 2504 and Lot 2 DP 316161. All CFR 63190.
Ministry of Education	Brooklyn School (Wellington)	0.9059 hectares more or less being Part Section 33 Owhiro District. Balance CFR WNC4/961.
Ministry of Education	Cashmere Avenue School	 1.7229 hectares more or less being Lot 1 DP 9871. All GN 877239. 0.1108 hectares more or less being Lots 8 and 9 Block III DP 2424. All CFR WN460/231. 0.0521 hectares more or less being Lot 10 Block III DP 2424. All CFR WN327/74. 0.0448 hectares more or less being Lot 11 Block III DP 2424 All Proc 2721.




AGENCY	Property name	LEGAL DESCRIPTIONS
Ministry of Education	Central Regional Health School	0.0870 hectares more or less being Lots 8 and 9 DP 323. All GN 770177.1 0.0306 hectares more or less being Part Lot 1 DP 3077. All GN 590864.1 0.0004 hectares more or less being Part Lots 2 and 3 DP 3077. All GN 617176.1
Ministry of Education	Chartwell School	2.0310 ha more or less being Lot 61 DP 29071. All GN 809771.
Ministry of Education	Clifton Tce Model School	0.1424 hectares more or less being Lot 1 DP 89602. All CFR WN57A/679.
Ministry of Education	Clyde Quay School	0.5643 hectares more or less being Section 1251 Town of Wellington. All CFR WNE1/693
Ministry of Education	Correspondence School	0.0485 hectares more or less being Lot 18 and Part Lot 17 DP 997. All GN 989466.
Ministry of Education	Epuni School	2.1954 hectares more or less being Section 115 and Part Section 114 Epuni Hamlet, Part Lots 2 and 3 DP 12759 and Lot 186 DP 15426. All GN 535921.1. 0.4504 hectares more or less being Lot 192 DP 15426. All Proc 483687.
Ministry of Education	Fernlea School	0.0752 hectares more or less being Part Lot 106 DP 19009 and Part Lot 99 DP 19428. All GN 331929.1. 0.0372 hectares more or less being Lot 1 DP 24711. All GN 751255. 2.2540 hectares more or less being Part Section 17 Lowry Bay District and Part Section 41 Wainuiomata District. All Proc



-

AGENCY	Property name	LEGAL DESCRIPTIONS
		492302.
Ministry of Education	Former Petone School West	 0.1024 hectares more or less being Part Subdivision 19B of Section 3 Hutt Distict. All CFR WN188/13. 0.1027 hectares more or less being Part Subdivision 19C of Section 3 Hutt Distict. Balance CFR WN188/14. 0.1032 hectares more or less being Part Subdivision 19D of Section 3 Hutt District. All CFR WN272/169. 0.3182 hectares more or less being Part Subdivisions 19B, 19C and 19D of Section 3 Hutt District. Balance CFR WN190/48.
Ministry of Education	Gracefield School	0.4007 hectares more or less being Lot 1 DP 319038. All CFR 74498 1.6221 hectares more or less being Lot 2 DP 319038. All CFR 74499 0.1356 hectares more or les being Lot 3 DP 319038. All CFR 74500
Ministry of Education	Hataitai School	0.7950 hectares more or less being Section 134 Evans Bay District. All CFR WNC4/959.



AGENCY	Property name	LEGAL DESCRIPTIONS
Ministry of Education	Heretaunga College	5.9977 hectares more or less being Lots 11, 12, 13, 14, 15, 16, 17, 18, 19, 20, 21, 22, 23, 24 and 25 and Part Lot 26 DP 9348. All Proc 437668. 1.9670 hectares more or less being Part Section 94 Hutt District and Lot 22 DP 2636. All CFR 148848. 0.1230 hectares more or less being Section 1 SO 23077. All Proc 6162. 1.4595 hectares more or less being Parts Section 94 Hutt District. All Proc 6009.
Ministry of Education	Houghton Valley School	1.7177 hectares more or less being Section 1 SO 384813 and Lots 293, 296, 298 and 300 and Part Lots 295 and 297 DP 171. All CFR 364799.
Ministry of Education	Hutt Central School	0.1207 hectares more or less being Lots 20 and 21 DP 1792. All Proc 2679. 1.8065 hectares more or less being Part Momi 2,1A, 2,1B, 2,1C and 2,2. Balance Proc 2588.
Ministry of Education	Hutt Valley High School	0.0638 hectares more or less being Lot 2 DP 8552. All CFR WN391/52. 0.1274 hectares more or less being Lots 3 and 4 DP 8552. All CFR WN391/50. 0.0637 hectares more or less being Lot 5 DP 8552. All Proc 1909. 0.0624 hectares more or less being Lot 6 DP 8552. All CFR WN415/167. 6.9153 hectares more or less being Part Lot 2 DP 302798.Balance CFR 10779.



AGENCY	Property name	LEGAL DESCRIPTIONS
Ministry of Education	Island Bay School	1.3957 hectares more or less being Sections 19 and 20 Town District. All CFR WNC4/956.
Ministry of Education	Kelburn Normal School	0.5104 hectares more or less being Section 71 Karori District. All CFR WN1D/434.
Ministry of Education	Kilbirnie School	0.7474 hectares more or less being Sections 143 and 144 Evans Bay District. All CFR WND4/1058.
Ministry of Education	Kimi Ora School	0.0398 hectares more or less being Lot 2 DP 352333. All CFR 214491. 0.0025 hectares more or less being Part Lot 15 DP 861. All GN 803780. 0.0396 hectares more or less being Lot 1 DP 76023. All CFR WN42C/709. 0.0782 hectares more or less being Lots 22 and 24 Deeds Plan 27. All GN 866350.
Ministry of Education	Konini Primary School (Wainuiomata)	5.1375 hectares more or less being Part Sections 5 and 6 Lowry Bay District and Lots 20, 154, 155, 156 and 174 DP 26454. All GN 819749.
Ministry of Education	Korokoro School	0.9025 hectares more or less being Lot 1 DP 327546. All CFR 112042. 0.2529 hectares more or less being Lot 3 DP 29729. All GN 802925. 0.1583 hectares more or less being Part Subdivision 53 of Sections 1 and 2 Hutt District. All Proc 506798.
Ministry of Education	Lyall Bay Kindergarten	0.0678 hectares more or less being Lot 48 DP 2560. All GN 770177.1.

- - - -

- -- - - -



243

AGENCY	Property name	LEGAL DESCRIPTIONS
Ministry of Education	Lyall Bay School	1.0570 hectares more or less being Section 133 Evans Bay District. All CFR WNC4/955.
Ministry of Education	Makara Model School	2.2258 hectares more or less, being Lot 1 DP 28745. All GN 755195.
Ministry of Education	Maungaraki School	1.3226 hectares more or less being Part Lot 2 DP 24488. All GN 754544.
Ministry of Education	Miramar Central School	2.2506 hectares more or less being Lot 1 DP 4550. All CFR WNE1/607.
Ministry of Education	Miramar North School	1.4680 hectares more or less being Section 45 Watts Peninsula District. All CFR WNC4/963
Ministry of Education	Miramar South School	1.8149 hectares more or less being Part Section 43 Watts Peninsula District. All GN 785792.1.

AGENCY	Property name	LEGAL DESCRIPTIONS
Ministry of Education	Mt Cook School (Wellington)	 0.0567 hectares more or less being Lots 1 and 2 DP 435. All CFR WN262/238. 0.0150 hectares more or less being Lot 1 DP 5513. All CFR WN289/114. 0.2426 hectares more or less being Part Section 234 Town of Wellington. All GN B517601.1. 0.2065 hectares more or less being Part Sections 234 and 235 Town of Wellington. All Proc 1414. 0.0286 hectares more or less being Part Section 235 Town of Wellington. All CFR WN406/255. 0.0666 hectares more or less being Part Section 236 Town of Wellington. All Proc 4908. 0.0527 hectares more or less being Part Sections 234 and 235 Town of Wellington. All CFR WN340/226. 0.0611 hectares more or less being Part Section 235 Town of Wellington. All Proc 1679. 0.0291 hectares more or less being Part Section 236 Town of Wellington. All Proc 1679. 0.0291 hectares more or less being Part Section 236 Town of Wellington. All CFR WN20/215. 0.0569 hectares more or less being Part Section 236 Town of Wellington. All CFR WN20/215. 0.0569 hectares more or less being Part Section 236 Town of Wellington. All CFR WN20/215. 0.028 hectares more or less being Part Section 236 Town of Wellington. All CFR WN45/56. 0.0228 hectares more or less being Part Section 235 and 236 Town of Wellington. All CFR WN45/56. 0.0228 hectares more or less being Part Section 235 Town of Wellington. All CFR WN45/56. 0.0247 hectares more or less being Lots 1 & 2 DP 7329 and Part Section 235 Town of Wellington. All CFR WN6/42. 0.0547 hectares more or less being Parts Section 236 Town of Wellington. All CFR WN6/42. 0.0547 hectares more or less being Parts Section 236 Town of Wellington. All CFR WN6/42. 0.0547 hectares more or less being Parts Section 236 Town of Wellington.



AGENCY	Property name	LEGAL DESCRIPTIONS
Ministry of Education	Muritai School	 0.0397 hectares more or less being Part Lot 3 DP 1254. All CFR WN316/166. 0.0438 hectares more or less being Lot 2 DP 1254. All CFR WN129/146. 0.0890 hectares more or less being Lot 1 DP 1254 and Lot 45 DP 1256. All CFR WN466/28. 0.0445 hectares more or less being Lot 46 DP 1256. All CFR WN407/88. 0.0445 hectares more or less being Lot 47 DP 1256. All CFR WN367/168. 0.0890 hectares more or less being Lots 48 and 49 DP 1256. All CFR WN142/26. 0.0445 hectares more or less being Lots 48 and 49 DP 1256. All CFR WN142/26. 0.0445 hectares more or less being Lot 50 DP 1256. All CFR WN136/250. 0.0212 hectares more or less being Lot 2 DP 12024. All CFR WN136/250. 0.0874 hectares more or less being Lot 1 DP 12024. All CFR WN479/137. 0.0874 hectares more or less being Lots 13 and 14 DP 1254. All CFR WN436/10. 0.0445 hectares more or less being Lot 39 DP 1256. All CFR WN132/271. 0.0445 hectares more or less being Lot 40 DP 1256. All CFR WN239/149. 0.0480 hectares more or less being Lot 41 DP 1256. All CFR WN239/149. 0.0480 hectares more or less being Lot 44 DP 1256. All CFR WN328/149. 0.0445 hectares more or less being Lot 44 DP 1256. All CFR WN328/149. 0.0445 hectares more or less being Lot 44 DP 1256. All CFR WN328/149. 0.0445 hectares more or less being Lot 44 DP 1256. All CFR WN328/170. 0.0445 hectares more or less being Lot 44 DP 1256. All CFR WN328/170. 0.0445 hectares more or less being Part Lot 43 DP 1256. All CFR WN328/23. 0.0506 hectares more or less being Part Sections 37 and 39 Harbour District. All GN A008958. 0.0506 hectares more or less being Part Sections 37 and 39 Harbour District. All GN A008964.



246

`

AGENCY	Property name	LEGAL DESCRIPTIONS
		0.0506 hectares more or less being Part Sections 37 and 39 Harbour District. All GN 984203. 0.0506 hectares more or less being Part Sections 37 and 39 Harbour District. All GN 976734. 0.3655 hectares more or less being Lot 3 DP 4761. All CFR WN277/87. 0.2023 hectares more or less being Part Sections 37 and 39 Harbour District. All CFR WN120/276.



AGENCY	Property name	LEGAL DESCRIPTIONS
Ministry of Education	Newlands Intermediate	 14.8813 hectares more or less being Part Sections 24 and 38 Paparangi Settlement. All Proc 646530. 1.0789 hectares more or less being Part Section 39 Paparangi Settlement. All GN 706396. 0.0556 hectares more or less being Section 57 Paparangi Settlement. All GN 507525.2.
Ministry of Education	Newtown Kindergarten	0.1198 hectares more or less being Part Town Belt as shown D on SO 3644. All Gazette 1945 pages 969 and 1121.
Ministry of Education	Newtown School	0.8888 hectares more or less being Section 1241 Town of Wellington. All CFR WNC4/967. 0.0230 hectares more or less being Lot 16 DP 728. All GN 211120.1. 0.0230 hectares more or less being Lot 17 DP 728. All GN 363796.1. 0.0233 hectares more or less being Lot 18 DP 728. All GN A021842.
Ministry of Education	Normandale School	1.8448 hectares more or less being Lots 1, 5 and 6 DP 29657. All GN 418477.1.
Ministry of Education	Northland School	0.5569 hectares more or less being Sections 73 and 74 Karori District. All CFR WNC4/962.



AGENCY	Property name	LEGAL DESCRIPTIONS
Ministry of Education	Onslow College	3.5657 hectares more or less being Part Lot 1 DP 15239. All CFR 222212 5.1200 hectares more or less being Lot 2 DP 303169. All CFR 12584
Ministry of Education	Otari School	0.9303 hectares more or less being Parts Lots 1 and 2 DP 3674. Balance GN 5846443.1.
Ministry of Education	Owhiro Bay School	0.0670 hectares more or less being Lot 1 DP 20891. All Proc 558840. 1.1840 hectares more or less being Part Lot 1 DP 8023. Balance CFR WN369/92. 0.5153 hectares more or less being Section 1 SO 25608. All GN 597320.
Ministry of Education	Oxford Crescent School	2.4281 hectares more or less being Part Section 120 Hutt District. All Proc 3914.
Ministry of Education	Petone Central School	0.1906 hectares more or less being Part Section 5 Hutt District. Balance CFR WN100/80.
Ministry of Education	Petone Kindergarten	0.1055 hectares more or less being Lot 2 DP 48396. All GN 277466.1.
Ministry of Education	Pukeatua Primary School (Wainuiomata)	2.2673 hectares more or less being Section 1 SO 23643. All Proc 5673, 0.0202 hectares more or less being Lot 11 DP 21255. All Proc 468823.
Ministry of Education	Randwick School	1.5935 hectares more or less being Part Section 2 Pitt Settlement. Balance CFR WN396/73.



AGENCY	Property name	LEGAL DESCRIPTIONS
Ministry of Education	Raroa Intermediate School	 1.7428 hectares more or less being Lot 2 DP 15239. All GN 467630.1. 1.3086 hectares more or less being Part Subdivision 19B of Section 7 Porirua District. All Proc 3864. 0.6924 hectares more or less being Part Section 6 Porirua District. All Proc 4714.
Ministry of Education	Ridgway School	0.9805 hectares more or less being Section 34 Owhiro District. Ail CFR WND4/1057.
Ministry of Education	Rongotai College	 2.7567 hectares more or less being Parts Section 8 Evans Bay District. All Proc. 515515. 2.7514 hectares more or less being Part Lots 1 and 2 DP 4183. All Proc 3127. 4.1897 hectares more or less being Lots 5 and 6 DP 7634, Lot 9 DP 7728, Lot 1 DP 7738 and Lot 1 DP 8866. All Proc. 439398.
Ministry of Education	Roseneath School	0.5767 hectares more or less being Section 158 Evans Bay District. All CFR WN8B/939.
Ministry of Education	Seatoun School	2.6948 hectares more or less being Section 1 SO 38122 and Section 1 SO 356189. All CFR 332446.
Ministry of Education	Strathmore Park Kindergarten	0.1172 hectares more or less being Lot 9 DP 15452. All Proc 4919.

_



AGENCY	Property name	LEGAL DESCRIPTIONS
Ministry of Education	Strathmore Park School	1.6722 hectares more or less being Part Section 46 Watts Peninsula District. All CFR WN7A/1342
Ministry of Education	Te Aro School	1.0891 hectares more or less being Section 434 and Part Sections 432 and 433 Town of Wellington. Balance GN B492166.2.
Ministry of Education	Te Kura Kaupapa Maori O Nga Mokopuna	0.8398 hectares more or less being Lot 1 DP 352046. All CFR 213487.
Ministry of Education	Te Kura Kaupapa Maori O Te Ara Whanui	3.7870 hectares more or less being Part Subdivisions 5, 6, 7A, 7B1, 8A, 8B, 9A and 9B of Section 16 Hutt District. All CFR WN45C/361.
Ministry of Education	Thomdon S chool	 0.0354 hectares more or less being Lot 1 Plan A/2947. All GN 330502.1. 0.0691 hectares more or less being Lot 11 and Part Lot 13 Deeds Plan 27. All Proc 556428. 0.0744 hectares more or less being Lot 1 DP 4659 and Lot 1 DP 5443. All GN 902102. 0.0349 hectares more or less being Lot 17 Deeds Plan 27. All GN 753861. 0.0349 hectares more or less being Lot 1 DP 5859. All CFR WN294/101. 0.0445 hectares more or less being Part Lot 1 Plan A/648. All GN 843908. 0.0724 hectares more or less being Part Lot 1 Plan A/648. All GN 861. All CFR WN441/283. 0.0543 hectares more or less being Part Lots 11 and 12 DP 861. All GN 960124.1.



. .

- ----

AGENCY	Property name	LEGAL DESCRIPTIONS
Ministry of Education	Wadestown School	1.3284 hectares more or less being Section 16 Kaiwharawhara District. All CFR vWNC4/964.
Ministry of Education	Wainuiomata High School	7.5651 hectares more or less being Lot 91 DP 29623. All GN 790049.
Ministry of Education	Wainuiomata Intermediate School	4.0288 hectares more or less being Lots 28, 29, 30, 31, 32, 33, 34, 35, 36, 37 and 38 DP 21094. All CFR 45705.
Ministry of Education	Wainuiomata School	0.8959 hectares more or less being Part Section 2 Wainuiomata District and Lots 1, 2, 3, 4, 5, 6, 7 and Part Lot 107 DP 13255. Balance GN 090461.1. 0.1012 hectares more or less being Part Section 2 Wainuiomata District. All Proc 872296.
Ministry of Education	Wellington College & Wellington East Girl's College	24.0363 hectares more or less Part Section 1078 Town of Wellington and Part Town Belt. All GN 096525.1. 0.0369 hectares more or less being Part Section 749 Town of Wellington. Gazette 1984 page 5247. 0.0058 hectares more or less being Section 1208 Town of Wellington. Gazette 1985 page 1090. 0.0094 hectares more or less being Part Section 749 Town of Wellington. Gazette 1957 page 2084. 0.0094 hectares more or less being Section 1207 Town of Wellington. Gazette 1958 page 171.



AGENCY	Property name	LEGAL DESCRIPTIONS
Ministry of Education	Wellington Girls' College	 1.3284 hectares more or less being Section 16 Kaiwharawhara District. All CFR WNC4/964. 0.0273 hectares more or less being Part Section 584 Town of Wellington. All Proc 4947. 0.0356 hectares more or less being Lots 1, 2 and 3 DP 6786. All Proc 3803. 0.2795 hectares more or less being Part Section 595 Town of Wellington. All CFR WN287/169. 0.2023 hectares more or less being Part Reserve 2 Town of Wellington. All CFR WN1/205. 0.0840 hectares more or less being Part Lot 1 Plan A/1655. Balance Proc 3545. 0.0964 hectares more or less being Part Lot 1 Plan A/1655. All Proc 3559. 0.0026 hectares more or less being Part Section 595 Town of Wellington. All Gazette 1963 page 295. 0.1037 hectares more or less being Part Reserve 2 Town of Wellington. All Gazette 1963 page 295. 0.1037 hectares more or less being Part Reserve 2 Town of Wellington. All Proc 516721. 0.0961 hectares more or less being Part Reserve 2 Town of Wellington. All Proc 4931. 0.1662 hectares more or less being Part Reserve 2 Town of Wellington. All Proc 4931. 0.1662 hectares more or less being Part Sections 585, 586 and 595 Town of Wellington. All CFR WN401/294. 0.0195 hectares more or less being Lot 1 DP 6748. All GN 769737. 0.0200 hectares more or less being Lot 2 DP 6748. All GN 781992.1. 0.0357 hectares more or less being Lot 9 DP 861. All GN 816120. 0.0486 hectares more or less being Part Lots 1 and 8 DP 861. All GN 843902.



AGENCY	Property name	LEGAL DESCRIPTIONS
		Lots 1, 2 and 8 DP 861. All Proc 5205. 0.0483 hectares more or less being Part Lots 1 and 2 DP 861. All GN 784567. 0.0843 hectares more or less being Closed Road as shown on SO 25534. All Proc 575531. 0.0329 hectares more or less being Lot 1 DP 808. All Proc 5178. 0.1752 hectares more or less being Lot 1 DP 10348, Parts Lot 2 DP 9787, Part Lot 1 Plan A/1202 and Lot 1 DP 9787. All GN 857207. 0.0169 hectares more or less being Part Section 585 Town of Wellington. All Proc 4544. 0.0156 hectares more or less being Lot 1 Deeds Plan 590. All Proc 450145. 0.0112 hectares more or less being Lot 2 Deeds Plan 590. All Proc 5353. 0.0120 hectares more or less being Lot 3 Deeds Plan 590. All Proc 474444. 0.0117 hectares more or less being Lot 4 Deeds Plan 590. All Proc 476855. 0.0118 hectares more or less being Lot 5 Deeds Plan 590. All Proc 479955. 0.0117 hectares more or less being Lot 5 Deeds Plan 590. All Proc 479955.
		0.0115 hectares more or less being Lot 7 Deeds Plan 590. All CFR WN560/79.
Ministry of Education	Wellington High School & Com Ed Centre	0.3467 hectares more or less being Part Section 88 Town of Wellington. Balance Proc 3069. 0.8241 hectares more or less being Sections 86 and 87 Town of Wellington. All Proc 3068. 0.2717 hectares more or less being Section 1232 Town of Wellington. All CFR WN46C/568. 1.7354 hectares more or less being Lot 2

254

 \frown

AGENCY	Property name	LEGAL DESCRIPTIONS
		DP 357528. All CFR 233798.
		0.4395 hectares more or less being Section
		1 SO 36519. All Gaz 1994 p.2705.
		0.0200 hectares more or less being Section 3 SO 35143. All CFR WN44A/219.
		0.0819 hectares more or less being Section
		1 SO 35143. All CFR WN42D/428.
		0.0299 hectares more or less being Section
		1 SO 18142. All CFR WN46B/545.
		0.0244 hectares more or less being Part Lot
	ļ	1 DP 62. All GN 745246.
		0.0331 hectares more or less being Part Lot 1 DP 62. All Proc 4918.
		0.1770 hectares more or less being Lots 2,
		3, 4 and Part Lot 5 DP 62. All Proc 566091.
		0.0601 hectares more or less being Lot 1 DP 10867. All Proc 569534.
		0.1181 hectares more or less being Lot 2
		DP 10867 and Part Lots 5 and 6 DP 62.
		Part GN 712889.
		0.1649 hectares more or less Parts Sections 83 and 84 Town of Wellington. All
		Proc 5739.
		0.0147 hectares more or less being Part
		Section 83 Town of Wellington. All Proc 436214.
		0.0156 hectares more or less being Part
		Section 83 Town of Wellington. All Proc 527449.
		0.0137 hectares more or less being Part
		Section 83 Town of Wellington. All Proc
		530463.
		0.0351 hectares more or less being Part
		Section 83 Town of Wellington. All Proc 461683.
		0.0416 hectares more or less being Part Lot
		1 A/732. Balance Proc 533830.
		0.1019 hectares more or less being Lot 1
		A/303 and Part Section 83 Town of



AGENCY	Property name	LEGAL DESCRIPTIONS
		Wellington. All GN A031065. 0.0284 hectares more or less being Part Section 83 Town of Wellington. All GN 115512.1. 0.0230 hectares more or less being Part Section 83 Ton of Wellington. All GN A024179. 0.1027 hectares more or less being Subdivision 3 of Section 83 Town of Wellington. D.I. 31/753. (Note: Massey University Conservatorium of Music and Marae are located on Lot 2 DP 357528 within this Wellington High School site)
Ministry of Education	West Park School	1.8687 hectares more or less being Part Wiremutaone 8 Subdivision 28. All CFR WN594/55.
Ministry of Education	Wharehoa Kindergarten	0.0490 hectares more or less being Lot 78 DP 51. All CFR WN60/12.
Ministry of Education	Wilford School	2.0007 ha more or less being Part Section 19 Block XIX Wilford Settlement. All Proc 438873.
Ministry of Education	Worser Bay School	0.5013 hectares more or less being Section 44 Watts Peninsula District. All CFR WNC4/960.
New Zealand Defence Force	HMNZS Olphert	0.4047 hectares more or less being Section 90 Town of Wellington.All Gazette 1985 page 4089. 0.0409 hectares more or less being Part Section 89 Town of Wellington.All Gazette 1986 page 3318



AGENCY	Property name	LEGAL DESCRIPTIONS
New Zealand Defence Force	Watts Peninsula	75.8500 hectares approximately being Part Sections 1 and 2 and Parts Section 3 Watts Peninsula District and Part Point Halswell Military Reserve. Balance Proc 55. (Subject to survey)
Ministerial Services	Ministerial residence	0.0563 hectares more or less being Section 9 SO 36509. Part GN B107057.1.
Ministerial Services	Ministerial residence	0.0618 hectares more or less being Lot 3 DP 12272. All GN 406433.1.
Ministerial Services	Ministerial residence	0.0932 hectares more or less being Part Lot 32 DP 2644. All GN 662243.
Ministerial Services	Ministerial residence	0.0520 hectares more or less being Lot 5 DP 10706. All GN 878278.
Archives New Zealand	National Archives	0.5466 hectares, more or less, being section 1257 Town of Wellington. All CFR WN 34D/86.
National Library	National Library	0.5566 hectares, more or less, being Section 2 SO 36509. All CFR WN 39D/608.
OnTrack		4.1765 hectares approximately being Part Lot 1 DP 17895 and Part Lot 1 DP 10550. Balance CFR WN53C/751 excluding the Wellington Railway Station and the Railway Social Hall. Subject to final survey.



.

Massey University First Right of Refusal Properties

AGENCY	Property name	LEGAL DESCRIPTION	ADDRESS
Massey University	Massey University (Wellington campus)	0.0262 hectares more or less being Part Lot 4 Deeds Plan 171. All GN 063136.1.	3 Wallace St - main campus
Massey University		0.0512 hectares more or less being Lots 5 and 6 Deeds Plan 171. All GN 725949.	
Massey University		0.0256 hectares more or less being Lot 8 Deeds Plan 171. All Proc 568913.	
Massey University		0.0323 hectares more or less being Lot 9 Deeds Plan 171. All GN 648966.	
Massey University		0.0293 hectares more or less being Lot 10 Deeds Plan 174. All GN 286992.1.	
Massey University		0.0228 hectares more or less being Part Lots 7 and 8 Deeds Plan 174. All GN 278760.1.	
Massey University		0.0159 hectares more or less being Part Lots 7 and 8 Deeds Plan 174. All GN 054490.1.	
Massey University		0.0147 hectares more or less being Part Lot 9 Deeds Plan 174. All GN 111175.1.	
Massey University		0.0142 hectares more or less being Part Lot 9 Deeds Plan 174. All GN 087426.1.	
Massey University		0.2395 hectares more or less being Part Lots 1 and 3 Deeds Plan 514, Lots 8 and 9 DP 510, Lot 1 DP 5164 and Part Sections 713 and 719 Town of Wellington. All GN 648966.	
Massey University		0.0244 hectares more or less being Lot 23 and Part Lot 22 DP 425. All GN 056663.1.	
Massey University		0.0795 hectares more or less being Lot 1 Plan A/1245 and Lot 2 DP 5164. All GN B018179.1.	
Massey University		0.0493 hectares more or less being Part Section 717 Town of Wellington. All GN 977863.	



AGENCY	Property name	LEGAL DESCRIPTION	ADDRESS
Massey University		0.0149 hectares more or less being Part Section 717 Town of Wellington. All GN 778864.	
Massey University		0.0147 hectares more or less being Part Section 717 Town of Wellington. All GN 783793.	
Massey University		0.0324 hectares more or less being Part Section 717 Town of Wellington. All Gaz 1979 page 3132.	
Massey University		0.2030 hectares more or less being Lots 1, 2 and 3 DP 7912 and Part Section 718 Town of Wellington. All GN 754832.	
Massey University		0.0501 hectares more or less being Part Section 718 Town of Wellington. All GN 857404.	
Massey University		0.0519 hectares more or less being Part Section 718 Town of Wellington. All GN 267327.1.	
Massey University		0.0759 hectares more or less being Part Section 718 Town of Wellington. All GN 779762.	
Massey University		0.0165 hectares more or less being Lot 1 DP 7231. All K 34396.	
Massey University		0.0121 hectares more or less being Lot 1 DP 23939. All GN 053521.1.	
Massey University		0.1105 hectares more or less being Lot 10 DP 566. All GN 779761.	
Massey University		0.2956 hectares more or less being Lots 1 and 2 DP 10867, Lots 1 and 2 DP 6765, Part Lot 11 DP 566 and Lot 7 Deeds Plan 171. All GN 712889.	
Massey University		0.0518 hectares more or less being Lots 3 and 4 DP 6765. All GN 605010.	
Massey University		0.0149 hectares more or less being Lot 1 DP 11564. All GN 053509.1.	
Massey University		0.0224 hectares more or less being Lot 2 DP 11564. All GN 120951.1.	
Massey University		0.0408 hectares more or less being Lot 1 DP 9798. All GN 651867.	



- ---

AGENCY	Property name	LEGAL DESCRIPTION	ADDRESS
Massey University		0.0283 hectares more or less being Lot 2 DP 9798. All GN 617094.	
Massey University	Student Centre and part of Block 5	0.6066 hectares more or less being Section 1 SO 17042. All CFR WN39D/502.	
Massey University	School of Music and Marae	1.7354 hectares more or less being Lot 2 DP 357528. All CFR 233798. Note: This site falls within the Wellington High School site.	
Massey University	main campus	0.0379 hectares more or less being Part Section 713 Town of Wellington. All GN 651065.	
Massey University		0.7026 hectares more or less being Part Sections 691, 710 and 711 Town of Wellington. All Proc 3176.	
Massey University		0.3451 hectares more or less being Section 1443 Town of Wellington.	
Massey University		0.0330 hectares more or less being Part Section 719 Town of Wellington. All GN A014137.	
Massey University	Recreation Centre	0.0795 hectares more or less being Lot 1 Plan A/1245 and Lot 2 DP 5164. All GN B018179.1.	
Massey University		0.0298 hectares more or less being Lot 17 DP 855. All CFR 60 Tasmar WN38B/402.	
Massey University	carparks etc	0.5786 hectares more or less being Lot 6 and Part Lots 1, 2 and 7 DP 1776, Lot 4 DP 25744, Lot 1 DP 50467 and Lot 3 DP 59266. All CFR WN38B/403.	
Massey University	Psychology clinic	0.0702 hectares more or less being Lot 1 and Part Lot 2 DP 25744. All CFR WN38B/404.	24 King St

n de la X

260

 $\overline{}$

_

Victoria University of Wellington First Right of Refusal Properties

AGENCY	Property name	LEGAL DESCRIPTION	ADDRESS
Victoria University of Wellington		0.0476 hectares more or less being Lot 1 DP 20181. All CFR WN794/92.	49 Rawhiti Tce
Victoria University of Wellington	13, 14, 15 and 16 and Part Lots 17 and 18 Block I DP 1105, Lot 2 DP 15212, Lot 2 DP 20181 and Section 1 SO 31390. All CFR		22-50 Kelburn Pde 7 - 11 G lasgow St
Victoria University of Wellington		0.7939 hectares more or less being Lots 7, 8, 9, 10 and 11 and Part Lots 12, 13, 14, 15, 16, 17 and 19 Block II DP 1185 and Lots 1 and 2 DP 6583. All CFR WN38B/255.	65-85 Kelburn Pde 86 - 94 Fairlie Tce
Victoria University of Wellington		0.0632 hectares more or less being Lot 4 Block I DP 1105. All CFR WN144/99.	
Victoria University of Wellington		0.1957 hectares more or less being Lots 2 and 3 and Part Lot 1 Block I DP 1105. All CFR WN38B/257. Pde	
Victoria University of Wellington		0.0660 hectares more or less being Lot 6 and Part Lot 4 Block II DP 1185. All CFR WN6A/170.	84 Fairlie Tce
Victoria University of Wellington		0.2356 hectares more or less being Lot 2 DP 83302. All CFR WN50B/538.	76-78 Fairlie Tce
Victoria University of Wellington		0.4830 hectares more or less being Lots 8, 9, 10, 14 and 15 73 - 85 F Block V DP 1185, Lots 1, 2 and 3 DP 6967 and Lot 2 DP Tce 30686. All CFR WN38B/256. 89 - 93 K	
Victoria University of Wellington		0.3641 hectares more or less being Part Sections 10 Owhiro District. All GN 871060.	1 Holloway Rd
Victoria University of Wellington		0.4515 hectares more or less being Lots 3 and 4 DP 12439 and Lot 1 DP 15665. All CFR WN38B/242.	396-402 The Esplanade, Island Bay - MARINE



AGENCY	Property name	LEGAL DESCRIPTION	ADDRESS
			SCIENCE CENTRE
Victoria University of Wellington		0.0814 hectares more or less being Lot 1 DP 11429. All CFR WN38B/248.	33 Salamanca Rd
Victoria University of Wellington		0.1121 hectares more or less being Lots 8 and 9 DP 6205. All CFR WN38B/247.	43 - 45 Salamanca Rd
Victoria University of Wellington		0.7762 hectares more or less being Lots 19, 20, 24 and 25 DP 6205. All CFR WN19D/916.	1A Gladstone Tce - WEIR HOUSE
Victoria University of Wellington		0.0697 hectares more or less being Lot 9 DP 10742. All CFR WN38B/244.	2 Clermont Tce
Victoria University of Wellington		0.0718 hectares more or less being Lot 10 DP 10742. All CFR WN20A/133.	4 Clermont Tce
Victoria University of Wellington		0.2677 hectares more or less being Lot 17 DP 6205, Lots 1 and 2 DP 8995 and Lots 1 and 2 DP 31820. All CFR WN38B/246.	37 - 47 Everton Tce
Victoria University of Wellington		0.0589 hectares more or less being Lot 2 DP 4255. All CFR WN38B/260.	6 Kelburn Pde
Victoria University of Wellington		0.4049 hectares more or less being Lots 1, 2, 3, 4, 5, 6, 7 and 8 DP 8805. All CFR WN38B/253.	2 - 16 Waiteata Rd
Victoria University of Wellington		0.1635 hectares more or less being Lots 3 and 4 DP 1914 and Lots 1, 2, 3, 4 and 5 DP 2539. All CFR WN38B/262.	28 - 40 Adams Tce
Victoria University of Wellington		0.3391 hectares more or less being Lots 31, 32, 33, 36, 37 and 38 and Part Lots 34 and 35 DP 827. All CFR WN38B/263.	53 - 69 Fairlie Tce
Victoria University of Wellington		0.0397 hectares more or less being Lot 30 DP 827. All CFR WN532/134.	71 Fairlie Tce - CRECHE
Victoria University of Wellington		0.1888 hectares more or less being Lots 6, 7, 8, 9, 10, 11 and 14 DP 2847. All CFR WN38B/259.	2 - 16 Landcross St 51 Fairlie Tce



AGENCY	Property name	LEGAL DESCRIPTION	ADDRESS
Victoria University of Wellington		0.0489 hectares more or less being Lot 23 DP 2847. All CFR WN305/129.	5 Landcross St
Victoria University of Wellington		0.3513 hectares more or less being Lots 18, 19, 20, 21, 22, 24 and 25 DP 2847. All CFR WN38B/261.	1-3, 7-15 Landcross St

Wellington Institute of Technology First Right of Refusal Properties

AGENCY	Property name	LEGAL DESCRIPTION	ADDRESS
Wellington Institute of Technology		0.4279 hectares more or less being Lots 1, 2, 3, 4, 5, 6, 7 and 8 DP 14552. All CFR WN38B/588.	10 Udy Street
Wellington Institute of Technology		0.0566 hectares more or less being Lot 5 DP 8102. All CFR WN40A/552.	9 Kensington Avenue
Wellington Institute of Technology		0.6526 hectares more or less being Section 1 SO 24800 and Lots 8, 10, 12, 13, 14 and 15 DP 8102. All CFR WN40A/551.	11 Kensington Avenue
Wellington Institute of Technology		0.1100 hectares more or less being Lots 6 and 7 DP 8102. All CFR WN40A/553.	11 Kensington Avenue
Wellington Institute of Technology		0.0458 hectares more or less being Lot 16 DP 8102. All CFR WN404/112.	11 Kensington Avenue
Wellington Institute of Technology		0.0493 hectares more or less being Lot 17 DP 8102. All CFR Avenue	
Wellington Institute of Technology		0.0595 hectares more or less being Lot 11 DP 8102. All CFR Avenue Avenue	
Wellington Institute of Technology		0.0579 hectares more or less being Lot 9 DP 8102. All CFR 11 Ke WN38B/836. Aven	
Wellington Institute of Technology		0.0494 hectares more or less being Lot 18 DP 8102. All CFR WN38B/837.	11 Kensington Avenue
Wellington Institute of Technology		0.0636 hectares more or less being Lot 50 DP 8102. All GN 318801.1.	24 Kensington Avenue



AGENCY	Property name	LEGAL DESCRIPTION	ADDRESS
Wellington Institute of Technology		0.0636 hectares more or less being Lot 51 DP 8102. All CFR WN407/297.	26 Kensington Avenue
Wellington Institute of Technology		0.0757 hectares more or less being Lot 52 DP 8102. All CFR Avenue	
Wellington Institute of Technology		0.0496 hectares more or less being Lot 19 DP 8102. All CFR WN40B/355.	37 Kensington Avenue
Wellington Institute of Technology		0.2073 hectares more or less being Part Lots 141, 142 and 143 DP 1232. Part Proc 3912.	9-A Elizabeth Street
Wellington Institute of Technology		0.1013 hectares more or less being Part Lot 141 DP 1232. All GN 782006.1.	9-A Elizabeth Street
Wellington Institute of Technology		0.0774 hectares more or less being Part Lot 142 DP 1232. All GN 782006.2.	9-A Elizabeth Street
Wellington Institute of Technology		0.0772 hectares more or less being Part Lot 143 DP 1232. All CFR 65530.	13 Elizabeth Street
Wellington Institute of Technology		0.0364 hectares more or less being Lot 144 DP 1232. All CFR 15 Elizabeth 65529. Street	
Wellington Institute of Technology		0.1069 hectares more or less being Lot 1 LT 84961. Part CFR WN45C/361.	27 Wakefield Street
Wellington Institute of Technology		0.2698 hectares more or less being Lot 2 DP 53584. All CFR WN38B/589.	27 Wakefield Street
Wellington Institute of Technology		0.1138 hectares more or less being Section 1 SO 28336. All CFR WN38B/590.	126 - 130 Jackson Street

Te Papa Right of First Refusal Properties

AGENCY	Property name	LEGAL DESCRIPTION	ADDRESS
Museum of New Zealand Te Papa Tongarewa	Te Papa building	2.3019 hectares, more or less, being Lot 1 DP 82018, excluding 0.12087 hectares, approximately, as shown hatched on Architectural Plan A() 1015, in Part 6 of the documents schedule. Part CFR WN48D/123.	35 - 55 Cable Street Wellington
Museum of New Zealand Te Papa Tongarewa	Off site natural environment and conservations departments	0.2357 hectares more or less being Lot 1 DP 61434. All CFR WN35C/772.	169 Tory Street Wellington
Museum of New Zealand Te Papa Tongarewa	Off site natural environment and conservations departments	0.5105 hectares more or less being Section 1397 Town of Wellington. All CFR WN28B/344.	175 - 179 Tory Street Wellington

5

State Owned Enterprises: Right of First Refusal Properties

AGENCY	Property name	LEGAL DESCRIPTION	ADDRESS
New Zealand Post	Te Puni Mail Centre	2.2748 hectares more or less being Lot 2 DP 83751. All CFR WN50D/656.	47 The Esplanade, Petone
New Zealand Post	Kilbirnie Post Office	0.2095 hectares more or less being Section 1 SO 35535. All CFR WN34A/180.	62 Bay Road, Kilbirnie, Wellington
New Zealand Post	Manners St Post Office	0.1068 hectares more or less being Section 1 SO 35946. All CFR WN35D/194.	47 Manners Street, Wellington
Transpower New Zealand Ltd		0.2132 hectares more or less being Section 1 SO 25805. All CFR WN33B/960.	Cobham Drive, Wellington
Transpower New Zealand Ltd		0.7110 hectares more or less being Lots 21, 22, 23, 24, 25, 26 and 27 DP 8231. All CFR WN33D/865.	138 - 150 Gracefield Road, Lower Hutt
Transpower New Zealand Ltd		0.3075 hectares more or less being Part Lot 10 DP 10508 and Sections 1 and 2 SO 25047. All CFR WN 38A/542.	102 Nairn Street, Brooklyn, Wellington
Transpower New Zealand Ltd		0.0751 hectares more or less being Lot 22 DP 32081. All CFR WN38D/489.	8 Admiralty Street, Chartwell, Wellington
Transpower New Zealand Ltd		0.0812 hectares more or less being Lot 60 DP 32081. All CFR WN38D/490.	7 Admiralty Street, Chartwell, Wellington
Transpower New Zealand Ltd		0.0713 hectares more or less being Lot 61 DP 32081. All CFR WN38D/491.	5 Admiralty Street, Chartwell, Wellington
Transpower New Zealand Ltd		0.0572 hectares more or less being Lot 81 DP 32081. All CFR WN38D/492.	6 Admiralty Street, Chartwell, Wellington
Transpower New Zealand Ltd		0.0440 hectares more or less being Lot 64 DP 32081. All CFR WN38D/493.	10 Admiralty Street, Chartwell, Wellington
Transpower New Zealand Ltd		0.0529 hectares more or less being Lot 79 DP 32081. All CFR WN51D/912.	13 Admiralty Street, Chartwell, Wellington



Capital and Coast District Health Board Properties

AGENCY	Property name	LEGAL DESCRIPTION
Capital and Coast District Health Board	Main Campus bounded by Riddiford St, Mein St, Te Hopai Home, Govt. House, Hospital Rd & Adelaide Rd (excluding shops fronting Adelaide Rd/John St/ Ridiford St intersections)	0.0063 hectares more or less being Part Lot 2 DP 683. All CFR WN119/281.
		0.0324 hectares more or less being Lot 5 DP 869. All CFR WN120/180.
		0.0324 hectares more or less being Lot 9 DP 869. All CFR WN123/259.
		0.0324 hectares more or less being Lot 3 DP 869. All CFR WN126/293.
		0.0324 hectares more or less being Lot 14 and Part Lot 13 DP 869. All CFR WN132/102.
		0.0324 hectares more or less being Lot 4 DP 869. All CFR WN133/196.
		0.0010 hectares more or less being Part Section 766 Town of Wellington. All CFR WN138/16.
		0.0331 hectares more or less being Part Section 768 Town of Wellington. All CFR WN151/127.
		0.0197 hectares more or less being Part Lot 2 DP 683. All CFR WN158/185.
		0.0195 hectares more or less being Part Section 767 Town of Wellington. All CFR WN162/194.



AGENCY	Property name	LEGAL DESCRIPTION
		0.0255 hectares more or less being Part Lot 7 DP 683. All CFR WN167/224.
		0.0255 hectares more or less being Part Lot 7 DP 683. All CFR WN167/225.
		0.0255 hectares more or less being Part Lot 7 DP 683. All CFR WN167/226.
		0.1020 hectares more or less being Lot 1 DP 45654. All CFR WN17A/632.
		0.8496 hectares more or less being Part Sections 761, 762 and 763 Town of Wellington. All CFR WN182/297.
		0.0687 hectares more or less being Section 1400 Town of Wellington. All CFR WN27C/801.
		0.0282 hectares more or less being Section 1401 Town of Wellington. All CFR WN27C/802.
		0.0250 hectares more or less being Lot 1 DP 5735. All CFR WN293/14.
		0.0147 hectares more or less being Lots 2 and 9 DP 6013. Balance CFR WN300/55.
		0.0152 hectares more or less being Lot 7 DP 6013. Balance CFR WN300/57.
		0.0144 hectares more or less being Lots 6 and 13 DP 6013. Balance CFR WN318/38.
		0.0298 hectares more or less being Lot 2 DP 5735. All CFR WN326/246.

AGENCY	Property name	LEGAL DESCRIPTION
	алу _{н 4} на да на с	0.3657 hectares more or less being Lot 2 DP 7238. All CFR WN328/177.
		0.0622 hectares more or less being Lot 1 DP 7238. All CFR WN328/178.
		0.0516 hectares more or less being Lot 10 DP 362. All CFR WN347/260.
		0.2471 hectares more or less being Lot 4 Deeds Plan 362 and Part Section 769 Town of Wellington. All CFR WN347/261.
		0.0357 hectares more or less being Lot 8 Deeds Plan 362. All CFR WN347/262.
		0.0357 hectares more or less being Lot 1 Deeds Plan 362. All CFR WN347/263.
		0.0357 hectares more or less being Lot 5 Deeds Plan 362. All CFR WN347/264.
		0.0357 hectares more or less being Lot 3 Deeds Plan 362. All CFR WN347/265.
		0.0357 hectares more or less being Lot 6 Deeds Plan 362. All CFR WN347/266.
		0.0357 hectares more or less being Lot 2 Deeds Plan 362. All CFR WN347/267.
		0.0357 hectares more or less being Lot 7 Deeds Plan 362. All CFR WN347/268.
		0.0356 hectares more or less being Lot 1 DP 7493. All CFR WN358/98.



AGENCY	Property name	LEGAL DESCRIPTION
		0.0132 hectares more or less being Part Lot 1 DP 6013. All CFR WN38D/602.
		0.0145 hectares more or less being Lots 3 and 10 DP 6013. All CFR WN395/226.
		0.0164 hectares more or less being Lot 2 DP 6851. All CFR WN408/121.
		0.2974 hectares more or less being Part Section 766 Town of Wellington. All CFR WN45C/359.
	·	5.4301 hectares more or less being Part Hospital Reserve and Sections 1 and 4 SO 19605. All CFR WN474/9.
		0.2404 hectares more or less being Lots 2, 3, 4, 5, 6, 7, 8, 9, 10, 11, 12 and 13 and Part Lot 1 DP 1846. All CFR WN54D/958.
		0.0069 hectares more or less being Section 1362 Town of Wellington. All CFR WN56A/679.
		0.0304 hectares more or less being Part Lot 1 DP 683. All CFR WN75/150.
		0.0417 hectares more or less being Lot 5 DP 683. All CFR WN75/151.
	· · · · · · · · · · · · · · · · · · ·	0.0405 hectares more or less being Lot 6 DP 683. All CFR WN75/284.
		0.0303 hectares more or less being Part Lots 4 and 5 DP 6013. All CFR WN750/69.



AGENCY	Property name	LEGAL DESCRIPTION		
		0.0130 hectares more or less being Lots 8, 9, 10, 11, 12 and 13 and Part Lots 1, 2, 3, 4, 5, 6 and 7 DP 6013. All CFR WN750/70.		
		0.0159 hectares more or less being Lot 1 DP 6851. All CFR WN776/86.		
		0.0324 hectares more or less being Lot 11 DP 869. All CFR WN92/268.		
		0.0324 hectares more or less being Lot 12 DP 869. All CFR WN92/269.		
		0.0324 hectares more or less being Lot 6 DP 869. All CFR WN93/166.		
		0.0324 hectares more or less being Lot 10 DP 869. All CFR WN93/169.		
		0.0314 hectares more or less being Parts Lot 13 DP 869. All CFR WN93/257.		
···		0.0324 hectares more or less being Lot 1 DP 869. All CFR WN95/68.		
		0.0324 hectares more or less being Lot 7 DP 869. All CFR WN96/254.		
		0.0319 hectares more or less being Lot 8 DP 869. All CFR WN98/28.		
Capital and Coast District Health Board	Part main campus (within above boundaries)	0.4300 hectares more or less being Lot 8 DP 85556. All CFR WN53B/680.		
Capital and Coast District Health Board	Margaret Stewart House (within above boundaries)	0.2297 hectares more or less being Lot 9 DP 85556. All CFR WN53B/681.		

...



AGENCY	Property name	LEGAL DESCRIPTION
Capital and Coast District Health Board	Gas de-compression site (within above boundaries)	0.0036 hectares more or less being Lot 1 DP 18430. All CFR WN700/86.
Capital and Coast District Health Board	Egress from main Hospital carpark and access to Te Hopai Home and rear of Government House (within above boundaries)	0.4771 hectares more or less being Part Section 1343 Town of Wellington. All CFR WN54D/564.
Capital and Coast District Health Board	Auxilliary carpark off Hospital Rd (within above boundaries)	0.2647 hectares more or less being Part Sections 1 and 2 SO 36424. All CFR 155004.
Capital and Coast District Health Board	Diabetes Clinic (within above boundaries)	0.0520 hectares more or less being Lot 11 DP 85556. All CFR WN53B/683.
Capital and Coast District Health Board	Blood Centre Building (within above boundaries)	0.3653 hectares more or less being Lot 10 DP 85556. All CFR WN53B/682.
Capital and Coast District Health Board	Opposite main campus in Mein St	0.2300 hectares more or less being Lot 1 DP 48227. All CFR WN19A/402.
Capital and Coast District Health Board	Opposite main campus in Mein St	0.0286 hectares more or less being Lot 1 Plan A/1595. All CFR WN127/122.
Capital and Coast District Health Board	Opposite main campus in Mein St	0.0476 hectares more or less being Lot 1 Plan A/1610. All CFR WN127/131.
Capital and Coast District Health Board	Opposite main campus in Mein St	0.0296 hectares more or less being Part Section 789 Town of Wellington. All CFR WN403/56.
Capital and Coast District Health Board	Ewart Hospital	0.5506 hectares more or less being Lot 1 DP 316137. All CFR 63100.
Capital and Coast District Health Board	Old Parkview Clinic and Creches	0.5001 hectares more or less being Lot 2 DP 316137. All CFR 63101.



- -

<u>,</u>

NIWA Properties

AGENCY	Property name	LEGAL DESCRIPTION	ADDRESS
National Institute of Water and Atmospheric Research (NIWA)	Alan Building	1.3206 hectares more or less being Section 1 SO 34240. All CFR WN42A/164.	301 Evans Bay Parade, Greta Point, Wellington
National Institute of Water and Atmospheric Research (NIWA)	Brodie Building	1.0213 hectares more or less being Section 2 SO 34240. All CFR WN46C/852.	303 Evans Bay Parade, Greta Point, Wellington

Housing New Zealand Corporation Properties: Right of First Refusal Properties

AGENCY	LEGAL DESCRIPTION	TITLE	ADDRESS	Property ID
Housing NZ	LOT 9 DP 86352	54A/389		1218210
Corp			WOBURN	
Housing NZ	LOT 1 DP 86352	54A/381		1217680
Corp			WOBURN	
Housing NZ	LOT 7 DP 13231	512/194		2786870
Corp			LOWER HUTT	
Housing NZ	LOT 7 DP 13231	512/194		2786890
Corp			LOWER HUTT	
Housing NZ	LOT 7 DP 13231	512/194		2786900
Corp			LOWER HUTT	
Housing NZ	LOT 7 DP 13231	512/194		2786830
Corp			LOWER HUTT	
Housing NZ	LOT 7 DP 13231	512/194		2786850
Corp			LOWER HUTT	
Housing NZ	LOT 7 DP 13231	512/194		2786860
Corp			LOWER HUTT	
Housing NZ	LOT 7 DP 13231	512/194		2786880
Corp			LOWER HUTT	
Housing NZ	LOT 7 DP 13231	512/194		2786910
Corp			LOWER HUTT	
Housing NZ	LOT 7 DP 13231	512/194		2786820
Corp			LOWER HUTT	
Housing NZ	LOT 7 DP 13231	512/194		2786840
Corp			LOWER HUTT	
Housing NZ	LOT 7 DP 13231	512/194		2786920
Corp			LOWER HUTT	
Housing NZ	LOT 17 DP 86352	54A/397		1218280
Corp			WOBURN	
Housing NZ	LOT 16 DP 86352	54A/396		1218290
Corp			WOBURN	

AGENCY	LEGAL DESCRIPTION	TITLE	ADDRESS	Property ID
Housing NZ	LOT 15 DP 86352	54A/395		1218300
Corp			WOBURN	
Housing NZ	LOT 12 DP 86352	54A/392		1218140
Corp			WOBURN	
Housing NZ	LOT 13 DP 86352	54A/393		1218160
Corp			WOBURN	
Housing NZ	LOT 11 DP 86352	54A/391		1218170
Corp			WOBURN	
Housing NZ	LOT 8 DP 86352	54A/388		1218190
Corp			WOBURN	
Housing NZ	LOT 7 DP 86352	54A/387		1217590
Corp			WOBURN	
Housing NZ	LOT 6 DP 86352	54A/386		1217620
Corp			WOBURN	
Housing NZ	LOT 5 DP 86352	54A/385		1217640
Corp			WOBURN	
Housing NZ	LOT 3 DP 86352	54A/383		1217670
Corp			WOBURN	
Housing NZ	LOT 2 DP 86352	54A/382		1217690
Corp			WOBURN	
Housing NZ	LOT 4 DP 86352	54A/384		1217700
Corp			WOBURN	
Housing NZ	LOT 10 DP 86352	54A/390		1218130
Corp			WOBURN	
Housing NZ	LOT 14 DP 86352	54A/394		1218150
Corp			WOBURN	
Housing NZ	LOT 4 DP 90671	58C/161		2957730
Corp			LOWER HUTT	
Housing NZ	LOT 1 DP 90671	58C/158		2957700
Corp		1	LOWER HUTT	
Housing NZ	LOT 2 DP 90671	58C/159		2957710
Corp			LOWER HUTT	
Housing NZ	LOT 2 DP 85420	53B/258		2955730
Corp		000,200	LOWER HUTT	2000700



275

AGENCY	LEGAL DESCRIPTION	TITLE	ADDRESS	Property ID
Housing NZ	LOT 10 DP 15421	755/58		2803640
Corp			LOWER HUTT	
Housing NZ	LOT 1 DP 85871	53C/656		2801760
Corp			LOWER HUTT	
Housing NZ	LOT 2 DP 85910	53C/757		2797060
Corp			LOWER HUTT	
Housing NZ	LOT 4 DP 88350	55D/386		2796930
Corp			LOWER HUTT	
Housing NZ	LOT 5 DP 88350	55D/387		2796940
Corp			LOWER HUTT	
Housing NZ	LOT 7 DP 88350	55D/389		2796960
Corp			LOWER HUTT	
Housing NZ	LOT 1 DP 88350	55D/383		2796970
Corp			LOWER HUTT	
Housing NZ	LOT 1 DP 88350	55D/383		2797000
Corp			LOWER HUTT	
Housing NZ	LOT 1 DP 88350	55D/383		2797010
Corp			LOWER HUTT	
Housing NZ	LOT 2 DP 88350	55D/384		2797030
Corp			LOWER HUTT	
Housing NZ	LOT 1 DP 85910	53C/756		2797040
Corp			LOWER HUTT	
Housing NZ	LOT 3 DP 88350	55D/385		2796920
Corp			LOWER HUTT	
Housing NZ	LOT 159 DP 15345	47D/960		2653020
Corp		_	LOWER HUTT	
Housing NZ	LOT 184 DP 15345	F4/221		2646600
Corp			LOWER HUTT	
Housing NZ	LOT 189 DP 15345	48C/172		2646650
Corp			LOWER HUTT	
Housing NZ	LOT 151 DP 15344	47D/953		2646370
Corp			LOWER HUTT	
Housing NZ	LOT 2 DP 85313	53A/981		2573690
Corp			LOWER HUTT	

AGENCY	LEGAL DESCRIPTION	TITLE RE F	ADDRESS	Property ID
Housing NZ	LOT 1 DP 85584	53B/495		2571920
Corp			LOWER HUTT	
Housing NZ	LOT 2 DP 21748	47D/951		2569440
Corp			LOWER HUTT	
Housing NZ	LOT 2 DP 84573	52A/843		2563440
Corp			LOWER HUTT	
Housing NZ	LOT 2 DP 85065	53A/241		2563480
Corp			LOWER HUTT	
Housing NZ	LOT 1 DP 85197	53A/685		2560280
Corp			LOWER HUTT	
Housing NZ	LOT 1 DP 72496	40A/408		2558530
Corp			LOWER HUTT	
Housing NZ	LOT 2 DP 84986	53A/343		2558710
Corp			LOWER HUTT	
Housing NZ	LOT 1 DP 84573	52A/842		2563430
Corp			LOWER HUTT	
Housing NZ	LOT 1 DP 84986	53A/342		2558700
Corp			LOWER HUTT	
Housing NZ	LOT 1 DP 85420	53B/257		2955140
Corp			LOWER HUTT	
Housing NZ	LOT 3 DP 85584	53B/644		1179810
Corp			LOWER HUTT	
Housing NZ	LOT 3 DP 85197	53A/687		1173640
Corp			LOWER HUTT	
Housing NZ	LOT 2 DP 83801	50D/769		3584200
Corp			LOWER HUTT	
Housing NZ	LOT 4 DP 84573	52A/845		1179900
Corp			LOWER HUTT	
Housing NZ	LOT 2 DP 85419	53B/256		3584180
Corp			LOWER HUTT	
Housing NZ	LOT 3 DP 90671	58C/160		2957720
Corp			LOWER HUTT	
Housing NZ	LOT 2 DP 85871	53C/657		2801770
Corp			LOWER HUTT	

--- -- -

AGENCY	LEGAL DESCRIPTION	TITLE	ADDRESS	Property ID
Housing NZ	LOT 6 DP 88350	55D/388		2796950
Corp			LOWER HUTT	
Housing NZ	LOT 1 DP 88350	55D/383		2796980
Corp			LOWER HUTT	
Housing NZ	LOT 1 DP 88350	55D/383		2797020
Corp			LOWER HUTT	
Housing NZ	LOT 2 DP 85910	53C/757		2797050
Corp			LOWER HUTT	
Housing NZ	LOT 190 DP 15345	48C/929		2646660
Corp			LOWER HUTT	
Housing NZ	LOT 162 DP 15345	47D/959		2646400
Corp			LOWER HUTT	
Housing NZ	LOT 179 DP 15345	48C/928		2646550
Corp			LOWER HUTT	
Housing NZ	LOT 1 DP 85313	53A/980		2573700
Corp			LOWER HUTT	
Housing NZ	LOT 2 DP 25111	27C/39		2569380
Corp			LOWER HUTT	
Housing NZ	LOT 2 DP 84828	52B/557		2556590
Corp			LOWER HUTT	
Housing NZ	LOT 1 DP 85419	53B/255		2552220
Corp			LOWER HUTT	
Housing NZ	LOT 2 DP 85197	53A/686		2560270
Corp			LOWER HUTT	
Housing NZ	LOT 1 DP 85065	53A/240		2563490
Corp			LOWER HUTT	
Housing NZ	LOT 166 DP 15345	51D/431		2646450
Corp			LOWER HUTT	
Housing NZ	LOT 1 DP 88350	55D/383		2796990
Corp			LOWER HUTT	
Housing NZ	LOT 2 DP 85910	53C/757		2797070
Corp			LOWER HUTT	
Housing NZ	LOT 5 DP 90671	58C/162		2957740
Corp			LOWER HUTT	

- - - -----



278

- - · ·

AGENCY	LEGAL DESCRIPTION	TITLE	ADD RESS	Property ID
Housing NZ	LOT 156 DP 15345	25D/739		2118690
Corp			LOWER HUTT	
Housing NZ	LOT 1 DP 15373	46C/344		2560220
Corp			LOWER HUTT	
Housing NZ	LOT 4 DP 85197	53A/688		1173620
Corp			LOWER HUTT	
Housing NZ	LOT 1 DP 349860	204065		2955530
Corp			LOWER HUTT	
Housing NZ	LOT 2 DP 349860	204066		2955540
Corp			LOWER HUTT	
Housing NZ	LOT 5 DP 349860	204069		2955570
Corp			LOWER HUTT	
Housing NZ	LOT 3 DP 87721	55A/875		2800090
Corp			LOWER HUTT	
Housing NZ	LOT 5 DP 87721	55A/877		2800110
Corp			LOWER HUTT	1
Housing NZ	LOT 7 DP 87721	55A/879		2800130
Corp			LOWER HUTT	
Housing NZ	LOT 8 DP 87721	55A/880		2800140
Corp			LOWER HUTT	
Housing NZ	PART LOT 2 DP 23719	50C/479		2732900
Corp			LOWER HUTT	
Housing NZ	PART LOT 2 DP 23719	50C/479		2732920
Corp			LOWER HUTT	
Housing NZ	PART LOT 2 DP 23719	50C/479		2732950
Corp			LOWER HUTT	
Housing NZ	PART LOT 2 DP 23719	50C/479		2732970
Corp			LOWER HUTT	
Housing NZ	PART LOT 2 DP 23719	50C/479		2732980
Corp			LOWER HUTT	2. 32000
Housing NZ	PART LOT 2 DP 23719	50C/479		2732790
Corp			LOWER HUTT	2.32.30
Housing NZ	PART LOT 2 DP 23719	50C/479		2732800
Corp			LOWER HUTT	2102000



279

,

AGENCY	LEGAL DESCRIPTION	TITLE	ADDRESS	Property ID
Housing NZ	PART LOT 2 DP 23719	50C/479		2732810
Corp			LOWER HUTT	
Housing NZ	PART LOT 2 DP 23719	50C/479		2732830
Corp		•	LOWER HUTT	
Housing NZ	PART LOT 2 DP 23719	50C/479		2732860
Corp			LOWER HUTT	
Housing NZ	PART LOT 2 DP 23719	50C/479		2732880
Corp			LOWER HUTT	
Housing NZ	PART LOT 2 DP 23719	50C/479		2732890
Corp			LOWER HUTT	
Housing NZ	PART LOT 2 DP 23719	50C/479		2732640
Corp			LOWER HUTT	
Housing NZ	PART LOT 2 DP 23719	50C/479		2732670
Corp			LOWER HUTT	
Housing NZ	PART LOT 2 DP 23719	50C/479		2732690
Corp			LOWER HUTT	
Housing NZ	PART LOT 2 DP 23719	50C/479		2732710
Corp			LOWER HUTT	
Housing NZ	PART LOT 2 DP 23719	50C/479		2732720
Corp			LOWER HUTT	
Housing NZ	PART LOT 2 DP 23719	50C/479	· · · · · · · · · · · · · · · · · · ·	2732740
Corp			LOWER HUTT	
Housing NZ	PART LOT 2 DP 23719	50C/479		2732770
Corp			LOWER HUTT	
Housing NZ	PART LOT 2 DP 23719	50C/479		2732630
Corp			LOWER HUTT	
Housing NZ	LOT 76 DP 15344	47D/963		2677420
Corp			LOWER HUTT	
Housing NZ	LOT 4 DP 84787	52 B /448		2655600
Corp			LOWER HUTT	
Housing NZ	LOT 134 DP 15344	47D/964		2655640
Corp			LOWER HUTT	
Housing NZ	LOT 144 DP 15344	47D/965		2655680
Corp			LOWER HUTT	



. . . .

280

-

AGENCY	LEGAL DESCRIPTION	TITLE REF	ADDRESS	Property ID
Housing NZ Corp	LOT 4 DP 83833	50D/961	LOWER HUTT	2655430
Housing NZ Corp	LOT 139 DP 15344	47D/272	LOWER HUTT	2652970
Housing NZ Corp	LOT 14 DP 15344	50A/354	LOWER HUTT	2648330
Housing NZ Corp	LOT 2 DP 22684	47D/968	LOWER HUTT	2646940
Housing NZ Corp	LOT 50 DP 15344	47D/967	LOWER HUTT	2645900
Housing NZ Corp	LOT 1 DP 84551	52A/809	LOWER HUTT	2646000
Housing NZ Corp	LOT 228 DP 15785	50C/554	LOWER HUTT	2628730
Housing NZ Corp	LOT 227 DP 15785	50C/553	LOWER HUTT	2628790
Housing NZ Corp	LOT 2 DP 85637	53B/897	LOWER HUTT	2573570
Housing NZ Corp	LOT 1 DP 85650	53B/940	LOWER HUTT	2573590
Housing NZ Corp	LOT 1 DP 84391	52A/322	LOWER HUTT	2573670
Housing NZ Corp	LOT 23 DP 16046	51A/872	LOWER HUTT	2567740
Housing NZ Corp	SECTION 26 BLOCK XL HUTT VALLEY SETTLEMENT	50A/36	LOWER HUTT	2552400
Housing NZ Corp	LOT 2 DP 85570	53B/836	LOWER HUTT	2552260
Housing NZ Corp	LOT 1 DP 87498	55A/388	LOWER HUTT	2551700
Housing NZ Corp	SECTION 21 BLOCK XLIII HUTT VALLEY SETTLEMENT	50A/33	LOWER HUTT	2551770
Housing NZ Corp	SECTION 24 BLOCK XLII HUTT VALLEY SETTLEMENT	50A/35	LOWER HUTT	2551600

(F

AGENCY	LEGAL DESCRIPTION	TITLE	ADDRESS	Property ID
Housing NZ	LOT 1 DP 85570	53B/835		3574180
Corp	_		LOWER HUTT	
Housing NZ	LOT 219 DP 15785	F4/220		2628820
Corp			LOWER HUTT	
Housing NZ	LOT 2 DP 85198	53A/690		2652930
Corp			LOWER HUTT	
Housing NZ	LOT 4 DP 349860	204068		2955560
Corp			LOWER HUTT	
Housing NZ	LOT 3 DP 85637	53B/898		1181310
Corp			LOWER HUTT	
Housing NZ	LOT 3 DP 84756	52B/384		1175050
Corp			LOWER HUTT	
Housing NZ	LOT 3 DP 83833	50D/960		2151010
Corp			LOWER HUTT	
Housing NZ	LOT 2 DP 85605	53B/838		3571050
Corp			LOWER HUTT	
Housing NZ	LOT 2 DP 84787	52B/446		1708430
Corp			LOWER HUTT	
Housing NZ	LOT 2 DP 85582	53B/459		2125270
Corp			LOWER HUTT	
Housing NZ	LOT 3 DP 349860	204067		2955550
Corp			LOWER HUTT	
Housing NZ	LOT 1 DP 87721	55A/873		2800070
Corp			LOWER HUTT	
Housing NZ	LOTS 4 AND 11 DP 87721	55A/876		2800100
Corp			LOWER HUTT	
Housing NZ	LOT 6 DP 87721	55A/878		2800120
Corp			LOWER HUTT	
Housing NZ	PART LOT 2 DP 23719	50C/479		2732910
Corp			LOWER HUTT	
Housing NZ	PART LOT 2 DP 23719	50C/479		2732940
Corp			LOWER HUTT	
Housing NZ	PART LOT 2 DP 23719	50C/479		2732960
Corp			LOWER HUTT	2.02000



 $\overline{}$

AGENCY	LEGAL DESCRIPTION	TITLE REF	ADDRESS	Property ID
Housing NZ	PART LOT 2 DP 23719	50C/479		2732700
Corp			LOWER HUTT	
Housing NZ	PART LOT 2 DP 23719	50C/479		2732730
Corp			LOWER HUTT	
Housing NZ	PART LOT 2 DP 23719	50C/479		2732760
Corp			LOWER HUTT	
Housing NZ	PART LOT 2 DP 23719	50C/479		2732780
Corp			LOWER HUTT	
Housing NZ	PART LOT 2 DP 23719	50C/479		2732820
Corp			LOWER HUTT	
Housing NZ	PART LOT 2 DP 23719	50C/479		2732850
Corp			LOWER HUTT	
Housing NZ	PART LOT 2 DP 23719	50C/479		2732870
Corp			LOWER HUTT	
Housing NZ	PART LOT 2 DP 23719	50C/479		2732650
Corp			LOWER HUTT	
Housing NZ	PART LOT 2 DP 23719	50C/479		2732680
Corp			LOWER HUTT	
Housing NZ	LOT 145 DP 15344	45C/606		2655690
Corp			LOWER HUTT	
Housing NZ	LOT 18 DP 15344	47D/949		2648380
Corp			LOWER HUTT	
Housing NZ	LOT 68 DP 15344	51D/249		2645950
Corp			LOWER HUTT	
Housing NZ	LOT 1 DP 85637	53B/896		2573580
Corp			LOWER HUTT	
Housing NZ	LOT 2 DP 84391	52A/323		2573660
Corp			LOWER HUTT	
Housing NZ	LOT 1 DP 85605	53B/837		2552310
Corp			LOWER HUTT	
Housing NZ	LOT 1 DP 85582	53B/458		2552390
Corp			LOWER HUTT	
Housing NZ	SECTION 23 BLOCK XLIII HUTT	50A/34		2551750
Corp	VALLEY SETTLEMENT		LOWER HUTT	
		L		

A.

AGENCY	LEGAL DESCRIPTION	TITLE REF	ADDRESS	Property ID
Housing NZ Corp	LOT 1 DP 85198	53A/689	LOWER HUTT	2652920
Housing NZ Corp	PART LOT 2 DP 23719	50C/479	LOWER HUTT	2732660
Housing NZ Corp	PART LOT 2 DP 23719	50C/479	LOWER HUTT	2732750
Housing NZ Corp	PART LOT 2 DP 23719	50C/479	LOWER HUTT	2732840
Housing NZ Corp	PART LOT 2 DP 23719	50C/479	LOWER HUTT	2732930
Housing NZ Corp	LOTS 2 AND 12 DP 87721	55A/874	LOWER HUTT	2800080
Housing NZ Corp	LOT 6 DP 349860	204070	LOWER HUTT	2955580
Housing NZ Corp	LOT 2 DP 84551	52A/810	LOWER HUTT	3736970
Housing NZ Corp	LOT 3 DP 84787	52B/447	LOWER HUTT	1708460
Housing NZ Corp	LOT 2 DP 83833	50D/959	LOWER HUTT	2151000
Housing NZ Corp	LOT 2 DP 84800	52B/512	LOWER HUTT	6000150
Housing NZ Corp	LOT 2 DP 87498	55A/389	LOWER HUTT	6000151
Housing NZ Corp	LOT 2 DP 85650	53B/941	LOWER HUTT	2573600
Housing NZ Corp	LOT 2 DP 84881	52C/47	LOWER HUTT	2958570
Housing NZ Corp	LOT 1 DP 90423	58A/452		2957860
Housing NZ Corp	SECTION 6 BLOCK XLVII HUTT VALLEY SETTLEMENT	385/155	LOWER HUTT	2956720
Housing NZ Corp	SECTION 23 BLOCK XLVII HUTT VALLEY SETTLEMENT	385/54	LOWER HUTT	2955640



AGENCY	LEGAL DESCRIPTION	TITLE REF	ADDRESS	Property ID
Housing NZ	SECTION 26 BLOCK XLVIII HUTT	47D/215		2803530
Corp	VALLEY SETTLEMENT		LOWER HUTT	
Housing NZ	LOT 1 DP 85779	53C/397		2803620
Corp			LOWER HUTT	
Housing NZ	LOT 2 DP 89548	56D/694		2802690
Corp			LOWER HUTT	
Housing NZ	LOT 1 DP 46732	17D/1176		2796010
Corp			LOWER HUTT	
Housing NZ	LOT 1 DP 46732	17D/1176		2796020
Corp			LOWER HUTT	
Housing NZ	LOT 1 DP 46732	17D/1176		2796040
Corp			LOWER HUTT	
Housing NZ	LOT 1 DP 46732	17D/1176		2796050
Corp			LOWER HUTT	
Housing NZ	LOT 1 DP 46732	17D/1176		2796070
Corp			LOWER HUTT	
Housing NZ	LOT 2 DP 83418	50B/796		2793910
Corp			LOWER HUTT	
Housing NZ	LOT 1 DP 83418	50B/795		2793870
Corp			LOWER HUTT	
Housing NZ	LOT 2 DP 302537	9870		2788090
Corp			LOWER HUTT	
Housing NZ	LOT 2 DP 302537	9870		2788100
Corp			LOWER HUTT	
Housing NZ	LOT 2 DP 302537	9870		2788120
Corp			LOWER HUTT	
Housing NZ	LOT 2 DP 302537	9870		2788160
Corp			LOWER HUTT	
Housing NZ	LOT 2 DP 302537	9870		2788170
Corp			LOWER HUTT	
Housing NZ	LOT 1 DP 302537	9869		2787980
Corp			LOWER HUTT	
Housing NZ	LOT 1 DP 302537	9869		2788000
Corp			LOWER HUTT	

_



- ----

285

-

AGENCY	LEGAL DESCRIPTION	TITLE	ADDRESS	Property ID
Housing NZ	LOT 1 DP 302537	9869		2788010
Corp			LOWER HUTT	
Housing NZ	LOT 1 DP 302537	9869		2788060
Corp			LOWER HUTT	
Housing NZ	LOT 1 DP 302537	9869		2788070
Corp			LOWER HUTT	
Housing NZ	LOT 1 DP 87582	55A/532		2595530
Corp			LOWER HUTT	
Housing NZ	LOT 4 DP 87582	55A/534		2595560
Corp			LOWER HUTT	
Housing NZ	LOT 5 DP 87582	55A/535		2595570
Corp			LOWER HUTT	
Housing NZ	LOT 6 DP 87582	55A/536		2595580
Corp			LOWER HUTT	
Housing NZ	LOT 3 DP 86993	52C/766		2588540
Corp			LOWER HUTT	
Housing NZ	LOT 3 DP 15812	52D/336		2582300
Corp			LOWER HUTT	
Housing NZ	LOT 2 DP 84799	52 B /507		2580560
Corp			LOWER HUTT	
Housing NZ	LOT 1 DP 85017	53A/65		2573910
Corp			LOWER HUTT	
Housing NZ	LOT 1 DP 20875	52D/345		2571840
Corp			LOWER HUTT	
Housing NZ	LOT 1 DP 85126	53A/428		2571600
Corp			LOWER HUTT	
Housing NZ	LOT 1 DP 85016	53A/61		2559850
Corp			LOWER HUTT	
Housing NZ	LOT 2 DP 85016	53A/62		2559860
Corp			LOWER HUTT	
Housing NZ	LOT 1 DP 85018	53A/67		2559890
Corp			LOWER HUTT	
Housing NZ	LOT 1 DP 23902	47D/267		2559800
Corp			LOWER HUTT	



-

AGENCY	LEGAL DESCRIPTION	TITLE REF	ADDRESS	Property ID
Housing NZ Corp	SECTION 16 BLOCK LIII HUTT VALLEY SETTLEMENT	46B/624	LOWER HUTT	2553680
Housing NZ Corp	SECTION 13 BLOCK LVI HUTT VALLEY SETTLEMENT	52D/270	LOWER HUTT	2553510
Housing NZ Corp	SECTION 12 BLOCK LVI HUTT VALLEY SETTLEMENT	52D/269	LOWER HUTT	2553520
Housing NZ Corp	SECTION 19 BLOCK LIII HUTT VALLEY SETTLEMENT	52D/266	LOWER HUTT	2553650
Housing NZ Corp	SECTION 39 BLOCK LVI HUTT VALLEY SETTLEMENT-	51C/374	LOWER HUTT	2553270
Housing NZ Corp	SECTION 21 BLOCK LVII HUTT VALLEY SETTLEMENT	46B/621	LOWER HUTT	2551120
Housing NZ Corp	SECTION 28 BLOCK LVII HUTT VALLEY SETTLEMENT	51C/373	LOWER HUTT	2551160
Housing NZ Corp	SECTION 4 BLOCK LII HUTT VALLEY SETTLEMENT	46C/593	LOWER HUTT	2550930
Housing NZ Corp	LOT 2 DP 84822	52B/547	LOWER HUTT	2551110
Housing NZ Corp	SECTION 41 BLOCK XLVIII HUTT VALLEY SETTLEMENT	391/290	LOWER HUTT	2507710
Housing NZ Corp	SECTION 26 BLOCK LIV HUTT VALLEY SETTLEMENT	571/253	LOWER HUTT	2505400
Housing NZ Corp	SECTION 48 BLOCK LVII HUTT VALLEY SETTLEMENT	7A/180	LOWER HUTT	2505580
Housing NZ Corp	SECTION 12 BLOCK LIII HUTT VALLEY SETTLEMENT	549/213	LOWER HUTT	2504400
Housing NZ Corp	LOT 3 DP 85018	53A/69	LOWER HUTT	2959250
Housing NZ Corp	SECTION 49 BLOCK XLVIII HUTT VALLEY SETTLEMENT	391/276	LOWER HUTT	2507160



AGENCY	LEGAL DESCRIPTION	TITLE REF	ADDRESS	Property ID
Housing NZ	LOT 3 DP 24416	7C/283		2574390
Corp			LOWER HUTT	
Housing NZ	LOT 2 DP 84882	52C/49		2571640
Corp			LOWER HUTT	
Housing NZ	LOT 2 DP 85017	53A/66		2573920
Corp			LOWER HUTT	
Housing NZ	LOT 7 DP 87582	55A/537		2595590
Corp			LOWER HUTT	
Housing NZ	LOT 1 DP 83418	50B/795		2793850
Corp			LOWER HUTT	
Housing NZ	LOT 1 DP 302537	9869		2788030
Corp			LOWER HUTT	
Housing NZ	LOT 4 DP 90423	58A/455		2957890
Corp			LOWER HUTT	
Housing NZ	LOT 3 DP 84799	52B/508		1174860
Corp			LOWER HUTT	
Housing NZ	LOT 4 DP 84799	52B/509		1174890
Corp			LOWER HUTT	
Housing NZ	LOT 5 DP 84799	52B/510		1174900
Corp			LOWER HUTT	
Housing NZ	LOT 2 DP 90423			2957870
Corp			LOWER HUTT	
Housing NZ	LOT 1 DP 84881	52C/46		2958580
Corp			LOWER HUTT	
Housing NZ	LOT 2 DP 51439	51D/103		2802700
Corp			LOWER HUTT	
Housing NZ	LOT 2 DP 302537	9870		2788180
Corp			LOWER HUTT	
Housing NZ	LOT 2 DP 83418	50B/796		2793890
Corp			LOWER HUTT	
Housing NZ	LOT 1 DP 46732	17D/1176		2796030
Corp			LOWER HUTT	
Housing NZ	LOT 1 DP 46732	17D/1176		2796060
Corp			LOWER HUTT	



AGENCY	LEGAL DESCRIPTION	TITLE	ADDRESS	Property ID
Housing NZ	LOT 1 DP 302537	9869		2787990
Corp			LOWER HUTT	
Housing NZ	LOT 1 DP 302537	9869		2788020
Corp			LOWER HUTT	
Housing NZ	LOT 1 DP 302537	9869		2788080
Corp			LOWER HUTT	
Housing NZ	LOT 2 DP 302537	9870		2788110
Corp			WOBURN	
Housing NZ	LOT 2 DP 302537	9870		2788150
Corp			LOWER HUTT	
Housing NZ	LOT 3 DP 87582	55A/533		2595550
Corp			LOWER HUTT	
Housing NZ	LOT 1 DP 84799	52B/506		2580570
Corp			LOWER HUTT	
Housing NZ	LOT 46 DP 15816	52D/344		2571770
Corp			LOWER HUTT	
Housing NZ	LOT 1 DP 84880	52C/43		2571790
Corp			LOWER HUTT	
Housing NZ	LOT 2 DP 85126	53A/429		2571590
Corp			LOWER HUTT	
Housing NZ	LOT 2 DP 85018	53A/68		2559880
Corp			LOWER HUTT	
Housing NZ	SECTION 31 BLOCK LVI HUTT	46C/138		2553350
Corp	VALLEY SETTLEMENT			
Housing NZ	SECTION 50 BLOCK LIV HUTT	46B/622		2550960
Corp	VALLEY SETTLEMENT			2550900
•		400/11	LOWER HUTT	
Housing NZ	LOT 19 DP 9647	428/11		2502550
Corp		000/00	LOWER HUTT	
Housing NZ	SECTION 21 BLOCK LIV HUTT	398/26		2504540
Corp	VALLEY SETTLEMENT		LOWER HUTT	
Housing NZ	SECTION 33 BLOCK LIV HUTT	52D/376		2553170
Corp	VALLEY SETTLEMENT		LOWER HUTT	

-



AGENCY	LEGAL DESCRIPTION	TITLE REF	ADDRESS	Property ID
Housing NZ	LOT 2 DP 87582	54B/498		2595540
Corp			LOWER HUTT	
Housing NZ	LOT 1 DP 302537	9869		2788040
Corp			LOWER HUTT	
Housing NZ	LOT 1 DP 302537	9869		2788050
Corp			LOWER HUTT	
Housing NZ	LOT 2 DP 302537	9870		2788130
Corp			LOWER HUTT	
Housing NZ	LOT 2 DP 302537	9870		2788140
Corp			LOWER HUTT	
Housing NZ	LOT 2 DP 83418	50B/796		2793900
Corp			LOWER HUTT	
Housing NZ	LOT 1 DP 46732	17D/1176		2796000
Corp			LOWER HUTT	
Housing NZ	LOT 1 DP 89548	56D/693		2802680
Corp			LOWER HUTT	
Housing NZ	LOT 2 DP 85779	53C/398		2803630
Corp			LOWER HUTT	
Housing NZ	SECTION 6 BLOCK XLVII HUTT	385/155		2956710
Corp	VALLEY SETTLEMENT		LOWER HUTT	
Housing NZ	LOT 1 DP 84822	52B/546		2551100
Corp		020/040	LOWER HUTT	2001100
Housing NZ	LOT 1 DP 83418	50B/795		2793880
Corp		000,700	LOWER HUTT	2700000
Housing NZ	LOT 3 DP 90423	58A/454		2957880
Corp			LOWER HUTT	2007000
Housing NZ	LOT 1 DP 83418	50B/795		2793860
Corp			LOWER HUTT	2,00000
Housing NZ	LOT 3 DP 84808	52B/525		1179130
Corp			LOWER HUTT	11/3130
Housing NZ	LOT 2 DP 339698	163279		6000327
Corp		1002/0	WAINUIOMATA	0000327
Housing NZ	LOT 19 DP 22717	E2/401		2957800
Corp			WAINUIOMATA	2957600
uorp			WAINUIOMATA	

- -



290

 $\overline{}$

AGENCY	LEGAL DESCRIPTION	TITLE REF	ADDRESS	Property ID
Housing NZ	LOT 2 DP 21094	24B/49		2957840
Corp			WAINUIOMATA	
Housing NZ	LOT 1 DP 22717	47D/533		2956730
Corp			WAINUIOMATA	
Housing NZ	LOT 37 DP 21089	46B/482		2956120
Corp			WAINUIOMATA	
Housing NZ	LOT 17 DP 20893	47D/219		2956190
Corp			WAINUIOMATA	
Housing NZ	LOT 21 DP 21094	47D/218		2955810
Corp			WAINUIOMATA	
Housing NZ	LOT 19 DP 21094	47D/220		2955820
Corp			WAINUIOMATA	
Housing NZ	LOT 20 DP 23615	C2/98		2802930
Corp			WAINUIOMATA	
Housing NZ	LOT 62 DP 45264	18D/1237		2802710
Corp			WAINUIOMATA	
Housing NZ	LOT 15 DP 47701	51A/219		2801800
Corp			WAINUIOMATA	
Housing NZ	LOT 24 DP 47700	51A/648		2801840
Corp			WAINUIOMATA	
Housing NZ	LOT 10 DP 47700	51A/647		2801000
Corp			WAINUIOMATA	
Housing NZ	LOT 14 DP 31577	49B/150		2800670
Corp			WAINUIOMATA	
Housing NZ	LOT 20 DP 45472	50C/546		2796610
Corp			WAINUIOMATA	
Housing NZ	LOT 21 DP 45472	50C/547		2796740
Corp			WAINUIOMATA	
Housing NZ	LOT 67 DP 45264	50C/748		2796750
Corp			WAINUIOMATA	
Housing NZ	LOT 50 DP 45266	49B/934		2796480
Corp			WAINUIOMATA	
Housing NZ	LOT 98 DP 45470	47D/274		2796510
Corp			WAINUIOMATA	



- ---- .

AGENCY	LEGAL DESCRIPTION	TITLE	ADDRESS	Property ID
Housing NZ	LOT 65 DP 45264	46C/117		2796150
Corp			WAINUIOMATA	
Housing NZ	LOT 66 DP 45264	50C/747		2796160
Corp			WAINUIOMATA	
Housing NZ	LOT 110 DP 45473	49B/936		2796190
Corp			WAINUIOMATA	
Housing NZ	LOT 111 DP 45473	49B/937		2796200
Corp			WAINUIOMATA	
Housing NZ	LOT 34 DP 44658	51D/599		2794910
Corp			WAINUIOMATA	
Housing NZ	LOT 35 DP 44658	51D/598		2794920
Corp			WAINUIOMATA	
Housing NZ	LOT 33 DP 43648	15B/142		2794230
Corp			WAINUIOMATA	
Housing NZ	LOT 52 DP 45266	49B/933		2792690
Corp			WAINUIOMATA	
Housing NZ	LOT 31 DP 44658	51D/396		2792720
Corp			WAINUIOMATA	
Housing NZ	LOT 58 DP 45264	50C/745		2793830
Corp			WAINUIOMATA	
Housing NZ	LOT 59 DP 45264	46C/118		2793840
Corp			WAINUIOMATA	
Housing NZ	LOT 4 DP 35221	49B/938		2790170
Corp			WAINUIOMATA	
Housing NZ	LOT 35 DP 41238	49B/945		2787660
Corp			WAINUIOMATA	
Housing NZ	LOT 37 DP 41238	50C/567		2787680
Corp			WAINUIOMATA	
Housing NZ	LOT 19 DP 41739	47D/216		2787530
Corp			WAINUIOMATA	
Housing NZ	LOT 24 DP 41738	54C/696		2787550
Corp			WAINUIOMATA	
Housing NZ	LOT 14 DP 41238	49B/944		2787100
Corp			WAINUIOMATA	



AGENCY	LEGAL DESCRIPTION	TITLE	ADDRESS	Property ID
Housing NZ	LOT 15 DP 41238	49B/943		2787110
Corp			WAINUIOMATA	
Housing NZ	LOT 7 DP 41238	45C/47		2786970
Corp			WAINUIOMATA	
Housing NZ	LOT 8 DP 41238	45C/48		2786980
Corp			WAINUIOMATA	
Housing NZ	LOT 11 DP 41238	45C/50		2787010
Corp			WAINUIOMATA	
Housing NZ	LOT 5 DP 35221	47D/277		2786120
Corp			WAINUIOMATA	
Housing NZ	LOT 7 DP 35221	47D/278		2786140
Corp			WAINUIOMATA	
Housing NZ	LOT 8 DP 35221	48C/31		2786150
Corp			WAINUIOMATA	
Housing NZ	LOT 10 DP 35221	48C/32		2786170
Corp			WAINUIOMATA	
Housing NZ	LOT 1 DP 35221	47D/276		2786190
Corp			WAINUIOMATA	
Housing NZ	LOT 28 DP 33534	50C/460		2785480
Corp			WAINUIOMATA	
Housing NZ	LOT 28 DP 41238	50C/768		2785850
Corp			WAINUIOMATA	
Housing NZ	LOT 29 DP 41238	50C/769		2785860
Corp			WAINUIOMATA	
Housing NZ	LOT 30 DP 41238	49D/309		2785870
Corp			WAINUIOMATA	
Housing NZ	LOT 25 DP 41238	50C/765		2785900
Corp			WAINUIOMATA	
Housing NZ	LOT 4 DP 41238	49B/940		2785920
Corp			WAINUIOMATA	
Housing NZ	LOT 5 DP 41238	49B/941		2785930
Corp			WAINUIOMATA	
Housing NZ	LOT 27 DP 33534	50C/459		2785470
Corp			WAINUIOMATA	

. . .



 \sim

AGENCY	LEGAL DESCRIPTION	TITLE	ADDRESS	Property ID
Housing NZ	LOT 21 DP 33534	50C/456		2783360
Corp			WAINUIOMATA	
Housing NZ	LOT 17 DP 33534	50C/453		2783320
Corp			WAINUIOMATA	
Housing NZ	LOT 87 DP 34847	50C/673		2782220
Corp			WAINUIOMATA	
Housing NZ	LOT 60 DP 30183	50C/198		2781840
Corp			WAINUIOMATA	
Housing NZ	LOT 22 DP 33534	50C/457		2781850
Corp			WAINUIOMATA	
Housing NZ	LOT 13 DP 34847	45C/677		2782200
Corp			WAINUIOMATA	
Housing NZ	LOT 6 DP 32746	9B/1207		2779770
Corp			WAINUIOMATA	
Housing NZ	LOT 25 DP 31577	49B/146		2779510
Corp			WAINUIOMATA	
Housing NZ	LOT 12 DP 31577	49B/151		2779520
Corp			WAINUIOMATA	
Housing NZ	LOT 10 DP 31577	49B/152		2779720
Corp			WAINUIOMATA	
Housing NZ	LOT 27 DP 31577	49B/145		2778390
Corp			WAINUIOMATA	
Housing NZ	LOT 29 DP 31577	49B/143	- <u> </u>	2779440
Corp			WAINUIOMATA	
Housing NZ	LOT 31 DP 31577	49B/142		2779460
Corp			WAINUIOMATA	
Housing NZ	LOT 20 DP 31577	49B/148		2779480
Corp			WAINUIOMATA	
Housing NZ	LOT 9 DP 32746	51D/18		2777960
Corp	1		WAINUIOMATA	
Housing NZ	LOT 12 DP 32062	47D/224		2777930
Corp			WAINUIOMATA	
Housing NZ	LOT 133 DP 26454	47D/223		2774360
Corp			WAINUIOMATA	

· _ · _ · _ - _ _ _

_ . _ .

- ----

 \frown

AGENCY	LEGAL DESCRIPTION	TITLE	ADDRESS	Property ID
Housing NZ	LOT 11 DP 20429	47D/221		2745550
Corp			WAINUIOMATA	
Housing NZ	LOT 20 DP 18848	51A/636		2705000
Corp			WAINUIOMATA	
Housing NZ	LOT 21 DP 18848	45C/694		2705010
Corp			WAINUIOMATA	
Housing NZ	LOT 17 DP 23864	A3/507		2520320
Corp			WAINUIOMATA	
Housing NZ	LOT 44 DP 21254	11D/598		2520350
Corp			WAINUIOMATA	
Housing NZ	LOT 9 DP 16946	934/89		2520400
Corp			WAINUIOMATA	
Housing NZ	LOT 78 DP 14338	710/45		2520560
Corp			WAINUIOMATA	
Housing NZ	LOT 2 DP 21094	24B/49		1192340
Corp			WAINUIOMATA	
Housing NZ	LOT 2 DP 87971	55C/490		1192330
Corp			WAINUIOMATA	
Housing NZ	LOT 1 DP 339698	163278		2957810
Corp			WAINUIOMATA	
Housing NZ	LOT 8 DP 21177	47D/217	·····	2956740
Corp			WAINUIOMATA	
Housing NZ	LOT 1 DP 87971	55C/489		2956110
Corp			WAINUIOMATA	
Housing NZ	LOT 11 DP 47700	46C/116		2801010
Corp			WAINUIOMATA	
Housing NZ	LOT 17 DP 47701	50A/870		2801820
Corp			WAINUIOMATA	
Housing NZ	LOT 109 DP 45473	50C/550		2796180
Corp			WAINUIOMATA	
Housing NZ	LOT 100 DP 45473	50C/548		2796210
Corp			WAINUIOMATA	
Housing NZ	LOT 19 DP 45472	50C/545		2796600
Corp			WAINUIOMATA	



 \sim

· - · - - - - - · ·

AGENCY	LEGAL DESCRIPTION	TITLE REF	ADDRESS	Property ID
Housing NZ	LOT 33 DP 44658	51D/600		2792740
Corp			WAINUIOMATA	
Housing NZ	LOT 36 DP 41238	50C/566		2787670
Corp			WAINUIOMATA	
Housing NZ	LOT 34 DP 41238	50C/565		2786940
Corp			WAINUIOMATA	
Housing NZ	LOT 10 DP 41238	45C/49		2787000
Corp			WAINUIOMATA	
Housing NZ	LOT 13 DP 41238	45C/52		2787090
Corp			WAINUIOMATA	
Housing NZ	LOT 27 DP 41238	50C/767		2785840
Corp			WAINUIOMATA	
Housing NZ	LOT 24 DP 43953	51D/547		2785890
Corp			WAINUIOMATA	
Housing NZ	LOT 26 DP 41238	50C/766		2785910
Corp			WAINUIOMATA	
Housing NZ	LOT 6 DP 41238	49B/942		2785940
Corp			WAINUIOMATA	
Housing NZ	LOT 9 DP 35221	47D/279		2786160
Corp			WAINUIOMATA	
Housing NZ	LOT 23 DP 33534	46B/45		2781860
Corp			WAINUIOMATA	
Housing NZ	LOT 96 DP 34847	50C/675		2782240
Corp			WAINUIOMATA	
Housing NZ	LOT 28 DP 31577	49B/144		2779430
Corp			WAINUIOMATA	
Housing NZ	LOT 19 DP 31577	49B/149		2779470
Corp			WAINUIOMATA	
Housing NZ	PART LOT 44 DP 28358	50C/568		2774510
Corp			WAINUIOMATA	2.7.1010
Housing NZ	LOT 2 DP 32746	50A/485		277770
Corp			WAINUIOMATA	2
Housing NZ	LOT 32 DP 32746	50A/486		2777990
Corp			WAINUIOMATA	2111000



AGENCY	LEGAL DESCRIPTION	TITLE	ADDRESS	Property ID
Housing NZ	LOT 56 DP 30183	50C/196		2778360
Corp			WAINUIOMATA	
Housing NZ	LOT 25 DP 18848	51A/638		2705050
Corp			WAINUIOMATA	
Housing NZ	LOT 78 DP 24703	C1/964		2520390
Corp			WAINUIOMATA	
Housing NZ	LOT 160 DP 26454	F2/356		2520440
Corp			WAINUIOMATA	
Housing NZ	LOT 41 DP 21255	13A/947		2520700
Corp			WAINUIOMATA	
Housing NZ	LOT 30 DP 21875	11B/1402		2520360
Corp			WAINUIOMATA	
Housing NZ	LOT 1 DP 23063	A3/140		2520680
Corp			WAINUIOMATA	
Housing NZ	LOT 32 DP 30183	50C/194		2778340
Corp			WAINUIOMATA	
Housing NZ	LOT 71 DP 30183	50C/195		2778370
Corp			WAINUIOMATA	
Housing NZ	LOT 59 DP 30183	50C/197		2781830
Corp			WAINUIOMATA	
Housing NZ	LOT 18 DP 33534	50C/454		2783330
Corp			WAINUIOMATA	
Housing NZ	LOT 19 DP 33534	50C/455		2783340
Corp			WAINUIOMATA	
Housing NZ	LOT 23 DP 43953	51D/546		2785880
Corp			WAINUIOMATA	
Housing NZ	LOT 6 DP 35221	49B/939		2786130
Corp			WAINUIOMATA	
Housing NZ	LOT 72 DP 45264	49B/931		2796120
Corp			WAINUIOMATA	
Housing NZ	LOT 93 DP 45266	49B/932		2796470
Corp			WAINUIOMATA	
Housing NZ	LOT 25 DP 47700	49B/946		2801850
Corp			WAINUIOMATA	



AGENCY	LEGAL DESCRIPTION	TITLE REF	ADDRESS	Property ID
Housing NZ	LOT 23 DP 24631	B4/851		2802860
Corp			WAINUIOMATA	
Housing NZ Corp	LOT 9 DP 29491	6B/214	WAINUIOMATA	2958590
Housing NZ Corp	LOT 39 DP 31577	49B/153	WAINUIOMATA	2779570
Housing NZ Corp	LOT 32 BLOCK I DP 8122	50C/692	PETONE	6000202
Housing NZ Corp	LOT 2 DP 90577	58A/889	LOWER HUTT	2957770
Housing NZ Corp	LOT 1 DP 87518	55A/408	PETONE	2956840
Housing NZ Corp	LOT 5 DP 87377	54D/904	PETONE	2957630
Housing NZ Corp	LOT 2 DP 87377	54D/901	LOWER HUTT	2957660
Housing NZ Corp	LOT 2 DP 88576	56B/205	PETONE	2955790
Housing NZ Corp	LOT 6 DP 88163	55C/913	PETONE	2955660
Housing NZ Corp	LOT 3 DP 88163	55C/910	PETONE	2955670
Housing NZ Corp	LOT 5 DP 88163	55C/912	PETONE	2955690
Housing NZ Corp	LOT 4 DP 88576	56B/207	PETONE	2955780
Housing NZ Corp	LOT 79 DP 393	304/47	PETONE	2803140
Housing NZ Corp	LOTS 1 AND 5 DP 89777	57C/18	PETONE	2803050
Housing NZ Corp	LOT 3 DP 89777	57C/20	PETONE	2803070
Housing NZ Corp	LOT 1 DP 87653	55A/724	PETONE	2803090



 \sim

AGENCY	LEGAL DESCRIPTION	TITLE	ADDRESS	Property ID
Housing NZ	SECTION 32 BLOCK II HUTT	377/163		2803120
Corp	VALLEY SETTLEMENT		LOWER HUTT	
Housing NZ	LOT 5 DP 86769,LOT 10 DP	54B/420		2802430
Corp	86769		PETONE	
Housing NZ	LOT 3 DP 86769,LOT 10 DP	54B/418		2802450
Corp	86769		PETONE	
Housing NZ	LOT 1 DP 86804	54B/487		2802510
Corp			LOWER HUTT	
Housing NZ	SECTION 14 BLOCK IV	389/263		2802530
Corp	HERETAUNGA SETTLEMENT		PETONE	
Housing NZ	LOT 24 BLOCK I DP 8122	397/118		2802560
Corp			PETONE	
Housing NZ	LOT 29 DP 339	259/115	· · · · · · · · · · · · · · · · · · ·	2802220
Corp			PETONE	
Housing NZ	LOT 16 DP 455	369/41		2802290
Corp			PETONE	
Housing NZ	SECTION 121 BLOCK III HUTT	377/159		2802300
Corp	VALLEY SETTLEMENT		LOWER HUTT	
Housing NZ	LOT 7 DP 86769,LOT 10 DP	54B/422		2802410
Corp	86769		PETONE	
Housing NZ	SECTION 143 BLOCK VI HUTT	373/56		2802060
Corp	VALLEY SETTLEMENT		LOWER HUTT	
Housing NZ	LOT 4 DP 87283	54D/709	LOWEINIOT	2801440
Corp		012//00	LOWER HUTT	2001440
Housing NZ	LOT 1 DP 338103	156770		2801610
Corp			LOWER HUTT	2001010
Housing NZ	LOT 3 DP 338103	156772		2801630
Corp			LOWER HUTT	
Housing NZ	LOT 4 DP 338103	156773		2801640
Corp			LOWER HUTT	
Housing NZ	LOT 6 DP 338103	156775		2801660
Corp			LOWER HUTT	



- - - - -

299

-- --

AGENCY	LEGAL DESCRIPTION	TITLE REF	ADDRESS	Property ID
Housing NZ	LOT 2 DP 87283	54D/707		2801420
Corp			LOWER HUTT	
Housing NZ Corp	LOT 3 DP 337285	152936	LOWER HUTT	2800420
Housing NZ Corp	SECTION 52 BLOCK L HUTT VALLEY SETTLEMENT	385/55	LOWER HUTT	2787280
Housing NZ Corp	PART SECTION 788 AND SECTION 789 HUTT DISTRICT	50C/462	CROFT GROVE	2785230
Housing NZ Corp	PART SECTION 788 AND SECTION 789 HUTT DISTRICT	50C/462	CROFT GROVE	2785240
Housing NZ Corp	PART SECTION 788 AND SECTION 789 HUTT DISTRICT	50C/462	CROFT GROVE	2785250
Housing NZ Corp	PART SECTION 788 AND SECTION 789 HUTT DISTRICT	50C/462	CROFT GROVE	2785270
Housing NZ Corp	PART SECTION 788 AND SECTION 789 HUTT DISTRICT	50C/462	LOWER HUTT	2785290
Housing NZ Corp	PART SECTION 788 AND SECTION 789 HUTT DISTRICT	50C/462	LOWER HUTT	2785320
Housing NZ Corp	PART SECTION 788 AND SECTION 789 HUTT DISTRICT	50C/462	LOWER HUTT	2785340
Housing NZ Corp	PART SECTION 788 AND SECTION 789 HUTT DISTRICT	50C/462	CROFT GROVE	2785110
Housing NZ Corp	PART SECTION 788 AND SECTION 789 HUTT DISTRICT	50C/462	CROFT GROVE	2785120
Housing NZ Corp	PART SECTION 788 AND SECTION 789 HUTT DISTRICT	50C/462	CROFT GROVE	2785140
Housing NZ Corp	PART SECTION 788 AND SECTION 789 HUTT DISTRICT	50C/462	CROFT GROVE	2785150
Housing NZ Corp	PART SECTION 788 AND SECTION 789 HUTT DISTRICT	50C/462	CROFT GROVE	2785170

-- -- --



AGENCY	LEGAL DESCRIPTION	TITLE	ADDRESS	Property ID
Housing NZ Corp	PART SECTION 788 AND SECTION 789 HUTT DISTRICT	50C/462	CROFT GROVE	2785180
Housing NZ Corp	PART SECTION 788 AND SECTION 789 HUTT DISTRICT	50C/462	CROFT GROVE	2785210
Housing NZ Corp	PART SECTION 788 AND SECTION 789 HUTT DISTRICT	50C/462	CROFT GROVE	2784970
Housing NZ Corp	PART SECTION 788 AND SECTION 789 HUTT DISTRICT	50C/462	CROFT GROVE	2784990
Housing NZ Corp	PART SECTION 788 AND SECTION 789 HUTT DISTRICT	50C/462	CROFT GROVE	2785020
Housing NZ Corp	PART SECTION 788 AND SECTION 789 HUTT DISTRICT	50C/462	CROFT GROVE	2785040
Housing NZ Corp	PART SECTION 788 AND SECTION 789 HUTT DISTRICT	50C/462	CROFT GROVE	2785050
Housing NZ Corp	PART SECTION 788 AND SECTION 789 HUTT DISTRICT	50C/462	CROFT GROVE	2785060
Housing NZ Corp	PART SECTION 788 AND SECTION 789 HUTT DISTRICT	50C/462	CROFT GROVE	2785080
Housing NZ Corp	PART SECTION 788 AND SECTION 789 HUTT DISTRICT	50C/462	CROFT GROVE	2784940
Housing NZ Corp	PART SECTION 788 AND SECTION 789 HUTT DISTRICT	50C/462	CROFT GROVE	2784960
Housing NZ Corp	LOT 3 DP 84435	52A/433	PETONE	2781470
Housing NZ Corp	LOT 3 DP 84435	52A/433	PETONE	2781480
Housing NZ Corp	LOT 3 DP 84435	52A/433	PETONE	2781510
Housing NZ Corp	LOT 3 DP 84435	52A/433	PETONE	2781350
Housing NZ Corp	LOT 3 DP 84435	52A/433	PETONE	2781360



- -

AGENCY	LEGAL DESCRIPTION	TITLE	ADDRESS	Property ID
Housing NZ	LOT 3 DP 84435	52A/433		2781380
Corp			PETONE	
Housing NZ	LOT 3 DP 84435	52A/433		2781390
Corp			PETONE	
Housing NZ	LOT 3 DP 84435	52A/433		2781440
Corp			PETONE	
Housing NZ	LOT 3 DP 84435	52A/433		2781450
Corp			PETONE	
Housing NZ	LOT 3 DP 84435	52A/433		2781210
Corp	1		PETONE	
Housing NZ	LOT 3 DP 84435	52A/433		2781240
Corp			PETONE	
Housing NZ	LOT 3 DP 84435	52A/433		2781260
Corp			PETONE	
Housing NZ	LOT 3 DP 84435	52A/433		2781270
Corp			PETONE	
Housing NZ	LOT 3 DP 84435	52A/433		2781290
Corp			PETONE	
Housing NZ	LOT 3 DP 84435	52A/433		2781300
Corp			PETONE	
Housing NZ	LOT 3 DP 84435	52A/433		2781330
Corp			PETONE	2.01000
Housing NZ	LOT 3 DP 84435	52A/433		2781090
Corp		01.0.00	PETONE	2/0/000
Housing NZ	LOT 3 DP 84435	52A/433		2781110
Corp		01,0100	PETONE	2,01110
Housing NZ	LOT 3 DP 84435	52A/433		2781120
Corp		02/0100	PETONE	2701120
Housing NZ	LOT 3 DP 84435	52A/433		2781150
Corp		02/1700	PETONE	2701100
Housing NZ	LOT 3 DP 84435	52A/433		2781170
Corp		527(400	PETONE	2/011/0
Housing NZ	LOT 3 DP 84435	52A/433		2781180
		5270455	PETONE	2/01100
Corp			PETONE	



AGENCY	LEGAL DESCRIPTION	TITLE	ADDRESS	Property ID
Housing NZ Corp	LOT 3 DP 84435	52A/433	PETONE	2781200
Housing NZ Corp	LOT 3 DP 84435	52A/433	PETONE	2780970
Housing NZ Corp	LOT 3 DP 84435	52A/433	PETONE	2780990
Housing NZ Corp	LOT 3 DP 84435	52A/433	PETONE	2781000
Housing NZ Corp	LOT 3 DP 84435	52A/433	PETONE	2781010
Housing NZ Corp	LOT 3 DP 84435	52A/433	PETONE	2781030
Housing NZ Corp	LOT 3 DP 84435	52A/433	PETONE	2781060
Housing NZ Corp	LOT 3 DP 84435	52A/433	PETONE	2781080
Housing NZ Corp	LOT 3 DP 84435	52A/433	PETONE	2780840
Housing NZ Corp	LOT 3 DP 84435	52A/433	PETONE	2780850
Housing NZ Corp	LOT 3 DP 84435	52A/433	PETONE	2780880
Housing NZ Corp	LOT 3 DP 84435	52A/433	PETONE	2780900
Housing NZ Corp	LOT 3 DP 84435	52A/433	PETONE	2780910
Housing NZ Corp	LOT 3 DP 84435	52A/433	PETONE	2780930
Housing NZ Corp	LOT 3 DP 84435	52A/433	PETONE	2780940
Housing NZ Corp	LOT 3 DP 84435	52A/433	PETONE	2780720
Housing NZ Corp	LOT 3 DP 84435	52A/433	PETONE	2780730



AGENCY	LEGAL DESCRIPTION	TITLE	ADDRESS	Property ID
Housing NZ	LOT 3 DP 84435	52A/433		2780740
Corp			PETONE	
Housing NZ	LOT 3 DP 84435	52A/433		2780760
Corp			PETONE	
Housing NZ	LOT 3 DP 84435	52A/433		2780790
Corp			PETONE	
Housing NZ	LOT 3 DP 84435	52A/433		2780810
Corp			PETONE	
Housing NZ	LOT 3 DP 84435	52A/433		2780820
Corp			PETONE	
Housing NZ	LOT 3 DP 84435	52A/433		2780580
Corp			PETONE	
Housing NZ	LOT 3 DP 84435	52A/433		2780600
Corp			PETONE	
Housing NZ	LOT 3 DP 84435	52A/433		2780630
Corp			PETONE	
Housing NZ	LOT 3 DP 84435	52A/433		2780640
Corp			PETONE	
Housing NZ	LOT 3 DP 84435	52A/433		2780650
Corp			PETONE	
Housing NZ	LOT 3 DP 84435	52A/433		2780670
Corp			PETONE	
Housing NZ	LOT 3 DP 84435	52A/433		2780700
Corp			PETONE	
Housing NZ	LOT 3 DP 84435	52A/433		2780460
Corp			PETONE	
Housing NZ	LOT 3 DP 84435	52A/433		2780470
Corp			PETONE	
Housing NZ	LOT 3 DP 84435	52A/433		2780490
Corp			PETONE	
Housing NZ	LOT 3 DP 84435	52A/433		2780520
Corp			PETONE	
Housing NZ	LOT 3 DP 84435	52A/433		2780540
Corp			PETONE	

_



- - -

- - -

AGENCY	LEGAL DESCRIPTION	TITLE	ADDRESS	Property ID
Housing NZ	LOT 3 DP 84435	52A/433		2780550
Corp			PETONE	
Housing NZ	LOT 3 DP 84435	52A/433		2780560
Corp			PETONE	
Housing NZ	LOT 3 DP 84435	52A/433		2780330
Corp			PETONE	,
Housing NZ	LOT 3 DP 84435	52A/433		2780360
Corp			PETONE	
Housing NZ	LOT 3 DP 84435	52A/433		2780370
Corp			PETONE	
Housing NZ	LOT 3 DP 84435	52A/433		2780380
Corp			PETONE	
Housing NZ	LOT 3 DP 84435	52A/433		2780400
Corp			PETONE	
Housing NZ	LOT 3 DP 84435	52A/433		2780420
Corp			PETONE	
Housing NZ	LOT 3 DP 84435	52A/433		2780450
Corp			PETONE	
Housing NZ	LOT 3 DP 84435	52A/433		2780230
Corp			PETONE	
Housing NZ	LOT 3 DP 84435	52A/433		2780250
Corp			PETONE	
Housing NZ	LOT 3 DP 84435	52A/433		2780270
Corp			PETONE	
Housing NZ	LOT 3 DP 84435	52A/433		2780280
Corp			PETONE	
Housing NZ	LOT 3 DP 84435	52A/433		2780290
Corp			PETONE	
Housing NZ	LOT 3 DP 84435	52A/433		2780310
Corp			PETONE	
Housing NZ	LOTS 6 AND 11 DP 83864	51B/6		2775610
Corp			LOWER HUTT	
Housing NZ	LOTS 4 AND 11 DP 83864	51B/4	···-	2775630
Corp			LOWER HUTT	



AGENCY	LEGAL DESCRIPTION	TITLE	ADDRESS	Property ID
Housing NZ Corp	LOTS 1 AND 11 DP 83864	51B/1	LOWER HUTT	2775660
Housing NZ Corp	LOTS 10 AND 11 DP 83864	51B/10	LOWER HUTT	2775570
Housing NZ Corp	LOT 2 DP 84260	52A/21	PETONE	2731050
Housing NZ Corp	LOT 4 DP 84260	52A/23	PETONE	2731070
Housing NZ Corp	LOTS 1 AND 3 DP 44652	51A/633	PETONE	2659780
Housing NZ Corp	LOTS 1 AND 3 DP 44652	51A/633	PETONE	2659800
Housing NZ	LOTS 1 AND 3 DP 44652	51A/633	PETONE	2659810
Housing NZ Corp	LOT 2 DP 84688	52B/215	PETONE	2637530
Housing NZ Corp	LOT 2 DP 84688	52B/215	PETONE	2637550
Housing NZ Corp	LOT 2 DP 84688	52B/215	PETONE	2637560
Housing NZ Corp	LOT 2 DP 84688	52B/215	PETONE	2637590
Housing NZ Corp	LOT 2 DP 84688	52B/215	PETONE	2637600
Housing NZ Corp	LOT 2 DP 84688	52B/215	PETONE	2637620
Housing NZ Corp	LOT 3 DP 84688	52B/216	PETONE	2637630
Housing NZ Corp	LOT 1 DP 84688	52B/214	PETONE	2637400
Housing NZ Corp	LOT 1 DP 84688	52B/214	PETONE	2637420
Housing NZ Corp	LOT 1 DP 84688	52B/214	PETONE	2637430



AGENCY	LEGAL DESCRIPTION	TITLE	ADDRESS	Property ID
Housing NZ	LOT 1 DP 84688	52B/214		2637450
Corp			PETONE	
Housing NZ	LOT 1 DP 84688	52B/214		2637460
Corp			PETONE	
Housing NZ	LOT 2 DP 84688	52B/215		2637490
Corp			PETONE	
Housing NZ	LOT 2 DP 84688	52B/215		2637500
Corp			PETONE	
Housing NZ	LOT 2 DP 84688	52B/215		2637520
Corp			PETONE	
Housing NZ	LOT 1 DP 84688	52B/214		2637310
Corp			PETONE	
Housing NZ	LOT 1 DP 84688	52B/214		2637330
Corp			PETONE	
Housing NZ	LOT 1 DP 84688	52B/214		2637340
Corp			PETONE	
Housing NZ	LOT 1 DP 84688	52B/214		2637360
Corp			PETONE	
Housing NZ	LOT 1 DP 84688	52B/214		2637390
Corp			PETONE	
Housing NZ	LOTS 1 AND 3 DP 44652	51A/633		2620690
Corp			PETONE	
Housing NZ	LOTS 1 AND 3 DP 44652	51A/633		2620700
Corp			PETONE	2020.00
Housing NZ	LOTS 1 AND 3 DP 44652	51A/633		2620720
Corp			PETONE	2020720
Housing NZ	LOTS 1 AND 3 DP 44652	51A/633		2620730
Corp			PETONE	2020700
Housing NZ	LOTS 1 AND 3 DP 44652	51A/633		2620750
Corp			PETONE	2020700
Housing NZ	LOTS 1 AND 3 DP 44652	51A/633		2620620
Corp			PETONE	2020020
Housing NZ	LOTS 1 AND 3 DP 44652	51A/633		2620650
Corp		0170000	PETONE	2020050



AGENCY	LEGAL DESCRIPTION	TITLE REF	ADDRESS	Property ID
Housing NZ Corp	LOTS 1 AND 3 DP 44652	51A/633	PETONE	2620670
Housing NZ Corp	LOT 4 DP 70414 AND LOT 18 DP 18394	39A/134	PETONE	2616710
Housing NZ Corp	LOT 4 DP 70414 AND LOT 18 DP 18394	39A/134	PETONE	2616730
Housing NZ Corp	LOT 4 DP 70414 AND LOT 18 DP 18394	39A/134	PETONE	2616740
Housing NZ Corp	LOT 4 DP 70414 AND LOT 18 DP 18394	39A/134	PETONE	2616760
Housing NZ Corp	LOT 4 DP 70414 AND LOT 18 DP 18394	39A/134	PETONE	2616770
Housing NZ Corp	LOT 4 DP 70414 AND LOT 18 DP 18394	39A/134	PETONE	2616590
Housing NZ Corp	LOT 4 DP 70414 AND LOT 18 DP 18394	39A/134	PETONE	2616610
Housing NZ Corp	LOT 4 DP 70414 AND LOT 18 DP 18394	39A/134	PETONE	2616620
Housing NZ Corp	LOT 4 DP 70414 AND LOT 18 DP 18394	39A/134	PETONE	2616640
Housing NZ Corp	LOT 4 DP 70414 AND LOT 18 DP 18394	39A/134	PETONE	2616650
Housing NZ Corp	LOT 4 DP 70414 AND LOT 18 DP 18394	39A/134	PETONE	2616680
Housing NZ Corp	LOT 4 DP 70414 AND LOT 18 DP 18394	39A/134	PETONE	2616700
Housing NZ Corp	LOT 4 DP 70414 AND LOT 18 DP 18394	39A/134	PETONE	2616580
Housing NZ Corp	PART LOT 1 AND LOT 2 DP 11416	473/141	LOWER HUTT	2590830



AGENCY	LEGAL DESCRIPTION	TITLE	ADDRESS	Property ID
Housing NZ	PART LOT 1 AND LOT 2 DP	473/141		2590840
Corp	11416		LOWER HUTT	
Housing NZ	PART LOT 1 AND LOT 2 DP	473/141		2590870
Corp	11416		LOWER HUTT	
Housing NZ	PART LOT 1 AND LOT 2 DP	473/141		2590770
Corp	11416		LOWER HUTT	
Housing NZ	PART LOT 1 AND LOT 2 DP	473/141		2590780
Corp	11416		LOWER HUTT	
Housing NZ	PART LOT 1 AND LOT 2 DP	473/141		2590800
Corp	11416		LOWER HUTT	
Housing NZ	PART LOT 1 AND LOT 2 DP	473/141		2590820
Corp	11416		LOWER HUTT	
Housing NZ	LOT 1 DP 15805	51C/664		2574460
Corp			LOWER HUTT	
Housing NZ	LOT 4 DP 15805	51C/665		2574500
Corp			MOERA	
Housing NZ	SECTION 62 BLOCK L HUTT	51C/667		2574030
Corp	VALLEY SETTLEMENT		LOWER HUTT	
Housing NZ	SECTION 4 BLOCK LI HUTT	33D/692		2574060
Corp	VALLEY SETTLEMENT		LOWER HUTT	
Housing NZ	LOT 2 DP 87065		LOWERTIOT	2565400
Corp		012/100	LOWER HUTT	2303400
Housing NZ	LOT 1 DP 86802	54B/483	EGUERITOT	2565450
Corp		012,100	LOWER HUTT	2000-100
Housing NZ	LOT 4 DP 19414	50A/473		2565350
Corp			LOWER HUTT	200000
Housing NZ	LOT 2 DP 18394	51A/845		2561300
Corp		0.77010	PETONE	2001000
Housing NZ	LOT 12 DP 18394	51A/850		2561140
Corp			PETONE	
Housing NZ	LOT 12 DP 18394	51A/850		2561150
Corp			PETONE	
Housing NZ	LOT 10 DP 18394	51A/849		2561170
Corp			PETONE	

- - - - -----

309

AGENCY	LEGAL DESCRIPTION	TITLE REF	ADDRESS	Property ID
Housing NZ Corp	LOT 6 DP 18394	51A/848	PETONE	2561230
Housing NZ Corp	LOT 5 DP 18394	51A/847	PETONE	2561250
Housing NZ Corp	LOT 4 DP 18394	51A/846	PETONE	2561270
Housing NZ Corp	LOT 2 DP 18394	51A/845	PETONE	2561290
Housing NZ Corp	LOT 1 DP 86801	54B/481	LOWER HUTT	2556750
Housing NZ Corp	LOT 2 DP 83971	51B/338	LOWER HUTT	2556870
Housing NZ Corp	LOT 1 DP 86600	52C/587	LOWER HUTT	2556930
Housing NZ Corp	LOT 2 DP 86600	52C/588	LOWER HUTT	2556940
Housing NZ Corp	LOT 2 AND PART LOT 1 DP 11416	473/141	LOWER HUTT	2552320
Housing NZ Corp	LOT 2 AND PART LOT 1 DP 11416	473/141	LOWER HUTT	2552330
Housing NZ Corp	LOT 3 DP 85415	53B/238	PETONE	2520800
Housing NZ Corp	LOT 5 DP 85415	53B/240	PETONE	2520830
Housing NZ Corp	LOT 7 DP 85415	53B/242	PETONE	2520840
Housing NZ Corp	LOT 2 DP 85415	53B/237	PETONE	2520790
Housing NZ Corp	SECTION 31 BLOCK XLIX HUTT VALLEY SETTLEMENT	384/141	LOWER HUTT	2507600
Housing NZ Corp	SECTION 62 BLOCK I HUTT VALLEY SETTLEMENT	373/243	LOWER HUTT	2507130
Housing NZ Corp	LOT 154 DP 1984	380/123	LOWER HUTT_	2505010



AGENCY	LEGAL DESCRIPTION	TITLE REF	ADDRESS	Property ID
Housing NZ Corp	SECTION 33 BLOCK XLIX HUTT VALLEY SETTLEMENT	384/125	LOWER HUTT	2506960
Housing NZ Corp	LOT 70 DP 1744	307/58	PETONE	2504040
Housing NZ Corp	SECTION 47 BLOCK XLIX HUTT VALLEY SETTLEMENT	420/251	LOWER HUTT	2504170
Housing NZ Corp	SECTION 6 BLOCK XLIX HUTT VALLEY SETTLEMENT	550/32	LOWER HUTT	2504560
Housing NZ Corp	SECTION 31 BLOCK VI WILFORD SETTLEMENT	246/244	PETONE	2502840
Housing NZ Corp	LOT 37 DP 455	177/296	PETONE	2502870
Housing NZ Corp	SECTION 9 BLOCK II WILFORD SETTLEMENT	542/143	PETONE	2503680
Housing NZ Corp	SECTION 111 BLOCK III HUTT VALLEY SETTLEMENT	374/67	LOWER HUTT	2502010
Housing NZ Corp	LOT 38 DP 9364	419/86	LOWER HUTT	2502280
Housing NZ Corp	LOT 13 DP 1620	152/19	PETONE	2502380
Housing NZ Corp	SECTION 122 BLOCK III HUTT VALLEY SETTLEMENT	374/283	LOWER HUTT	2501780
Housing NZ Corp	LOT 5 DP 15805	51C/666	LOWER HUTT	2959310
Housing NZ Corp	LOT 2 DP 88489	56B/6	LOWER HUTT	2959210
Housing NZ Corp	LOT 10 DP 15569	461/16	LOWER HUTT	2556790
Housing NZ Corp	LOT 10 DP 15570	50A/477	LOWER HUTT	2565470
Housing NZ Corp	LOT 1 DP 15569	50A/355	LOWER HUTT	2556690

. _ _ _



AGENCY	LEGAL DESCRIPTION	TITLE	ADDRESS	Property ID
Housing NZ	LOT 2 DP 86802	54B/484		2565440
Corp			LOWER HUTT	
Housing NZ	LOT 3 DP 84688	52B/216		2637650
Corp			PETONE	
Housing NZ	LOTS 2 AND 11 DP 83864	51B/2		2775650
Corp			LOWER HUTT	
Housing NZ	LOTS 7 AND 11 DP 83864	51B/7		2775600
Corp			LOWER HUTT	
Housing NZ	LOTS 58 AND 59 DP 455	367/219		2172740
Corp			PETONE	
Housing NZ	LOT 4 DP 88082	55C/762		1961480
Corp			PETONE	
Housing NZ	LOT 2 DP 88082	55C/760		1961450
Corp			PETONE	
Housing NZ	LOTS 1 AND 4 DP 85756	53C/334		1696600
Corp			LOWER HUTT	
Housing NZ	LOT 3 DP 85756	53C/336		1696630
Corp			LOWER HUTT	
Housing NZ	LOT 11 DP 87284	54D/720		3737250
Corp			LOWER HUTT	
Housing NZ	LOT 6 DP 87284	54D/715		3737270
Corp			LOWER HUTT	
Housing NZ	LOT 9 DP 87284	54D/718		3737110
Corp			LOWER HUTT	
Housing NZ	LOT 10 DP 87284	54D/719		3737120
Corp			LOWER HUTT	
Housing NZ	LOT 7 DP 87284	54D/716		3737140
Corp			LOWER HUTT	
Housing NZ	LOT 1 DP 87284	54D/710		3737160
Corp			LOWER HUTT	
Housing NZ	LOT 3 DP 87284	54D/712		3737200
Corp			LOWER HUTT	0.0.200
Housing NZ	LOT 4 DP 87284	54D/713		3737210
Corp			LOWER HUTT	0,0,2,0

 \frown

···-- ·

AGENCY	LEGAL DESCRIPTION	TITLE REF	ADDRESS	Property ID
Housing NZ Corp	LOT 2 DP 87284	54D/711	LOWER HUTT	3737170
Housing NZ Corp	LOT 12 DP 87284	54D/721	LOWER HUTT	3737230
Housing NZ Corp	LOT 2 DP 10178	699/59	LOWER HUTT	3924310
Housing NZ Corp	LOT 8 DP 87284	54D/717	LOWER HUTT	3737130
Housing NZ Corp	LOT 3 DP 90577	58A/890	LOWER HUTT	2957780
Housing NZ Corp	LOT 1 DP 88489	56B/5	LOWER HUTT	2959200
Housing NZ Corp	LOT 2 DP 87518	55A/409	PETONE	2956850
Housing NZ Corp	LOT 4 DP 87377	54D/903	PETONE	2957640
Housing NZ Corp	LOT 1 DP 90577	58A/888	LOWER HUTT	2957760
Housing NZ Corp	LOT 1 DP 88163	55C/908	PETONE	2955650
Housing NZ Corp	LOT 4 DP 88163	55C/911	PETONE	2955680
Housing NZ Corp	LOT 1 DP 88576	56B/204	PETONE	2955770
Housing NZ Corp	LOT 2 DP 87653	55A/725	PETONE	2803100
Housing NZ Corp	SECTION 14 BLOCK XVIII WILFORD SETTLEMENT	583/65	PETONE	2803290
Housing NZ Corp	SECTION 73 BLOCK IV HUTT VALLEY SETTLEMENT	379/270	LOWER HUTT	2803660
Housing NZ Corp	LOT 97 DP 1744	310/95	PETONE	2802340
Housing NZ Corp	LOT 8 DP 86769 AND LOT 10 DP 86769	54B/423	PETONE	2802400



. _ -

313

 $\overline{}$

 \sim

AGENCY	LEGAL DESCRIPTION	TITLE REF	ADDRESS	Property ID
Housing NZ	LOT 4 DP 86769 AND LOT 10 DP	54B/419		2802440
Corp	86769		PETONE	
Housing NZ	LOT 2 DP 86804	54B/488		2802520
Corp			LOWER HUTT	
Housing NZ	LOTS 2 AND 4 DP 89777	57C/19		2803060
Corp			PETONE	
Housing NZ	LOT 1 DP 87283	54D/706		2801410
Corp		450774	LOWER HUTT	
Housing NZ Corp	LOT 2 DP 338103	156771		2801620
Housing NZ	SECTION 143 BLOCK VI HUTT	373/56	LOWER HUTT	2802050
Corp	VALLEY SETTLEMENT	3/3/30		2802050
		500/400	LOWER HUTT	
Housing NZ Corp	PART SECTION 788 AND SECTION 789 HUTT DISTRICT	50C/462		2785100
			CROFT GROVE	
Housing NZ	PART SECTION 788 AND	50C/462		2785130
Corp	SECTION 789 HUTT DISTRICT		CROFT GROVE	
Housing NZ	PART SECTION 788 AND	50C/462		2785160
Corp	SECTION 789 HUTT DISTRICT		CROFT GROVE	
Housing NZ	PART SECTION 788 AND	50C/462		2785190
Corp	SECTION 789 HUTT DISTRICT		CROFT GROVE	
Housing NZ	PART SECTION 788 AND	50C/462		2785220
Corp	SECTION 789 HUTT DISTRICT		CROFT GROVE	
Housing NZ	PART SECTION 788 AND	50C/462		2785260
Corp	SECTION 789 HUTT DISTRICT		CROFT GROVE	
Housing NZ	PART SECTION 788 AND	50C/462		2785280
Corp	SECTION 789 HUTT DISTRICT		CROFT GROVE	
lousing NZ	PART SECTION 788 AND	50C/462		2784930
Corp	SECTION 789 HUTT DISTRICT	000,402	CROFT GROVE	2704930
Housing NZ	PART SECTION 788 AND	50C/462		2785010
Corp	SECTION 789 HUTT DISTRICT	500/402		2785010
•		500/400	CROFT GROVE	
	PART SECTION 788 AND	50C/462		2785030
Corp	SECTION 789 HUTT DISTRICT		CROFT GROVE	

314

AGENCY	LEGAL DESCRIPTION	TITLE	ADDRESS	Property ID
Housing NZ	PART SECTION 788 AND	50C/462		2785070
Corp	SECTION 789 HUTT DISTRICT		MOERA	
Housing NZ	LOT 3 DP 84435	52A/433		2781400
Corp			PETONE	
Housing NZ	LOT 3 DP 84435	52A/433		2781430
Corp			PETONE	
Housing NZ	LOT 3 DP 84435	52A/433		2781460
Corp			PETONE	
Housing NZ	LOT 3 DP 84435	52A/433		2781490
Corp			PETONE	
Housing NZ	LOT 3 DP 84435	52A/433		2781520
Corp			PETONE	
Housing NZ	LOT 3 DP 84435	52A/433		2781190
Corp			PETONE	
Housing NZ	LOT 3 DP 84435	52A/433		2781220
Corp			PETONE	
Housing NZ	LOT 3 DP 84435	52A/433		2781250
Corp			PETONE	
Housing NZ	LOT 3 DP 84435	52A/433		2781280
Corp			PETONE	
Housing NZ	LOT 3 DP 84435	52A/433		2781310
Corp			PETONE	
Housing NZ	LOT 3 DP 84435	52A/433		2781340
Corp			PETONE	
Housing NZ	LOT 3 DP 84435	52A/433		2781370
Corp			PETONE	
Housing NZ	LOT 3 DP 84435	52A/433		2780950
Corp			PETONE	
Housing NZ	LOT 3 DP 84435	52A/433		2780980
Corp			PETONE	1
Housing NZ	LOT 3 DP 84435	52A/433		2781020
Corp			PETONE	
Housing NZ	LOT 3 DP 84435	52A/433		2781040
Corp			PETONE	

a A

AGENCY	LEGAL DESCRIPTION	TITLE REF	ADDRESS	Property ID
Housing NZ	LOT 3 DP 84435	52A/433		2781070
Corp			PETONE	
Housing NZ	LOT 3 DP 84435	52A/433		2781130
Corp			PETONE	
Housing NZ	LOT 3 DP 84435	52A/433		2781160
Corp			PETONE	
Housing NZ	LOT 3 DP 84435	52A/433		2780680
Corp			PETONE	
Housing NZ	LOT 3 DP 84435	52A/433		2780710
Corp			PETONE	
Housing NZ	LOT 3 DP 84435	52A/433		2780770
Corp			PETONE	
Housing NZ	LOT 3 DP 84435	52A/433		2780800
Corp			PETONE	
Housing NZ	LOT 3 DP 84435	52A/433		2780830
Corp			PETONE	
Housing NZ	LOT 3 DP 84435	52A/433		2780860
Corp			PETONE	
Housing NZ	LOT 3 DP 84435	52A/433		2780890
Corp			PETONE	
Housing NZ	LOT 3 DP 84435	52A/433		2780440
Corp			PETONE	
Housing NZ	LOT 3 DP 84435	52A/433		2780480
Corp			PETONE	
Housing NZ	LOT 3 DP 84435	52A/433		2780500
Corp			PETONE	
Housing NZ	LOT 3 DP 84435	52A/433		2780530
Corp			PETONE	
Housing NZ	LOT 3 DP 84435	52A/433		2780570
Corp			PETONE	
Housing NZ	LOT 3 DP 84435	52A/433	·····	2780620
Corp			PETONE	
Housing NZ	LOT 3 DP 84435	52A/433		2780660
Corp			PETONE	

AGENCY	LEGAL DESCRIPTION	TITLE	ADDRESS	Property ID
Housing NZ	LOT 3 DP 84435	52A/433		2780240
Corp			PETONE	
Housing NZ	LOT 3 DP 84435	52A/433		2780300
Corp			PETONE	
Housing NZ	LOT 3 DP 84435	52A/433		2780320
Corp			PETONE	
Housing NZ	LOT 3 DP 84435	52A/433		2780350
Corp			PETONE	
Housing NZ	LOT 3 DP 84435	52A/433		2780410
Corp			PETONE	
Housing NZ	LOTS 8 AND 11 DP 83864	51B/8		2775590
Corp			LOWER HUTT	
Housing NZ	LOTS 5 AND 11 DP 83864	51B/5		2775620
Corp			LOWER HUTT	
Housing NZ	LOT 5 DP 84260	52A/24		2731080
Corp			PETONE	
Housing NZ	LOTS 1 AND 3 DP 44652	51A/633		2659790
Corp			PETONE	
Housing NZ	LOTS 1 AND 3 DP 44652	51A/633		2659820
Corp			PETONE	
Housing NZ	LOT 1 DP 84688	52B/214		2637440
Corp			PETONE	
Housing NZ	LOT 2 DP 84688	52B/215		2637480
Corp			PETONE	
Housing NZ	LOT 2 DP 84688	52B/215		2637510
Corp			PETONE	
Housing NZ	LOT 2 DP 84688	52B/215		2637540
Corp			PETONE	
Housing NZ	LOT 2 DP 84688	52B/215		2637580
Corp			PETONE	
Housing NZ	LOT 2 DP 84688	52B/215		2637610
Corp			PETONE	
Housing NZ	LOT 3 DP 84688	52B/216		2637640
Corp		}	PETONE	

Rick

	REF		Property ID
LOT 1 DP 84688	52B/214		2637320
		PETONE	
LOT 1 DP 84688	52B/214		2637350
		PETONE	
LOT 1 DP 84688	52B/214		2637380
		PETONE	
LOT 1 DP 84688	52B/214		2637410
		PETONE	
LOTS 1 AND 3 DP 44652	51A/633		2620630
		PETONE	
LOTS 1 AND 3 DP 44652	51A/633		2620660
		PETONE	
LOTS 1 AND 3 DP 44652	51A/633		2620680
		PETONE	
LOTS 1 AND 3 DP 44652	51A/633	······································	2620710
		PETONE	
LOT 4 DP 70414 AND LOT 18 DP	39A/134		2616600
18394		PETONE	
	304/13/		2616630
	0070104	DETONE	2010030
	004/104	PETONE	0010000
	39A/134		2616690
		PETONE	
	39A/134		2616720
18394		PETONE	
LOT 4 DP 70414 AND LOT 18 DP	39A/134	· · · · · · · · · · · · · · · · · · ·	2616780
18394		PETONE	
PARTIOT 1 AND LOT 2 DP	473/141		2590790
			2000100
	473/141		2590810
			200010
	473/141		2590860
			2030000
	LOT 1 DP 84688 LOT 1 DP 84688 LOTS 1 AND 3 DP 44652 LOTS 1 AND 3 DP 44652 LOT 4 DP 70414 AND LOT 18 DP 18394 LOT 4 DP 70414 AND LOT 18 DP	LOT 1 DP 84688 52B/214 LOT 1 DP 84688 52B/214 LOTS 1 AND 3 DP 44652 51A/633 LOT 4 DP 70414 AND LOT 18 DP 39A/134 18394 39A/134 LOT 4 DP 70414 AND LOT 18 DP 39A/134 18394 39A/134 LOT 4 DP 70414 AND LOT 18 DP 39A/134 18394 39A/134 LOT 4 DP 70414 AND LOT 18 DP 39A/134 18394 39A/134 LOT 4 DP 70414 AND LOT 18 DP 39A/134 18394 39A/134 PART LOT 1 AND LOT 2 DP 473/141 11416 473/141 PART LOT 1 AND LOT 2 DP 473/141 11416 473/141	LOT 1 DP 84688 52B/214 PETONE LOT 1 DP 84688 52B/214 PETONE LOT 1 DP 84688 52B/214 PETONE LOTS 1 AND 3 DP 44652 51A/633 PETONE LOT 4 DP 70414 AND LOT 18 DP 39A/134 PETONE LOT 4 DP 70414 AND LOT 18 DP 39A/134 PETONE LOT 4 DP 70414 AND LOT 18 DP 39A/134 PETONE LOT 4 DP 70414 AND LOT 18 DP 39A/134 PETONE LOT 4 DP 70414 AND LOT 18 DP 39A/134 PETONE LOT 4 DP 70414 AND LOT 18 DP 39A/134 PETONE LOT 4 DP 70414 AND LOT 2 DP 473/141 LOWER



AGENCY	LEGAL DESCRIPTION	TITLE REF	ADDRESS	Property ID
Housing NZ	SECTION 44 BLOCK XLIX HUTT	51C/663		2574080
Corp	VALLEY SETTLEMENT		LOWER HUTT	
Housing NZ	LOT 1 DP 15805	51C/664		2574450
Corp			LOWER HUTT	
Housing NZ	LOT 4 DP 15805	51C/665		2574490
Corp			LOWER HUTT	
Housing NZ	LOT 3 DP 19414	50A/472		2565360
Corp			LOWER HUTT	
Housing NZ	LOT 1 DP 87065	54D/137		2565380
Corp			LOWER HUTT	
Housing NZ	LOT 1 DP 25154	50A/476		2565420
Corp			LOWER HUTT	
Housing NZ	LOT 8 DP 18394	51D/553		2561200
Corp			PETONE	
Housing NZ	LOT 6 DP 18394	51A/848		2561240
Corp			PETONE	
Housing NZ	LOT 4 DP 18394	51A/846		2561260
Corp	· · · · · ·		PETONE	
Housing NZ	LOT 2 DP 86801	54B/482		2556740
Corp			LOWER HUTT	
Housing NZ	LOT 8 DP 85415	53B/243		2520850
Corp			PETONE	
Housing NZ	LOT 36 DP 384	374/166		2520100
Corp			PETONE	
Housing NZ	LOT 1 DP 85415	53B/236		2520780
Corp			PETONE	
Housing NZ	LOT 6 DP 85415	53B/241		2520820
Corp			PETONE	
Housing NZ	SECTION 21 BLOCK LI HUTT	396/192		2506610
Corp	VALLEY SETTLEMENT		LOWER HUTT	
Housing NZ	PART SECTION 10 BLOCK LI	F4/437		2506930
Corp	HUTT VALLEY SETTLEMENT		LOWER HUTT	

4 A

AGENCY	LEGAL DESCRIPTION	TITLE	ADDRESS	Property ID
Housing NZ Corp	SECTION 46 BLOCK L HUTT VALLEY SETTLEMENT	398/53	LOWER HUTT	2507090
Housing NZ Corp	SECTION 120 BLOCK III HUTT VALLEY SETTLEMENT	374/79	LOWER HUTT	2507400
Housing NZ Corp	SECTION 129 BLOCK V HUTT VALLEY SETTLEMENT	373/182	LOWER HUTT	2507620
Housing NZ Corp	LOT 43 DP 8102	410/72	PETONE	2505190
Housing NZ Corp	SECTION 124 BLOCK V HUTT VALLEY SETTLEMENT	374/77	LOWER HUTT	2505790
Housing NZ Corp	LOT 20 DP 2340	207/225	PETONE	2502050
Housing NZ Corp	PART LOT 18 DP 1604	397/208	PETONE	2503820
Housing NZ Corp	LOT 25 DP 1984	314/91	LOWER HUTT	2501890
Housing NZ Corp	SECTION 125 BLOCK V HUTT VALLEY SETTLEMENT	373/65	LOWER HUTT	2501680
Housing NZ Corp	SECTION 54 BLOCK L HUTT VALLEY SETTLEMENT	384/127	LOWER HUTT	2505610
Housing NZ Corp	SECTION 35 BLOCK L HUTT VALLEY SETTLEMENT	390/226	LOWER HUTT	2507010
Housing NZ Corp	LOT 4 DP 85415	53B/239	PETONE	2520810
Housing NZ Corp	LOT 2 AND PART LOT 1 DP 11416	473/141	LOWER HUTT	2552360
Housing NZ Corp	LOT 19 DP 15569	46C/134	LOWER HUTT	2556890
Housing NZ Corp	LOT 10 DP 18394	51A/849	PETONE	2561180
Housing NZ Corp	LOT 15 DP 15570	50A/475	LOWER HUTT	2565410



AGENCY	LEGAL DESCRIPTION	TITLE	ADDRESS	Property ID
Housing NZ Corp	PART LOT 1 AND LOT 2 DP 11416	473/141	LOWER HUTT	2590850
Housing NZ Corp	LOT 4 DP 70414 AND LOT 18 DP 18394	39A/134	PETONE	2616570
Housing NZ Corp	LOT 4 DP 70414 AND LOT 18 DP 18394	39A/134	PETONE	2616660
Housing NZ Corp	LOT 4 DP 70414 AND LOT 18 DP 18394	39A/134	PETONE	2616750
Housing NZ Corp	LOTS 1 AND 3 DP 44652	51A/633	PETONE	2620640
Housing NZ Corp	LOTS 1 AND 3 DP 44652	51A/633	PETONE	2620740
Housing NZ Corp	LOT 1 DP 84688	52B/214	PETONE	2637370
Housing NZ Corp	LOT 2 DP 84688	52B/215	PETONE	2637470
Housing NZ Corp	LOT 2 DP 84688	52B/215	PETONE	2637570
Housing NZ Corp	LOTS 1 AND 3 DP 44652	51A/633	PETONE	2659770
Housing NZ Corp	LOTS 9 AND 11 DP 83864	51B/9	LOWER HUTT	2775580
Housing NZ Corp	LOT 3 DP 84435	52A/433	PETONE	2780260
Housing NZ Corp	LOT 3 DP 84435	52A/433	PETONE	2780340
Housing NZ Corp	LOT 3 DP 84435	52A/433	PETONE	2780430
Housing NZ Corp	LOT 3 DP 84435	52A/433	PETONE	2780510
Housing NZ Corp	LOT 3 DP 84435	52A/433	PETONE	2780610
Housing NZ Corp	LOT 3 DP 84435	52A/433	PETONE	2780690



AGENCY	LEGAL DESCRIPTION	TITLE R EF	ADDRESS	Property ID
Housing NZ Corp	LOT 3 DP 84435	52A/433	PETONE	2780780
Housing NZ Corp	LOT 3 DP 84435	52A/433	PETONE	2780870
Housing NZ Corp	LOT 3 DP 84435	52A/433	PETONE	2780960
Housing NZ Corp	LOT 3 DP 84435	52A/433	PETONE	2781050
Housing NZ Corp	LOT 3 DP 84435	52A/433	PETONE	2781140
Housing NZ Corp	LOT 3 DP 84435	52A/433	PETONE	2781230
Housing NZ Corp	LOT 3 DP 84435	52A/433	PETONE	2781320
Housing NZ Corp	LOT 3 DP 84435	52A/433	PETONE	2781410
Housing NZ Corp	LOT 3 DP 84435	52A/433	PETONE	2781500
Housing NZ Corp	PART SECTION 788 AND SECTION 789 HUTT DISTRICT	50C/462	CROFT GROVE	2784950
Housing NZ Corp	PART SECTION 788 AND SECTION 789 HUTT DISTRICT	50C/462	CROFT GROVE	2785000
Housing NZ Corp	PART SECTION 788 AND SECTION 789 HUTT DISTRICT	50C/462	CROFT GROVE	2785090
Housing NZ Corp	PART SECTION 788 AND SECTION 789 HUTT DISTRICT	50C/462	CROFT GROVE	2785200
Housing NZ Corp	PART SECTION 788 AND SECTION 789 HUTT DISTRICT	50C/462	LOWER HUTT	2785300
Housing NZ Corp	PART SECTION 788 AND SECTION 789 HUTT DISTRICT	50C/462	LOWER HUTT	2785330
Housing NZ Corp	LOT 3 DP 87283	54D/708	LOWER HUTT	2801430

- -



322

AGENCY	LEGAL DESCRIPTION	TITLE REF	ADDRESS	Property ID
Housing NZ	LOT 7 DP 338103	156776		2801670
Corp			LOWER HUTT	
Housing NZ	LOT 8 DP 338103	156777		2801680
Corp		_	LOWER HUTT	
Housing NZ	LOT 6 DP 86769,LOT 10 DP	54B/421		2802420
Corp	86769		PETONE	
Housing NZ	LOT 3 DP 87377	54D/902		2957670
Corp			LOWER HUTT	
Housing NZ	LOT 4 DP 90577	58A/891		2957790
Corp			LOWER HUTT	
Housing NZ	LOT 5 DP 87284	54D/714		3737220
Corp			LOWER HUTT	
Housing NZ	LOT 3 DP 88082	55C/761		1961460
Corp			PETONE	r
Housing NZ	LOT 1 DP 70414	39A/11		2734980
Corp			PETONE	
Housing NZ	LOTS 3 AND 11 DP 83864	51B/3		2775640
Corp			LOWER HUTT	
Housing NZ	LOT 3 DP 84435	52A/433		2780390
Corp			PETONE	
Housing NZ	LOT 3 DP 84435	52A/433		2780590
Corp			PETONE	
Housing NZ	LOT 3 DP 84435	52A/433		2780750
Corp			PETONE	
Housing NZ	LOT 3 DP 84435	52A/433		2780920
Corp			PETONE	
Housing NZ	LOT 3 DP 84435	52A/433		2781100
Corp			PETONE	
Housing NZ	PART SECTION 788 AND	50C/462		2784980
Corp	SECTION 789 HUTT DISTRICT		CROFT GROVE	
Housing NZ	PART SECTION 788 AND	50C/462		2785310
Corp	SECTION 789 HUTT DISTRICT	000/402		2705510
•		150007	LOWER HUTT	
Housing NZ	LOT 4 DP 337285	152937		2800410
Corp			LOWER HUTT	



AGENCY	LEGAL DESCRIPTION	TITLE REF	ADDRESS	Property ID
Housing NZ	LOT 5 DP 338103	156774		2801650
Corp			LOWER HUTT	
Housing NZ	LOT 1 DP 88082	55C/759		1958080
Corp			PETONE	
Housing NZ	LOT 2 DP 88163	55C/909		2955700
Corp			PETONE	
Housing NZ	LOT 1 DP 86769 AND LOT 10 DP	54B/416		2802470
Corp	86769		PETONE	
Housing NZ	LOT 9 DP 86769 AND LOT 10 DP	54B/424	· · · · · · · · · · · · · · · · · · ·	2802390
Corp	86769		PETONE	
Housing NZ	LOT 3 DP 84260	52A/22		2731060
Corp			PETONE	
Housing NZ	LOT 4 DP 70414 AND LOT 18 DP	39A/134		2616560
Corp	18394		PETONE	
Housing NZ	LOT 5 DP 15805	51C/666		2574510
Corp			LOWER HUTT	2374310
Housing NZ	LOT 8 DP 18394	51D/553		2561210
Corp			PETONE	2001210
Housing NZ	SECTION 25 BLOCK II HUTT	372/122		2507640
Corp	VALLEY SETTLEMENT		LOWER HUTT	
Housing NZ	SECTION 22 BLOCK LI HUTT	391/258		2506750
Corp	VALLEY SETTLEMENT	001/200	LOWER HUTT	2300730
Housing NZ	SECTION 45 BLOCK L HUTT	396/252		2502680
Corp	VALLEY SETTLEMENT	390/252		2502680
•		F00/000	LOWER HUTT	
Housing NZ	LOT 3 DP 88576	56B/206	DETONE	2955800
Corp			PETONE	
Housing NZ	LOT 2 DP 86769 AND LOT 10 DP	54B/417		2802460
Corp	86769		PETONE	
Housing NZ	LOT 2 DP 337285	152935		2800430
Corp			LOWER HUTT	
Housing NZ	LOT 1 DP 87377	54D/900		2957650
Corp			LOWER HUTT	



.

AGENCY	LEGAL DESCRIPTION	TITLE REF	ADDRESS	Property ID
Housing NZ Corp	LOT 1 DP 84435	52A/431	PETONE	6000164
Housing NZ Corp	LOT 4 DP 70414 AND LOT 18 DP 18394	39A/134	PETONE	2616670
Housing NZ Corp	LOT 1 DP 337285	152934	LOWER HUTT	2800440
Housing NZ Corp	LOT 2 DP 21346	971/58	ALICETOWN	6000387
Housing NZ Corp	LOT 2 DP 21346	971/58	ALICETOWN	6000388
Housing NZ Corp	LOT 2 DP 21346	971/58	ALICETOWN	6000389
Housing NZ Corp	LOT 2 DP 21346	971/58	ALICETOWN	6000390
Housing NZ Corp	LOT 2 DP 21346	971/58	ALICETOWN	6000391
Housing NZ Corp	LOT 2 DP 21346	971/58	ALICETOWN	6000392
Housing NZ Corp	LOT 2 DP 21346	971/58	ALICETOWN	6000393
Housing NZ Corp	LOT 2 DP 21346	971/58	ALICETOWN	6000394
Housing NZ Corp	SECTION 104 BLOCK III HUTT VALLEY SETTLEMENT	369/277	LOWER HUTT	6000396
Housing NZ Corp	SECTION 10 BLOCK XLIX HUTT VALLEY SETTLEMENT AND LOT 3 DP 9959	556/102	MOERA	6000687
Housing NZ Corp	SECTION 10 BLOCK XLIX HUTT VALLEY SETTLEMENT AND LOT 3 DP 9959	556/102	MOERA	6000688
Housing NZ Corp	SECTION 10 BLOCK XLIX HUTT VALLEY SETTLEMENT AND LOT 3 DP 9959	556/102	MOERA	6000689



AGENCY	LEGAL DESCRIPTION	TITLE REF	ADDRESS	Property ID
Housing NZ Corp	SECTION 10 BLOCK XLIX HUTT VALLEY SETTLEMENT AND LOT 3 DP 9959	556/102	MOERA	6000690
Housing NZ Corp	SECTION 10 BLOCK XLIX HUTT VALLEY SETTLEMENT AND LOT 3 DP 9959	556/102	MOERA	6000691
Housing NZ Corp	SECTION 10 BLOCK XLIX HUTT VALLEY SETTLEMENT AND LOT 3 DP 9959	556/102	MOERA	6000692
Housing NZ Corp	SECTION 10 BLOCK XLIX HUTT VALLEY SETTLEMENT AND LOT 3 DP 9959	556/102	MOERA	6000693
Housing NZ Corp	SECTION 10 BLOCK XLIX HUTT VALLEY SETTLEMENT AND LOT 3 DP 9959	556/102	MOERA	6000694
Housing NZ Corp	SECTION 10 BLOCK XLIX HUTT VALLEY SETTLEMENT AND LOT 3 DP 9959	556/102	MOERA	6000695
Housing NZ Corp	SECTION 10 BLOCK XLIX HUTT VALLEY SETTLEMENT AND LOT 3 DP 9959	556/102	MOERA	6000696
Housing NZ Corp	SECTION 10 BLOCK XLIX HUTT VALLEY SETTLEMENT AND LOT 3 DP 9959	556/102	MOERA	6000697
Housing NZ Corp	SECTION 10 BLOCK XLIX HUTT VALLEY SETTLEMENT AND LOT 3 DP 9959	556/102	MOERA	6000698
Housing NZ Corp	SECTION 10 BLOCK XLIX HUTT VALLEY SETTLEMENT AND LOT 3 DP 9959	556/102	MOERA	6000699



 \sim

 \sim

-- --

· ·-

AGENCY	LEGAL DESCRIPTION	TITLE REF	ADDRESS	Property ID
Housing NZ Corp	SECTION 10 BLOCK XLIX HUTT VALLEY SETTLEMENT AND LOT 3 DP 9959	556/102	MOERA	6000700
Housing NZ Corp	SECTION 10 BLOCK XLIX HUTT VALLEY SETTLEMENT AND LOT 3 DP 9959	556/102	MOERA	6000701
Housing NZ Corp	SECTION 10 BLOCK XLIX HUTT VALLEY SETTLEMENT AND LOT 3 DP 9959	556/102	MOERA	6000702
Housing NZ Corp	SECTION 10 BLOCK XLIX HUTT VALLEY SETTLEMENT AND LOT 3 DP 9959	556/102	MOERA	6000703
Housing NZ Corp	LOT 2 AND PART LOT 1 DP 7388 AND LOT 4 DP 2703	329/168	WELLINGTON	6000018
Housing NZ Corp	LOT 2 AND PART LOT 1 DP 7388 AND LOT 4 DP 2703	329/168	WELLINGTON	6000022
Housing NZ Corp	LOT 1 DP 363050	256859	WELLINGTON	2714810
Housing NZ Corp	LOT 1 DP 363050	256859	WELLINGTON	2714830
Housing NZ Corp	LOT 1 DP 363050	256859	WELLINGTON	2714860
Housing NZ Corp	LOT 1 DP 363050	256859	WELLINGTON	2714700
Housing NZ Corp	LOT 1 DP 363050	256859	WELLINGTON	2714710
Housing NZ Corp	LOT 1 DP 363050	256859	WELLINGTON	2714720
Housing NZ Corp	LOT 1 DP 363050	256859	WELLINGTON	2714740
Housing NZ Corp	LOT 1 DP 363050	256859	WELLINGTON	2714770




AGENCY	LEGAL DESCRIPTION	TITLE	ADDRESS	Property ID
Housing NZ	LOT 1 DP 363050	256859		2714790
Corp			WELLINGTON	
Housing NZ	LOT 1 DP 363050	256859		2714800
Corp			WELLINGTON	
Housing NZ	LOT 1 DP 363050	256859		2714560
Corp			WELLINGTON	
Housing NZ	LOT 1 DP 363050	256859		2714590
Corp			WELLINGTON	
Housing NZ	LOT 1 DP 363050	256859		2714610
Corp			WELLINGTON	
Housing NZ	LOT 1 DP 363050	256859		2714620
Corp			WELLINGTON	
Housing NZ	LOT 1 DP 363050	256859		2714630
Corp			WELLINGTON	
Housing NZ	LOT 1 DP 363050	256859		2714650
Corp			WELLINGTON	
Housing NZ	LOT 1 DP 363050	256859		2714680
Corp			WELLINGTON	
Housing NZ	LOT 1 DP 363050	256859		2714440
Corp			WELLINGTON	
Housing NZ	LOT 1 DP 363050	256859		2714450
Corp			WELLINGTON	
Housing NZ	LOT 1 DP 363050	256859		2714470
Corp	· ·		WELLINGTON	
Housing NZ	LOT 1 DP 363050	256859		2714500
Corp			WELLINGTON	
Housing NZ	LOT 1 DP 363050	256859		2714520
Corp			WELLINGTON	
Housing NZ	LOT 1 DP 363050	256859		2714530
Corp			WELLINGTON	
Housing NZ	LOT 1 DP 363050	256859		2714540
Corp			WELLINGTON	
Housing NZ	LOT 1 DP 363050	256859		2714320
Corp			WELLINGTON	

.



AGENCY	LEGAL DESCRIPTION	TITLE	ADDRESS	Property ID
Housing NZ	LOT 1 DP 363050	256859		2714340
Corp			WELLINGTON	
Housing NZ	LOT 1 DP 363050	256859		2714350
Corp			WELLINGTON	
Housing NZ	LOT 1 DP 363050	256859		2714360
Corp			WELLINGTON	
Housing NZ	LOT 1 DP 363050	256859		2714380
Corp			WELLINGTON	
Housing NZ	LOT 1 DP 363050	256859		2714410
Corp			WELLINGTON	
Housing NZ	LOT 1 DP 363050	256859		2714430
Corp			WELLINGTON	
Housing NZ	LOT 1 DP 363050	256859		2714190
Corp			WELLINGTON	
Housing NZ	LOT 1 DP 363050	256859		2714200
Corp			WELLINGTON	
Housing NZ	LOT 1 DP 363050	256859		2714230
Corp			WELLINGTON	
Housing NZ	LOT 1 DP 363050	256859		2714250
Corp			WELLINGTON	
Housing NZ	LOT 1 DP 363050	256859		2714260
Corp			WELLINGTON	
Housing NZ	LOT 1 DP 363050	256859		2714270
Corp			WELLINGTON	
Housing NZ	LOT 1 DP 363050	256859		2714290
Corp			WELLINGTON	
Housing NZ	LOT 1 DP 363050	256859		2714070
Corp			WELLINGTON	
Housing NZ	LOT 1 DP 363050	256859		2714080
Corp			WELLINGTON	
Housing NZ	LOT 1 DP 363050	256859		2714090
Corp			WELLINGTON	
Housing NZ	LOT 1 DP 363050	256859		2714110
Corp			WELLINGTON	

•••



AGENCY	LEGAL DESCRIPTION	TITLE REF	ADDRESS	Property ID
Housing NZ	LOT 1 DP 363050	256859		2714140
Corp			WELLINGTON	
Housing NZ	LOT 1 DP 363050	256859		2714160
Corp			WELLINGTON	
Housing NZ	LOT 1 DP 363050	256859		2714170
Corp			WELLINGTON	
Housing NZ	LOT 2 DP 363050	256860		2713930
Corp			WELLINGTON	
Housing NZ	LOT 2 DP 363050	256860		2713960
Corp			WELLINGTON	
Housing NZ	LOT 2 DP 363050	256860		2713980
Corp			WELLINGTON	
Housing NZ	LOT 2 DP 363050	256860		2713990
Corp			WELLINGTON	
Housing NZ	LOT 1 DP 363050	256859		2714000
Corp			WELLINGTON	
Housing NZ	LOT 1 DP 363050	256859		2714020
Corp			WELLINGTON	
Housing NZ	LOT 1 DP 363050	256859		2714050
Corp			WELLINGTON	
Housing NZ	LOT 2 DP 363050	256860		2713840
Corp			WELLINGTON	
Housing NZ	LOT 2 DP 363050	256860		2713850
Corp			WELLINGTON	
Housing NZ	LOT 2 DP 363050	256860		2713890
Corp			WELLINGTON	
Housing NZ	LOT 2 DP 363050	256860		2713900
Corp			WELLINGTON	
Housing NZ	LOT 2 DP 363050	256860		2713910
Corp			WELLINGTON	
Housing NZ	LOT 2 AND PART LOT 1 DP 7388	329/168		6000029
Corp	AND LOT 4 DP 2703		WELLINGTON	
Housing NZ	LOT 2 AND PART LOT 1 DP 7388	329/168		6000027
Corp	AND LOT 4 DP 2703			
p			WELLINGTON	

- +



AGENCY	LEGAL DESCRIPTION	TITLE	ADDRESS	Property ID
Housing NZ	LOT 2 DP 8016	48C/375		2590600
Corp			WELLINGTON	
Housing NZ	LOT 2 DP 8016	48C/375		2590630
Corp			WELLINGTON	
Housing NZ	LOT 2 DP 8016	48C/375		2590640
Corp			WELLINGTON	
Housing NZ	LOT 2 DP 8016	48C/375		2590660
Corp			WELLINGTON	
Housing NZ	LOT 2 DP 8016	48C/375		2590670
Corp			WELLINGTON	
Housing NZ	LOT 2 DP 8016	48C/375		2590480
Corp			WELLINGTON	
Housing NZ	LOT 2 DP 8016	48C/375		2590490
Corp			WELLINGTON	
Housing NZ	LOT 2 DP 8016	48C/375		2590510
Corp			WELLINGTON	
Housing NZ	LOT 2 DP 8016	48C/375		2590540
Corp			WELLINGTON	
Housing NZ	LOT 2 DP 8016	48C/375		2590550
Corp			WELLINGTON	
Housing NZ	LOT 2 DP 8016	48C/375		2590570
Corp			WELLINGTON	
Housing NZ	LOT 2 DP 8016	48C/375		2590580
Corp			WELLINGTON	
Housing NZ	LOT 2 DP 8016	48C/375		2590360
Corp			WELLINGTON	
Housing NZ	LOT 2 DP 8016	48C/375		2590370
Corp			WELLINGTON	
Housing NZ	LOT 2 DP 8016	48C/375		2590390
Corp			WELLINGTON	200000
Housing NZ	LOT 2 DP 8016	48C/375		2590400
Corp			WELLINGTON	
Housing NZ	LOT 2 DP 8016	48C/375		2590420
Corp			WELLINGTON	



AGENCY	LEGAL DESCRIPTION	TITLE	ADDRESS	Property ID
Housing NZ	LOT 2 DP 8016	48C/375		2590450
Corp			WELLINGTON	
Housing NZ	LOT 2 DP 8016	48C/375		2590460
Corp			WELLINGTON	
Housing NZ	LOT 2 DP 8016	48C/375		2590220
Corp			WELLINGTON	
Housing NZ	LOT 2 DP 8016	48C/375		2590240
Corp			WELLINGTON	
Housing NZ	LOT 2 DP 8016	48C/375		2590270
Corp			WELLINGTON	
Housing NZ	LOT 2 DP 8016	48C/375		2590280
Corp			WELLINGTON	
Housing NZ	LOT 2 DP 8016	48C/375		2590300
Corp			WELLINGTON	
Housing NZ	LOT 2 DP 8016	48C/375		2590310
Corp			WELLINGTON	
Housing NZ	LOT 2 DP 8016	48C/375		2590330
Corp			WELLINGTON	
Housing NZ	LOT 2 DP 8016	48C/375		2590100
Corp			WELLINGTON	
Housing NZ	LOT 2 DP 8016	48C/375		2590120
Corp			WELLINGTON	
Housing NZ	LOT 2 DP 8016	48C/375	· · · · · · · · · · · · · · · · · · ·	2590130
Corp			WELLINGTON	
Housing NZ	LOT 2 DP 8016	48C/375		2590150
Corp			WELLINGTON	
Housing NZ	LOT 2 DP 8016	48C/375		2590180
Corp			WELLINGTON	
Housing NZ	LOT 2 DP 8016	48C/375		2590190
Corp			WELLINGTON	
Housing NZ	LOT 2 DP 8016	48C/375		2590210
Corp			WELLINGTON	
Housing NZ	LOT 2 DP 8016	48C/375		2589970
Corp			WELLINGTON	

 \sim

AGENCY	LEGAL DESCRIPTION	TITLE	ADDRESS	Property ID
Housing NZ	LOT 2 DP 8016	48C/375		2590000
Corp			WELLINGTON	
Housing NZ	LOT 2 DP 8016	48C/375		2590010
Corp			WELLINGTON	
Housing NZ	LOT 2 DP 8016	48C/375		2590030
Corp			WELLINGTON	
Housing NZ	LOT 2 DP 8016	48C/375		2590040
Corp			WELLINGTON	
Housing NZ	LOT 2 DP 8016	48C/375		2590060
Corp			WELLINGTON	
Housing NZ	LOT 2 DP 8016	48C/375		2590090
Corp			WELLINGTON	
Housing NZ	LOT 2 DP 8016	48C/375		2589850
Corp			WELLINGTON	
Housing NZ	LOT 2 DP 8016	48C/375		2589860
Corp			WELLINGTON	
Housing NZ	LOT 2 DP 8016	48C/375		2589880
Corp			WELLINGTON	
Housing NZ	LOT 2 DP 8016	48C/375		2589910
Corp			WELLINGTON	
Housing NZ	LOT 2 DP 8016	48C/375		2589920
Corp			WELLINGTON	
Housing NZ	LOT 2 DP 8016	48C/375		2589940
Corp			WELLINGTON	
Housing NZ	LOT 2 DP 8016	48C/375		2589950
Corp			WELLINGTON	
Housing NZ	LOT 2 DP 8016	48C/375		2589730
Corp			WELLINGTON	
Housing NZ	LOT 2 DP 8016	48C/375		2589740
Corp			WELLINGTON	
Housing NZ	LOT 2 DP 8016	48C/375		2589760
Corp			WELLINGTON	
Housing NZ	LOT 2 DP 8016	48C/375		2589770
Corp			WELLINGTON	2000770



 \sim

 \sim

·· - __

AGENCY	LEGAL DESCRIPTION	TITLE REF	ADDRESS	Property ID
Housing NZ	LOT 2 DP 8016	48C/375		2589790
Corp			WELLINGTON	·
Housing NZ	LOT 2 DP 8016	48C/375		2589820
Corp			WELLINGTON	
Housing NZ	LOT 2 DP 8016	48C/375		2589830
Corp			WELLINGTON	
Housing NZ	LOT 2 DP 8016	48C/375		2589590
Corp			WELLINGTON	
Housing NZ	LOT 2 DP 8016	48C/375		2589610
Corp			WELLINGTON	
Housing NZ	LOT 2 DP 8016	48C/375		2589640
Corp			WELLINGTON	
Housing NZ	LOT 2 DP 8016	48C/375		2589650
Corp			TE ARO	
Housing NZ	LOT 2 DP 8016	48C/375		2589670
Corp			WELLINGTON	
Housing NZ	LOT 2 DP 8016	48C/375		2589680
Corp			WELLINGTON	
Housing NZ	LOT 2 DP 8016	48C/375		2589700
Corp			WELLINGTON	
Housing NZ	LOT 2 DP 8016	48C/375		2589510
Corp			WELLINGTON	
Housing NZ	LOT 2 DP 8016	48C/375		2589520
Corp			WELLINGTON	
Housing NZ	LOT 2 DP 8016	48C/375		2589550
Corp			WELLINGTON	
Housing NZ	LOT 2 DP 8016	48C/375		2589560
Corp			WELLINGTON	
Housing NZ	LOT 2 DP 8016	48C/375		2589580
Corp			WELLINGTON	
Housing NZ	LOT 2 DP 8016	48C/375		2552750
Corp			WELLINGTON	2002100
Housing NZ	LOT 2 AND PART LOT 1 DP 7388	256859		2550160
Corp	AND LOT 4 DP 2703		WELLINGTON	2000100
P			WELLINGTON	

AGENCY	LEGAL DESCRIPTION	TITLE REF	ADDRESS	Property ID
Housing NZ Corp	LOT 2 AND PART LOT 1 DP 7388 AND LOT 4 DP 2703	256859	WELLINGTON	2550580
Housing NZ Corp	LOT 2 AND PART LOT 1 DP 7388 AND LOT 4 DP 2703	329/168	WELLINGTON	6000030
Housing NZ Corp	LOT 2 AND PART LOT 1 DP 7388 AND LOT 4 DP 2703	329/168	WELLINGTON	6000037
Housing NZ Corp	LOT 2 AND PART LOT 1 DP 7388 AND LOT 4 DP 2703	329/168	WELLINGTON	6000035
Housing NZ Corp	LOT 2 AND PART LOT 1 DP 7388 AND LOT 4 DP 2703	329/168	WELLINGTON	6000034
Housing NZ Corp	LOT 2 AND PART LOT 1 DP 7388 AND LOT 4 DP 2703	329/168	WELLINGTON	6000031
Housing NZ Corp	LOT 2 DP 8016	48C/375	WELLINGTON	6000045
Housing NZ Corp	LOT 2 AND PART LOT 1 DP 7388 AND LOT 4 DP 2703	329/168	WELLINGTON	6000026
Housing NZ	LOT 2 AND PART LOT 1 DP 7388 AND LOT 4 DP 2703	329/168	WELLINGTON	6000025
Housing NZ Corp	LOT 2 AND PART LOT 1 DP 7388 AND LOT 4 DP 2703	329/168	WELLINGTON	6000044
Housing NZ Corp	LOT 2 AND PART LOT 1 DP 7388 AND LOT 4 DP 2703	329/168	WELLINGTON	6000033
Housing NZ Corp	LOT 2 AND PART LOT 1 DP 7388 AND LOT 4 DP 2703	329/168	WELLINGTON	6000024
Housing NZ Corp	LOT 2 AND PART LOT 1 DP 7388 AND LOT 4 DP 2703	329/168	WELLINGTON	6000042
Housing NZ Corp	LOT 2 AND PART LOT 1 DP 7388 AND LOT 4 DP 2703	329/168	WELLINGTON	6000041
Housing NZ Corp	LOT 2 AND PART LOT 1 DP 7388 AND LOT 4 DP 2703	329/168	WELLINGTON	6000040



335

- -

AGENCY	LEGAL DESCRIPTION	TITLE	ADDRESS	Property ID
Housing NZ	LOT 2 AND PART LOT 1 DP 7388	329/168		6000021
Corp	AND LOT 4 DP 2703		WELLINGTON	
Housing NZ	LOT 2 AND PART LOT 1 DP 7388	329/168	- <u>-</u>	6000032
Corp	AND LOT 4 DP 2703		WELLINGTON	
Housing NZ	LOT 2 AND PART LOT 1 DP 7388	329/168		6000039
Corp	AND LOT 4 DP 2703		WELLINGTON	
Housing NZ	LOT 2 DP 8016	48C/375		2589570
Corp			WELLINGTON	
Housing NZ	LOT 2 DP 8016	48C/375		2589600
Corp			WELLINGTON	
Housing NZ	LOT 2 DP 8016	48C/375		2589660
Corp			WELLINGTON	
Housing NZ	LOT 2 DP 8016	48C/375		2589690
Corp		100/077	WELLINGTON	
Housing NZ	LOT 2 DP 8016	48C/375	MELLINGTON	2589750
Corp Housing NZ	LOT 2 DP 8016	400/075	WELLINGTON	0500700
Corp	LOT 2 DP 8016	48C/375	WELLINGTON	2589780
Housing NZ	LOT 2 DP 8016	48C/375	WELLINGTON	2589840
Corp		400/373	WELLINGTON	2389840
Housing NZ	LOT 2 DP 8016	48C/375		2589870
Corp			WELLINGTON	2000010
Housing NZ	LOT 2 DP 8016	48C/375		2589930
Corp			WELLINGTON	
Housing NZ	LOT 2 DP 8016	48C/375		2589960
Corp			WELLINGTON	
Housing NZ	LOT 2 DP 8016	48C/375		2590050
Corp			WELLINGTON	
Housing NZ	LOT 2 DP 8016	48C/375		2590110
Corp			WELLINGTON	
Housing NZ	LOT 2 DP 8016	48C/375		2590140
Corp		400/075	WELLINGTON	
Housing NZ	LOT 2 DP 8016	48C/375		2590200
Corp			WELLINGTON	

-- -

AGENCY	LEGAL DESCRIPTION	TITLE	ADDRESS	Property ID
Housing NZ	LOT 2 DP 8016	48C/375		2590230
Corp			WELLINGTON	
Housing NZ	LOT 2 DP 8016	48C/375		2590320
Corp			WELLINGTON	
Housing NZ	LOT 2 DP 8016	48C/375		2590380
Corp			WELLINGTON	
Housing NZ	LOT 2 DP 8016	48C/375		2590410
Corp			WELLINGTON	•
Housing NZ	LOT 2 DP 8016	48C/375		2590470
Corp			WELLINGTON	
Housing NZ	LOT 2 DP 8016	48C/375		2590500
Corp			WELLINGTON	
Housing NZ	LOT 2 DP 8016	48C/375		2590590
Corp			WELLINGTON	
Housing NZ	LOT 2 DP 8016	48C/375		2590650
Corp			WELLINGTON	
Housing NZ	LOT 2 DP 363050	256860		2713830
Corp			WELLINGTON	
Housing NZ	LOT 2 DP 363050	256860		2713860
Corp			WELLINGTON	
Housing NZ	LOT 2 DP 363050	256860		2713880
Corp			WELLINGTON	
Housing NZ	LOT 2 DP 363050	256860		2713920
Corp			WELLINGTON	
Housing NZ	LOT 2 DP 363050	256860	······	2713970
Corp			WELLINGTON	
Housing NZ	LOT 1 DP 363050	256859		2714010
Corp			WELLINGTON	
Housing NZ	LOT 1 DP 363050	256859		2714030
Corp			WELLINGTON	
Housing NZ	LOT 1 DP 363050	256859		2714060
Corp			WELLINGTON	
Housing NZ	LOT 1 DP 363050	256859		2714100
Corp			WELLINGTON	



AGENCY	LEGAL DESCRIPTION	TITLE	ADDRESS	Property ID
Housing NZ	LOT 1 DP 363050	256859		2714150
Corp			WELLINGTON	
Housing NZ	LOT 1 DP 363050	256859		2714180
Corp			WELLINGTON	
Housing NZ	LOT 1 DP 363050	256859		2714210
Corp			WELLINGTON	
Housing NZ	LOT 1 DP 363050	256859		2714240
Corp			WELLINGTON	
Housing NZ	LOT 1 DP 363050	256859		2714280
Corp			WELLINGTON	
Housing NZ	LOT 1 DP 363050	256859		2714330
Corp			WELLINGTON	
Housing NZ	LOT 1 DP 363050	256859	· · · · · · · · · · · · · · · · · · ·	2714370
Corp			WELLINGTON	
Housing NZ	LOT 1 DP 363050	256859		2714390
Corp			WELLINGTON	
Housing NZ	LOT 1 DP 363050	256859		2714420
Corp			WELLINGTON	
Housing NZ	LOT 1 DP 363050	256859		2714460
Corp			WELLINGTON	
Housing NZ	LOT 1 DP 363050	256859		2714510
Corp			WELLINGTON	
Housing NZ	LOT 1 DP 363050	256859		2714550
Corp			WELLINGTON	
Housing NZ	LOT 1 DP 363050	256859		2714570
Corp			WELLINGTON	
Housing NZ	LOT 1 DP 363050	256859		2714600
Corp			WELLINGTON	
Housing NZ	LOT 1 DP 363050	256859		2714640
Corp			WELLINGTON	
Housing NZ	LOT 1 DP 363050	256859		2714690
Corp			WELLINGTON	
Housing NZ	LOT 1 DP 363050	256859		2714730
Corp			WELLINGTON	2.1.1.50



AGENCY	LEGAL DESCRIPTION	TITLE	ADDRESS	Property ID
Housing NZ	LOT 1 DP 363050	256859		2714750
Corp			WELLINGTON	
Housing NZ	LOT 1 DP 363050	256859		2714780
Corp			WELLINGTON	
Housing NZ	LOT 1 DP 363050	256859		2714820
Corp			WELLINGTON	
Housing NZ	LOT 2 DP 363050	256860		2714870
Corp			WELLINGTON	
Housing NZ	LOT 2 AND PART LOT 1 DP 7388	329/168		6000020
Corp	AND LOT 4 DP 2703		WELLINGTON	
Housing NZ	LOT 2 AND PART LOT 1 DP 7388	329/168		6000019
Corp	AND LOT 4 DP 2703		WELLINGTON	
Housing NZ	LOT 2 AND PART LOT 1 DP 7388	256859		2550400
Corp	AND LOT 4 DP 2703	200000		2000400
•	LOT 2 DP 8016	400/075	WELLINGTON	0500500
Housing NZ	LUT 2 DP 8016	48C/375	WELLINGTON	2589530
Corp Housing NZ	LOT 2 DP 8016	48C/375	WELLINGTON	0500540
Corp	LOT 2 DF 8018	400/375	WELLINGTON	2589540
Housing NZ	LOT 2 DP 8016	48C/375		2580620
Corp		400/375	WELLINGTON	2589620
Housing NZ	LOT 2 DP 8016	48C/375		2589630
Corp		400/375	WELLINGTON	2569630
Housing NZ	LOT 2 DP 8016	48C/375		2589710
Corp	LOT 2 DF 8010	400/375	WELLINGTON	2569710
Housing NZ	LOT 2 DP 8016	48C/375	WELLINGTON	2589720
Corp		400/373	WELLINGTON	2369720
Housing NZ	LOT 2 DP 8016	48C/375		2589800
Corp			WELLINGTON	2009000
Housing NZ	LOT 2 DP 8016	48C/375		2589810
Corp			WELLINGTON	2009010
Housing NZ	LOT 2 DP 8016	48C/375		2589890
Corp			WELLINGTON	2003030
Housing NZ	LOT 2 DP 8016	48C/375		2589900
Corp			WELLINGTON	2003900
<u>Join</u>				

CX.

AGENCY	LEGAL DESCRIPTION	TITLE REF	ADDRESS	Property ID
Housing NZ	LOT 2 DP 8016	48C/375		2589980
Corp			WELLINGTON	
Housing NZ	LOT 2 DP 8016	48C/375		2589990
Corp			WELLINGTON	
Housing NZ	LOT 2 DP 8016	48C/375		2590070
Corp			WELLINGTON	
Housing NZ	LOT 2 DP 8016	48C/375		2590080
Corp			WELLINGTON	
Housing NZ	LOT 2 DP 8016	48C/375		2590160
Corp			WELLINGTON	
Housing NZ	LOT 2 DP 8016	48C/375		2590170
Corp			WELLINGTON	
Housing NZ	LOT 2 DP 8016	48C/375		2590250
Corp			WELLINGTON	
Housing NZ	LOT 2 DP 8016	48C/375		2590260
Corp			WELLINGTON	
Housing NZ	LOT 2 DP 8016	48C/375		2590340
Corp			WELLINGTON	
Housing NZ	LOT 2 DP 8016	48C/375		2590350
Corp			WELLINGTON	
Housing NZ	LOT 2 DP 8016	48C/375		2590430
Corp			WELLINGTON	
Housing NZ	LOT 2 DP 8016	48C/375		2590440
Corp			WELLINGTON	
Housing NZ	LOT 2 DP 8016	48C/375		2590520
Corp			WELLINGTON	
Housing NZ	LOT 2 DP 8016	48C/375		2590530
Corp			WELLINGTON	
Housing NZ	LOT 2 DP 8016	48C/375		2590610
Corp			WELLINGTON	
Housing NZ	LOT 2 DP 8016	48C/375		2590620
Corp			WELLINGTON	1
Housing NZ	LOT 2 AND PART LOT 1 DP 7388	329/168		6000028
Corp	AND LOT 4 DP 2703		WELLINGTON	



AGENCY	LEGAL DESCRIPTION	TITLE REF	ADDRESS	Property ID
Housing NZ Corp	LOT 2 DP 363050	256860	WELLINGTON	2713870
Housing NZ Corp	LOT 2 DP 363050	256860	WELLINGTON	2713950
Housing NZ Corp	LOT 1 DP 363050	256859	WELLINGTON	2714040
Housing NZ Corp	LOT 1 DP 363050	256859	WELLINGTON	2714130
Housing NZ Corp	LOT 1 DP 363050	256859	WELLINGTON	2714220
Housing NZ Corp	LOT 1 DP 363050	256859	WELLINGTON	2714310
Housing NZ Corp	LOT 1 DP 363050	256859	WELLINGTON	2714400
Housing NZ Corp	LOT 1 DP 363050	256859	WELLINGTON	2714490
Housing NZ Corp	LOT 1 DP 363050	256859	WELLINGTON	2714580
Housing NZ Corp	LOT 1 DP 363050	256859	WELLINGTON	2714670
Housing NZ Corp	LOT 1 DP 363050	256859	WELLINGTON	2714760
Housing NZ Corp	LOT 1 DP 363050	256859	WELLINGTON	2714850
Housing NZ Corp	LOT 2 AND PART LOT 1 DP 7388 AND LOT 4 DP 2703	329/168	WELLINGTON	6000017
Housing NZ Corp	LOT 2 AND PART LOT 1 DP 7388 AND LOT 4 DP 2703	329/168	WELLINGTON	6000038
Housing NZ Corp	LOT 2 DP 8016	48C/375	WELLINGTON	2590020
Housing NZ Corp	LOT 2 DP 8016	48C/375	WELLINGTON	2590290
Housing NZ Corp	LOT 2 DP 8016	48C/375	WELLINGTON	2590560



AGENCY	LEGAL DESCRIPTION	TITLE REF	ADDRESS	Property ID
Housing NZ	LOT 2 DP 363050	256860		2713940
Corp			WELLINGTON	
Housing NZ	LOT 1 DP 363050	256859		2714120
Corp			WELLINGTON	
Housing NZ	LOT 1 DP 363050	256859		2714300
Corp			WELLINGTON	
Housing NZ	LOT 1 DP 363050	256859		2714480
Corp			WELLINGTON	
Housing NZ	LOT 1 DP 363050	256859		2714660
Corp			WELLINGTON	
Housing NZ	LOT 1 DP 363050	256859		2714840
Corp			WELLINGTON	
Housing NZ	LOT 2 AND PART LOT 1 DP 7388	329/168		6000023
Corp	AND LOT 4 DP 2703		WELLINGTON	
Housing NZ	LOT 2 DP 8016	48C/375		6000046
Corp			WELLINGTON	
Housing NZ	LOT 2 DP 8016	48C/375		6000047
Corp			WELLINGTON	
Housing NZ	LOT 2 DP 8016	48C/375	· · · · · · · · · · · · · · · · · · ·	6000048
Corp			WELLINGTON	
Housing NZ	LOT 2 DP 8016	48C/375		6000049
Corp			WELLINGTON	
Housing NZ	LOT 2 DP 8016	48C/375		6000050
Corp			WELLINGTON	
Housing NZ	LOT 2 DP 8016	48C/375		6000051
Corp			WELLINGTON	
Housing NZ	LOT 2 DP 8016	48C/375		6000052
Corp			WELLINGTON	
Housing NZ	LOT 2 DP 8016	48C/375		6000053
Corp			WELLINGTON	
Housing NZ	LOT 2 DP 8016	48C/375		6000054
Corp			WELLINGTON	
Housing NZ	LOT 2 DP 8016	48C/375		6000055
Corp			WELLINGTON	



342

---- -

 \sim

AGENCY	LEGAL DESCRIPTION	TITLE REF	ADDRESS	Property ID
Housing NZ Corp	LOT 2 DP 8016	48C/375	WELLINGTON	6000056
Housing NZ Corp	LOT 2 DP 8016	48C/375	WELLINGTON	6000057
Housing NZ Corp	LOT 2 DP 8016	48C/375	WELLINGTON	6000058
Housing NZ Corp	LOT 2 DP 8016	48C/375	WELLINGTON	6000059
Housing NZ Corp	LOT 2 DP 8016	48C/375	WELLINGTON	6000060
Housing NZ Corp	LOT 2 AND PART LOT 1 DP 7388 AND LOT 4 DP 2703	329/168	WELLINGTON	6000065
Housing NZ Corp	LOT 5 DP 56585	26B/261	NEWLANDS	2805030
Housing NZ Corp	LOT 5 DP 56585	26B/261	NEWLANDS	2805040
Housing NZ Corp	LOT 2 DP 340047	164518	NEWTOWN	2695130
Housing NZ Corp	LOT 2 DP 340047	164518	NEWTOWN	2695160
Housing NZ Corp	LOT 2 DP 340047	164518	NEWTOWN	2695180
Housing NZ Corp	LOT 2 DP 340047	164518	NEWTOWN	2695190
Housing NZ Corp	LOT 2 DP 340047	164518	MT COOK	2695210
Housing NZ Corp	LOT 2 DP 340047	164518	NEWTOWN	2695220
Housing NZ Corp	LOT 2 DP 340047	164518	NEWTOWN	2695250
Housing NZ Corp	LOT 2 DP 340047	164518	NEWTOWN	2695010
Housing NZ Corp	LOT 2 DP 340047	164518	NEWTOWN	2695030



AGENCY	LEGAL DESCRIPTION	TITLE	ADDRESS	Property ID
Housing NZ	LOT 2 DP 340047	164518		2695040
Corp			NEWTOWN	
Housing NZ	LOT 2 DP 340047	164518		2695070
Corp			NEWTOWN	
Housing NZ	LOT 2 DP 340047	164518		2695090
Corp			NEWTOWN	
Housing NZ	LOT 2 DP 340047	164518		2695100
Corp			NEWTOWN	
Housing NZ	LOT 2 DP 340047	164518		2695120
Corp			NEWTOWN	
Housing NZ	LOT 2 DP 340047	164518		2694890
Corp			MT COOK	
Housing NZ	LOT 2 DP 340047	164518		2694910
Corp			NEWTOWN	
Housing NZ	LOT 2 DP 340047	164518		2694920
Corp			NEWTOWN	
Housing NZ	LOT 2 DP 340047	164518		2694940
Corp			NEWTOWN	
Housing NZ	LOT 2 DP 340047	164518		2694960
Corp			NEWTOWN	
Housing NZ	LOT 2 DP 340047	164518		2694980
Corp			NEWTOWN	
Housing NZ	LOT 2 DP 340047	164518		2695000
Corp			NEWTOWN	
Housing NZ	LOT 2 DP 340047	164518		2694760
Corp			мт соок	
Housing NZ	LOT 2 DP 340047	164518		2694770
Corp			мт соок	
Housing NZ	LOT 2 DP 340047	164518		2694800
Corp			МТ СООК	200,000
Housing NZ	LOT 2 DP 340047	164518		2694820
Corp			МТ СООК	2004020
Housing NZ	LOT 2 DP 340047	164518		2694830
Corp			мт соок	2004000

· -- -- -



AGENCY	LEGAL DESCRIPTION	TITLE	ADDRESS	Property ID
Housing NZ	LOT 2 DP 340047	164518		2694850
Corp			MT COOK	
Housing NZ	LOT 2 DP 340047	164518		2694860
Corp			MT COOK	
Housing NZ	LOT 2 DP 340047	164518		2694730
Corp			MT COOK	
Housing NZ	LOT 2 DP 340047	164518		2694740
Corp			MT COOK	
Housing NZ	LOT 4 DP 83012	49C/665		2643310
Corp			WILTON	
Housing NZ	LOT 2 DP 26409	D2/170		2643340
Corp			WILTON	
Housing NZ	LOT 2 DP 83012	49C/663		2643300
Corp			WILTON	
Housing NZ	LOT 119 DP 16505	45C/246		2623190
Corp			KHANDALLAH	
Housing NZ	LOT 1 DP 89711	57A/889		2602250
Corp			WILTON	
Housing NZ	LOT 1 DP 15402	51C/935		2602090
Corp			WILTON	
Housing NZ	LOT 1 DP 15402	51C/935		2602100
Corp			WILTON	
Housing NZ	LOT 1 DP 89524	57A/517		2599190
Corp			KHANDALLAH	
Housing NZ	LOT 4 DP 89524	57A/520	• · · · · · · · · · · · · · · · · · · ·	2599220
Corp			KHANDALLAH	
Housing NZ	LOT 2 DP 90557	57D/633		2599240
Corp			KHANDALLAH	
Housing NZ	LOT 2 DP 83437	50 B /883		2585640
Corp			NGAIO	
Housing NZ	LOT 18 DP 19071	47D/470	·····	2587650
Corp			NGAIO	
Housing NZ	LOT 2 DP 89705	57A/841		2585620
Corp			NGAIO	



 \sim

AGENCY	LEGAL DESCRIPTION	TITLE	ADDRESS	Property ID
Housing NZ	LOT 42 BLOCK IV DP 2424	48C/111		2575130
Corp			KHANDALLAH	
Housing NZ	LOT 1 DP 90643	58C/73		2576500
Corp			NORTHLAND	
Housing NZ	LOT 2 DP 88864	56B/954		2566680
Corp			KHANDALLAH	
Housing NZ	LOT 1 DP 88864	56B/953		2566670
Corp			KHANDALLAH	
Housing NZ	LOT 13 DP 19955	46B/91		2562690
Corp			KHANDALLAH	
Housing NZ	LOT 14 DP 20350	46B/610		2562770
Corp			KHANDALLAH	
Housing NZ	LOT 12 DP 20350	46C/343		2562790
Corp			KHANDALLAH	
Housing NZ	LOT 25 DP 20350	46B/289		2562970
Corp			KHANDALLAH	
Housing NZ	LOT 2 DP 86393	54A/609		2562100
Corp			KHANDALLAH	
Housing NZ	LOT 1 DP 20265	45C/247		2562410
Corp			KHANDALLAH	
Housing NZ	LOT 15 DP 19955	45C/252		2562670
Corp			KHANDALLAH	
Housing NZ	LOT 2 DP 90540	58A/819		2561660
Corp			KHANDALLAH	
Housing NZ	LOT 1 DP 90540	58A/818		2561670
Corp			KHANDALLAH	
Housing NZ	PART LOT 17 DP 13918	48C/945		2561780
Corp			KHANDALLAH	
Housing NZ	LOT 2 DP 29907	6C/450		2562080
Corp			KHANDALLAH	
Housing NZ	LOT 12 DP 19956	45C/262		2557250
Corp			NORTHLAND	
Housing NZ	LOT 1 DP 90443	57D/535		2557370
Corp			NORTHLAND	

_ .___ .._

-

346

 \frown

AGENCY	LEGAL DESCRIPTION	TITLE	ADDRESS	Property ID
Housing NZ	LOT 47 DP 2226	406/9	-	2503710
Corp			NORTHLAND	
Housing NZ	FL 2 DP 83524 LOT 2 DP 83522	50D/78		2803230
Corp			NEWTOWN	
Housing NZ	LOT 1 DP 83522	50D/73		2803250
Corp			NEWTOWN	
Housing NZ	LOT 3 DP 4627	276/36		1197510
Corp			NEWTOWN	
Housing NZ	LOT 2 DP 90541	58A/821		2557200
Corp			NORTHLAND	
Housing NZ	LOT 2 DP 90443	57D/536		2557360
Corp			NORTHLAND	
Housing NZ	LOT 2 DP 85829	53C/513		2561740
Corp			KHANDALLAH	
Housing NZ	LOT 3 DP 13918	45C/250		2561870
Corp			KHANDALLAH	
Housing NZ	LOT 34 DP 13918	48C/110		2562720
Corp			KHANDALLAH	
Housing NZ	LOT 2 DP 90643	58C/74		2576490
Corp			NORTHLAND	
Housing NZ	LOT 1 DP 89705	57A/840		2585630
Corp			NGAIO	
Housing NZ	LOT 2 DP 20488	45C/331		2592100
Corp			WILTON	
Housing NZ	LOT 2 DP 89524	57A/518		2599200
Corp			KHANDALLAH	
Housing NZ	LOT 3 DP 90557	57D/634		2599230
Corp			KHANDALLAH	
Housing NZ	LOT 1 DP 90557	57D/632		2599250
Corp			KHANDALLAH	
Housing NZ	LOT 2 DP 20613	48C/120		2599280
Corp			NORTHLAND	
Housing NZ	LOT 2 DP 89711	57A/890		2602240
Corp			WILTON	



-

AGENCY	LEGAL DESCRIPTION	TITLE	ADDRESS	Property ID
Housing NZ	LOT 3 DP 83012	49C/664		2643320
Corp			WILTON	
Housing NZ	LOT 2 DP 340047	164518		2694750
Corp			MT COOK	
Housing NZ	LOT 2 DP 340047	164518		2694780
Corp			MT COOK	
Housing NZ	LOT 2 DP 340047	164518		2694810
Corp			MT COOK	
Housing NZ	LOT 2 DP 340047	164518		2694840
Corp			MT COOK	
Housing NZ	LOT 2 DP 340047	164518		2694870
Corp			MT COOK	
Housing NZ	LOT 2 DP 340047	164518	· · · · · · · · · · · · · · · · · · ·	2694900
Corp			NEWTOWN	
Housing NZ	LOT 2 DP 340047	164518		2694930
Corp			NEWTOWN	
Housing NZ	LOT 2 DP 340047	164518		2694950
Corp			NEWTOWN	
Housing NZ	LOT 2 DP 340047	164518		2694990
Corp			NEWTOWN	
Housing NZ	LOT 2 DP 340047	164518		2695020
Corp			NEWTOWN	
Housing NZ	LOT 2 DP 340047	164518		2695050
Corp			NEWTOWN	
Housing NZ	LOT 2 DP 340047	164518		2695080
Corp			NEWTOWN	
Housing NZ	LOT 2 DP 340047	164518		2695110
Corp			NEWTOWN	
Housing NZ	LOT 2 DP 340047	164518		2695140
Corp			NEWTOWN	
Housing NZ	LOT 2 DP 340047	164518		2695170
Corp			NEWTOWN	
Housing NZ	LOT 2 DP 340047	164518		2695200
Corp			NEWTOWN	

AGENCY	LEGAL DESCRIPTION	TITLE	ADDRESS	Property ID
Housing NZ Corp	LOT 2 DP 340047	164518	NEWTOWN	2695230
Housing NZ Corp	LOT 2 DP 340047	164518	NEWTOWN	2695260
Housing NZ Corp	LOT 1 DP 90541	58A/820	NORTHLAND	2557190
Housing NZ Corp	LOT 1 DP 85829	53C/512	KHANDALLAH	2561730
Housing NZ Corp	LOT 3 DP 19387	25D/954	WILTON	2596360
Housing NZ Corp	LOT 3 DP 89524	57A/519	KHANDALLAH	2599210
Housing NZ Corp	LOT 2 DP 340047	164518	MT COOK	2694790
Housing NZ Corp	LOT 2 DP 340047	164518	NEWTOWN	2694880
Housing NZ Corp	LOT 2 DP 340047	164518	NEWTOWN	2694970
Housing NZ Corp	LOT 2 DP 340047	164518	NEWTOWN	2695060
Housing NZ Corp	LOT 2 DP 340047	164518	NEWTOWN	2695150
Housing NZ Corp	LOT 2 DP 340047	164518	NEWTOWN	2695240
Housing NZ Corp	LOT 1 DP 83195	50B/256	BERHAMPORE	2633030
Housing NZ Corp	LOT 1 DP 83195	50B/256	BERHAMPORE	2632880
Housing NZ Corp	LOT 1 DP 83195	50B/256	BERHAMPORE	2632890
Housing NZ Corp	LOT 1 DP 83195	50B/256	BERHAMPORE	2632930
Housing NZ Corp	LOT 1 DP 83195	50B/256	BERHAMPORE	2632940



-- -

AGENCY	LEGAL DESCRIPTION	TITLE	ADDRESS	Property ID
Housing NZ	LOT 1 DP 83195	50B/256		2632950
Corp			BERHAMPORE	
Housing NZ	LOT 1 DP 83195	50B/256		2632970
Corp			BERHAMPORE	
Housing NZ	LOT 1 DP 83195	50B/256		2632980
Corp			BERHAMPORE	
Housing NZ	LOT 1 DP 83195	50B/256		2632820
Corp			BERHAMPORE	
Housing NZ	LOT 1 DP 83195	50B/256		2632830
Corp			BERHAMPORE	
Housing NZ	LOT 1 DP 83195	50B/256		2632840
Corp			BERHAMPORE	
Housing NZ	LOT 1 DP 83195	50B/256		2632850
Corp			BERHAMPORE	
Housing NZ	LOT 1 DP 83195	50B/256		2632860
Corp			BERHAMPORE	
Housing NZ	LOT 2 DP 57300	50A/938		2580420
Corp			BERHAMPORE	
Housing NZ	LOT 2 DP 57300	50A/938		2580430
Corp			BERHAMPORE	
Housing NZ	LOT 2 DP 57300	50A/938		2580450
Corp			BERHAMPORE	
Housing NZ	LOT 2 DP 57300	50A/938		2580460
Corp			BERHAMPORE	
Housing NZ	LOT 2 DP 57300	50A/938		2580500
Corp			BERHAMPORE	
Housing NZ	LOT 2 DP 57300	50A/938		2580280
Corp			BERHAMPORE	
Housing NZ	LOT 2 DP 57300	50A/938		2580320
Corp			BERHAMPORE	
Housing NZ	LOT 2 DP 57300	50A/938		2580330
Corp			BERHAMPORE	
Housing NZ	LOT 2 DP 57300	50A/938		2580340
Corp			BERHAMPORE	



AGENCY	LEGAL DESCRIPTION	TITLE	ADDRESS	Property ID
Housing NZ	LOT 2 DP 57300	50A/938		2580360
Corp			BERHAMPORE	
Housing NZ	LOT 2 DP 57300	50A/938		2580370
Corp			BERHAMPORE	
Housing NZ	LOT 2 DP 57300	50A/938		2580410
Corp			BERHAMPORE	
Housing NZ	LOT 2 DP 57300	50A/938		2580160
Corp			BERHAMPORE	
Housing NZ	LOT 2 DP 57300	50A/938		2580180
Corp			BERHAMPORE	
Housing NZ	LOT 2 DP 57300	50A/938		2580190
Corp			BERHAMPORE	
Housing NZ	LOT 2 DP 57300	50A/938		2580240
Corp			BERHAMPORE	
Housing NZ	LOT 2 DP 57300	50A/938		2580250
Corp			BERHAMPORE	
Housing NZ	LOT 2 DP 57300	50A/938		2580270
Corp			BERHAMPORE	
Housing NZ	LOT 2 DP 57300	50A/938		2580050
Corp			BERHAMPORE	
Housing NZ	LOT 2 DP 57300	50A/938		2580060
Corp			BERHAMPORE	
Housing NZ	LOT 2 DP 57300	50A/938		2580070
Corp			BERHAMPORE	
Housing NZ	LOT 2 DP 57300	50A/938		2580090
Corp			BERHAMPORE	
Housing NZ	LOT 2 DP 57300	50A/938		2580100
Corp			BERHAMPORE	
Housing NZ	LOT 2 DP 57300	50A/938		2580140
Corp			BERHAMPORE	
Housing NZ	LOT 2 DP 57300	50A/938		2580150
Corp			BERHAMPORE	
Housing NZ	LOT 57 DP 1892	407/179		2520060
Corp			ISLAND BAY	

- - - - ----

---- .

- CSC

·· · _ _ -

LEGAL DESCRIPTION	TITLE	ADDRESS	Property ID
LOT 4 DP 2403	202/81		2520090
		BERHAMPORE	
LOT 8 DP 1681	181/170		2520110
		NEWTOWN	
LOT 18 DP 8065	379/90		2504240
		VOGELTOWN	
PART LOT 3 DP 9591	37A/285		2503860
		ISLAND BAY	
LOT 13 BLOCK II DP 1810	363/269		2501460
		VOGELTOWN	
LOT 2 DP 57300	50A/938		600002
		WELLINGTON	
LOT 2 DP 57300	50A/938		6000003
		BERHAMPORE	
LOT 1 DP 90162	57C/804		2805490
		NEWTOWN	
LOT 2 DP 12121	606/13		2806090
		ISLAND BAY	
LOT 2 DP 57300	50A/938		6000004
		WELLINGTON	
LOT 2 DP 57300	50A/938		6000005
		WELLINGTON	
LOT 2 DP 57300	50A/938		6000006
		WELLINGTON	
LOT 1 DP 83195	50B/256		6000007
		WELLINGTON	
LOT 1 DP 316161	63189		2804770
		BERHAMPORE	2001110
LOT 1 DP 316161	63189		2804790
		BEBHAMPOBE	2004700
LOT 1 DP 316161	63189		2804800
		BEBHAMPOBE	2004000
LOT 1 DP 316161	63189		2804650
		BEBHAMPORE	2004000
	LOT 4 DP 2403 LOT 8 DP 1681 LOT 18 DP 8065 PART LOT 3 DP 9591 LOT 13 BLOCK II DP 1810 LOT 2 DP 57300	REFLOT 4 DP 2403202/81LOT 8 DP 1681181/170LOT 8 DP 1681181/170LOT 18 DP 8065379/90PART LOT 3 DP 959137A/285LOT 13 BLOCK II DP 1810363/269LOT 2 DP 5730050A/938LOT 2 DP 5730050A/938LOT 2 DP 5730050A/938LOT 2 DP 12121606/13LOT 2 DP 5730050A/938LOT 1 DP 31616163189LOT 1 DP 31616163189LOT 1 DP 31616163189	REF REF LOT 4 DP 2403 202/81 BERHAMPORE 181/170 LOT 8 DP 1681 181/170 LOT 18 DP 8065 379/90 VOGELTOWN VOGELTOWN PART LOT 3 DP 9591 37A/285 ISLAND BAY ISLAND BAY LOT 13 BLOCK II DP 1810 363/269 VOGELTOWN VOGELTOWN LOT 2 DP 57300 50A/938 LOT 1 DP 90162 57C/804 LOT 2 DP 57300 50A/938 BERHAMPORE NEWTOWN LOT 2 DP 57300 50A/938 UOT 2 DP 57300 50A/938 LOT 2 DP 57300 50A/938 LOT 2 DP 57300 50A/938 VELLINGTON LOT 2 DP 57300 LOT 2 DP 57300 50A/938 WELLINGTON LOT 2 DP 57300 LOT 1 DP 316161 63189 BERHAMPORE LOT 1 DP 316161



AGENCY	LEGAL DESCRIPTION	TITLE	ADDRESS	Property ID
Housing NZ	LOT 1 DP 316161	63189		2804670
Corp			BERHAMPORE	
Housing NZ	LOT 1 DP 316161	63189		2804680
Corp			BERHAMPORE	
Housing NZ	LOT 1 DP 316161	63189		2804700
Corp			BERHAMPORE	
Housing NZ	LOT 1 DP 316161	63189		2804710
Corp			BERHAMPORE	
Housing NZ	LOT 1 DP 316161	63189		2804730
Corp			BERHAMPORE	
Housing NZ	PART LOT 1 DP 22173	50C/264		2804040
Corp			BERHAMPORE	
Housing NZ	PART LOT 1 DP 22173	50C/264		2804070
Corp		4	BERHAMPORE	
Housing NZ	PART LOT 1 DP 22173	50C/264		2804080
Corp			BERHAMPORE	
Housing NZ	PART LOT 1 DP 22173	50C/264		2804100
Corp			BERHAMPORE	
Housing NZ	PART LOT 1 DP 22173	50C/264		2804110
Corp			BERHAMPORE	
Housing NZ	PART LOT 1 DP 22173	50C/264		2803900
Corp			BERHAMPORE	
Housing NZ	PART LOT 1 DP 22173	50C/264		2803920
Corp			BERHAMPORE	
Housing NZ	PART LOT 1 DP 22173	50C/264		2803950
Corp			BERHAMPORE	
Housing NZ	PART LOT 1 DP 22173	50C/264		2803970
Corp			BERHAMPORE	
Housing NZ	PART LOT 1 DP 22173	50C/264		2803990
Corp			BERHAMPORE	
Housing NZ	PART LOT 1 DP 22173	50C/264		2804010
Corp			BERHAMPORE	
Housing NZ	PART LOT 1 DP 22173	50C/264		2803790
Corp			BERHAMPORE	

AGENCY	LEGAL DESCRIPTION	TITLE	ADDRESS	Property ID
Housing NZ	PART LOT 1 DP 22173	50C/264		2803800
Corp			BERHAMPORE	
Housing NZ	PART LOT 1 DP 22173	50C/264		2803810
Corp			BERHAMPORE	
Housing NZ	PART LOT 1 DP 22173	50C/264		2803830
Corp			BERHAMPORE	
Housing NZ	PART LOT 1 DP 22173	50C/264		2803860
Corp			BERHAMPORE	
Housing NZ	PART LOT 1 DP 22173	50C/264		2803880
Corp			BERHAMPORE	
Housing NZ	LOT 2 DP 90162	57C/805	·····	2803690
Corp			NEWTOWN	
Housing NZ	LOT 2 DP 90162	57C/805		2803710
Corp			NEWTOWN	
Housing NZ	PART LOT 1 DP 22173	50C/264		2803750
Corp			BERHAMPORE	
Housing NZ	PART LOT 1 DP 22173	50C/264		2803770
Corp			BERHAMPORE	
Housing NZ	LOT 2 DP 83195	50B/257		2802950
Corp			BERHAMPORE	
Housing NZ	LOT 2 DP 83195	50B/257		2802980
Corp			BERHAMPORE	
Housing NZ	LOT 2 DP 83195	50B/257		2803000
Corp			BERHAMPORE	
Housing NZ	LOT 18 DP 1835	223/291	·	2802150
Corp			BERHAMPORE	
Housing NZ	LOT 1 DP 9723	436/115		2802280
Corp			NEWTOWN	
Housing NZ	LOT 1 DP 86933	54B/774	<u>↓</u>	2801140
Corp			BROOKLYN	
Housing NZ	LOT 1 DP 50581	48C/369		2795770
Corp			NEWTOWN	
Housing NZ	LOT 1 DP 50581	48C/369		2795650
Corp			NEWTOWN	



AGENCY	LEGAL DESCRIPTION	TITLE	ADDRESS	Property ID
Housing NZ	LOT 1 DP 50581	48C/369		2795660
Corp			NEWTOWN	
Housing NZ	LOT 1 DP 50581	48C/369		2795680
Corp			NEWTOWN	
Housing NZ	LOT 1 DP 50581	48C/369		2795700
Corp			NEWTOWN	
Housing NZ	LOT 1 DP 50581	48C/369		2795710
Corp			NEWTOWN	
Housing NZ	LOT 1 DP 50581	48C/369		2795720
Corp			NEWTOWN	
Housing NZ	LOT 1 DP 50581	48C/369		2795750
Corp			NEWTOWN	
Housing NZ	LOT 1 DP 50581	48C/369		2795520
Corp			NEWTOWN	
Housing NZ	LOT 1 DP 50581	48C/369		2795550
Corp			NEWTOWN	
Housing NZ	LOT 1 DP 50581	48C/369		2795560
Corp			NEWTOWN	
Housing NZ	LOT 1 DP 50581	48C/369		2795580
Corp			NEWTOWN	
Housing NZ	LOT 1 DP 50581	48C/369		2795600
Corp			NEWTOWN	
Housing NZ	LOT 1 DP 50581	48C/369		2795610
Corp			NEWTOWN	
Housing NZ	LOT 1 DP 50581	48C/369	· · · · · · · · · · · · · · · · · · ·	2795620
Corp			NEWTOWN	
Housing NZ	LOT 1 DP 50581	48C/369		2795460
Corp			NEWTOWN	
Housing NZ	LOT 1 DP 50581	48C/369		2795480
Corp			NEWTOWN	
Housing NZ	LOT 1 DP 50581	48C/369	· · · · · · · · · · · · · · · · · · ·	2795500
Corp			NEWTOWN	
Housing NZ	LOT 1 DP 50581	48C/369		2795510
Corp			NEWTOWN	



AGENCY	LEGAL DESCRIPTION	TITLE REF	ADDRESS	Property ID
Housing NZ	LOT 2 DP 81761	48B/468		2785640
Corp			BROOKLYN	
Housing NZ	LOT 1 DP 81761	48B/467		2785650
Corp			BROOKLYN	
Housing NZ	LOT 2 DP 85001	53A/29		2783050
Corp			BROOKLYN	
Housing NZ	LOT 1 DP 85001	53A/28		2783060
Corp			BROOKLYN	
Housing NZ	LOT 2 DP 57300	50A/938		6000008
Corp			WELLINGTON	
Housing NZ	LOT 2 DP 57300	50A/938		6000009
Corp			WELLINGTON	
Housing NZ	LOT 2 DP 83195	50B/257		2802960
Corp			BERHAMPORE	
Housing NZ	SUBDIVISION 2 OF SECTION 817	5B/897		2802360
Corp	TOWN OF WELLINGTON		NEWTOWN	
Housing NZ	LOT 2 DP 83195	50B/257		2802970
Corp			BERHAMPORE	
Housing NZ	LOT 2 DP 57300	50A/938		6000010
Corp		00.0000	WELLINGTON	
Housing NZ	LOT 2 DP 57300	50A/938		2580230
Corp		00,0000	BERHAMPORE	2000200
Housing NZ	LOTS 79 AND 84 DP 24	31B/869		1198080
Corp		0.2,000	NEWTOWN	
Housing NZ	LOTS 79 AND 84 DP 24	31B/869		1198100
Corp		0.2,000	NEWTOWN	1100100
Housing NZ	LOTS 79 AND 84 DP 24	31B/869		1198000
Corp		3.2.000	NEWTOWN	1
Housing NZ	LOTS 79 AND 84 DP 24	31B/869		1198060
Corp		3.2,000	NEWTOWN	
Housing NZ	PART LOT 3 DP 6751	319/26		1174140
Corp		0.0.20	NEWTOWN	
Housing NZ	LOT 2 DP 57300	50A/938		6000011
Corp		20.0000	WELLINGTON	

- - -



356

AGENCY	LEGAL DESCRIPTION	TITLE	ADDRESS	Property ID
Housing NZ	LOT 2 DP 57300	50A/938		6000013
Corp			WELLINGTON	
Housing NZ	LOT 2 DP 57300	50A/938		6000012
Corp			WELLINGTON	
Housing NZ	LOT 1 DP 83195	50B/256		6000014
Corp			WELLINGTON	
Housing NZ	LOT 24 DP 29859	6C/471		2783030
Corp			ISLAND BAY	
Housing NZ	LOT 2 DP 5492	364/76		2503090
Corp			ISLAND BAY	
Housing NZ	LOT 15 AND PART LOT 14	130/231		2520620
Corp	BLOCK D DP 467		NEWTOWN	
Housing NZ	LOT 2 DP 57300	50A/938		2580080
Corp		00,0000	BERHAMPORE	2500000
Housing NZ	LOT 2 DP 57300	50A/938		2580110
Corp			BERHAMPORE	2000110
Housing NZ	LOT 2 DP 57300			2580170
Corp			BERHAMPORE	2000110
Housing NZ	LOT 2 DP 57300	50A/938		2580200
Corp			BERHAMPORE	2000200
Housing NZ	LOT 2 DP 57300	50A/938		2580220
Corp			BERHAMPORE	2000220
Housing NZ	LOT 2 DP 57300	50A/938		2580260
Corp			BERHAMPORE	
Housing NZ	LOT 2 DP 57300	50A/938		2580290
Corp			BERHAMPORE	
Housing NZ	LOT 2 DP 57300	50A/938		2580350
Corp			BERHAMPORE	
Housing NZ	LOT 2 DP 57300	50A/938		2580380
Corp			BERHAMPORE	
Housing NZ	LOT 2 DP 57300	50A/938		2580400
Corp			BERHAMPORE	
Housing NZ	LOT 2 DP 57300	50A/938		2580440
Corp			BERHAMPORE	



AGENCY	LEGAL DESCRIPTION	TITLE	ADDRESS	Property ID
Housing NZ	LOT 2 DP 57300	50A/938		2580470
Corp			BERHAMPORE	
Housing NZ	LOT 1 DP 83195	50B/256		2632870
Corp			BERHAMPORE	
Housing NZ	LOT 1 DP 83195	50B/256		2632900
Corp			BERHAMPORE	
Housing NZ	LOT 1 DP 83195	50B/256		2632920
Corp			BERHAMPORE	
Housing NZ	LOT 1 DP 83195	50B/256		2632960
Corp			BERHAMPORE	
Housing NZ	LOT 1 DP 83195	50B/256		2632990
Corp			BERHAMPORE	
Housing NZ	LOT 1 DP 83195	50B/256		2633010
Corp			BERHAMPORE	
Housing NZ	LOT 1 DP 50581	48C/369		2795470
Corp			NEWTOWN	
Housing NZ	LOT 1 DP 50581	48C/369		2795490
Corp			NEWTOWN	
Housing NZ	LOT 1 DP 50581	48C/369		2795540
Corp			NEWTOWN	
Housing NZ	LOT 1 DP 50581	48C/369		2795570
Corp			NEWTOWN	
Housing NZ	LOT 1 DP 50581	48C/369		2795590
Corp			NEWTOWN	
Housing NZ	LOT 1 DP 50581	48C/369		2795640
Corp			NEWTOWN	
Housing NZ	LOT 1 DP 50581	48C/369		2795670
Corp			NEWTOWN	
Housing NZ	LOT 1 DP 50581	48C/369		2795690
Corp			NEWTOWN	
Housing NZ	LOT 1 DP 50581	48C/369		2795730
Corp			NEWTOWN	-
Housing NZ	LOT 1 DP 50581	48C/369		2795760
Corp			NEWTOWN	



AGENCY	LEGAL DESCRIPTION	TITLE	ADDRESS	Property ID
Housing NZ	LOT 2 DP 5032	306/285		2802600
Corp			NEWTOWN	
Housing NZ	LOT 2 DP 83195	50B/257		2802990
Corp			BERHAMPORE	
Housing NZ	LOT 16 BLOCK A DP 467	85/24		2803260
Corp			NEWTOWN	
Housing NZ	PART LOT 1 DP 22173	50C/264		2803760
Corp			BERHAMPORE	
Housing NZ	PART LOT 1 DP 22173	50C/264		2803820
Corp			BERHAMPORE	
Housing NZ	PART LOT 1 DP 22173	50C/264		2803850
Corp			BERHAMPORE	
Housing NZ	PART LOT 1 DP 22173	50C/264		2803870
Corp			BERHAMPORE	
Housing NZ	PART LOT 1 DP 22173	50C/264		2803930
Corp			BERHAMPORE	
Housing NZ	PART LOT 1 DP 22173	50C/264		2803960
Corp			BERHAMPORE	
Housing NZ	PART LOT 1 DP 22173	50C/264		2804000
Corp			BERHAMPORE	
Housing NZ	PART LOT 1 DP 22173	50C/264		2804020
Corp			BERHAMPORE	
Housing NZ	PART LOT 1 DP 22173	50C/264		2804090
Corp			BERHAMPORE	
Housing NZ	PART LOT 1 DP 22173	50C/264		2804120
Corp			BERHAMPORE	
Housing NZ	LOT 1 DP 316161	63189		2804690
Corp			BERHAMPORE	
Housing NZ	LOT 1 DP 316161	63189		2804720
Corp			BERHAMPORE	
Housing NZ	LOT 1 DP 316161	63189		2804750
Corp			BERHAMPORE	
Housing NZ	LOT 1 DP 316161	63189		2804780
Corp			BERHAMPORE	

Her L

AGENCY	LEGAL DESCRIPTION		ADDRESS	Property ID
Housing NZ	PART LOT 3 DP 6751	319/26		1174130
Corp			NEWTOWN	
Housing NZ	LOTS 79 AND 84 DP 24	31B/869		1198050
Corp			NEWTOWN	
Housing NZ	LOTS 79 AND 84 DP 24	31B/869		1198090
Corp			NEWTOWN	
Housing NZ	LOT 1 DP 83195	50B/256		6000015
Corp			WELLINGTON	
Housing NZ	LOT 1 DP 83195	50B/256		6000016
Corp			WELLINGTON	
Housing NZ	LOT 11 DP 8065	405/153		2504030
Corp			VOGELTOWN	
Housing NZ	LOT 2 DP 57300	50A/938	· · · · · · · · · · · · · · · · · · ·	2580120
Corp			BERHAMPORE	
Housing NZ	LOT 2 DP 57300	50A/938		2580210
Corp			BERHAMPORE	
Housing NZ	LOT 2 DP 57300	50A/938		2580300
Corp			BERHAMPORE	
Housing NZ	LOT 2 DP 57300	50A/938		2580390
Corp			BERHAMPORE	
Housing NZ	LOT 2 DP 57300	50A/938		2580480
Corp			BERHAMPORE	
Housing NZ	LOT 1 DP 83195	50B/256		2632910
Corp			BERHAMPORE	
Housing NZ	LOT 1 DP 83195	50B/256		2633000
Corp			BERHAMPORE	
Housing NZ	LOT 1 DP 83195	50B/256		2633020
Corp			BERHAMPORE	
Housing NZ	PART LOT 1 DP 23961	48C/46		2705570
Corp			ISLAND BAY	
Housing NZ	LOT 1 DP 50581	48C/369		2795530
Corp			NEWTOWN	
Housing NZ	LOT 1 DP 50581	48C/369		2795630
Corp			NEWTOWN	2.00000

AEG -

AGENCY	LEGAL DESCRIPTION	TITLE REF	ADDRESS	Property ID
Housing NZ	LOT 1 DP 50581	48C/369		2795740
Corp			NEWTOWN	
Housing NZ	SUBDIVISION 1 OF SECTION 817	424/50		2802350
Corp	TOWN OF WELLINGTON		NEWTOWN	
Housing NZ	LOT 3 DP 3878	251/82		2803280
Corp			NEWTOWN	
Housing NZ	LOT 2 DP 90162	57C/805		2803700
Corp			NEWTOWN	
Housing NZ	PART LOT 1 DP 22173	50C/264		2803780
Corp			BERHAMPORE	
Housing NZ	PART LOT 1 DP 22173	50C/264		2803840
Corp			BERHAMPORE	
Housing NZ	PART LOT 1 DP 22173	50C/264		2803940
Corp			BERHAMPORE	
Housing NZ	PART LOT 1 DP 22173	50C/264		2804030
Corp			BERHAMPORE	
Housing NZ	PART LOT 1 DP 22173	50C/264		2804060
Corp			BERHAMPORE	
Housing NZ	LOT 1 DP 316161	63189		2804660
Corp			BERHAMPORE	
Housing NZ	LOT 1 DP 316161	63189		2804740
Corp			BERHAMPORE	
Housing NZ	LOT 1 DP 316161	63189		2804760
Corp			BERHAMPORE	
Housing NZ	PART LOT 3 DP 6751	319/26		1174150
Corp			NEWTOWN	
Housing NZ	PART LOT 3 DP 6751	319/26		1174160
Corp			NEWTOWN	
Housing NZ	LOTS 79 AND 84 DP 24	31B/869		1198040
Corp			NEWTOWN	
Housing NZ	LOT 2 DP 57300	50A/938		2580130
Corp			BERHAMPORE	
Housing NZ	LOT 2 DP 57300	50A/938		2580310
Corp			BERHAMPORE	

AGENCY	LEGAL DESCRIPTION	TITLE	ADDRESS	Property ID
Housing NZ	LOT 2 DP 57300	50A/938		2580490
Corp			BERHAMPORE	
Housing NZ	PART LOT 1 DP 22173	50C/264		2803910
Corp			BERHAMPORE	
Housing NZ	PART LOT 1 DP 22173	50C/264		2804050
Corp			BERHAMPORE	
Housing NZ	LOT 2 DP 83195	50B/257		2803010
Corp			BERHAMPORE	
Housing NZ	LOTS 79 AND 84 DP 24	31B/869		1198010
Corp			NEWTOWN	
Housing NZ	PART LOT 1 DP 22173	50C/264		2803890
Corp			BERHAMPORE	
Housing NZ	PART LOT 1 DP 22173	50C/264		2803980
Corp			BE R HAMPORE	
Housing NZ	LOT 2 DP 27982	7A/948		6000359
Corp			ISLAND BAY	
Housing NZ	LOT 14 DP 787	160/29		6000361
Corp			NEWTOWN	
Housing NZ	LOT 5 DP 79815	46A/957		6000479
Corp			ISLAND BAY	
Housing NZ	LOT 4 DP 79815	46A/956		6000480
Corp			ISLAND BAY	
Housing NZ	LOT 3 DP 79815	46A/955		6000481
Corp			ISLAND BAY	
Housing NZ	LOT 1 DP 42824	14D/836		2791720
Corp			MIRAMAR	
Housing NZ	LOT 1 DP 23856	51A/17		2733510
Corp			KILBIRNIE	
Housing NZ	LOT 1 DP 23856	51A/17		2733520
Corp			KILBIRNIE	
Housing NZ	LOT 1 DP 23856	51A/17		2733540
Corp			KILBIRNIE	
Housing NZ	LOT 1 DP 23856	51A/17		2733550
Corp			KILBIRNIE	

E.J.

AGENCY	LEGAL DESCRIPTION	TITLE REF	ADDRESS	Property ID
Housing NZ Corp	LOT 1 DP 23856	51A/17	KILBIRNIE	2733580
Housing NZ Corp	LOT 1 DP 23856	51A/17	KILBIRNIE	2733600
Housing NZ Corp	PART LOTS 8 -13 DP 2158, PART SECTION 5 AND PART RECLAMATION EVANS BAY DISTRICT	50C/463	KILBIRNIE	2710130
Housing NZ Corp	PART LOTS 8 -13 DP 2158, PART SECTION 5 AND PART RECLAMATION EVANS BAY DISTRICT	50C/463	KILBIRNIE	2710140
Housing NZ Corp	PART LOTS 8 -13 DP 2158, PART SECTION 5 AND PART RECLAMATION EVANS BAY DISTRICT	50C/463	KILBIRNIE	2710160
Housing NZ Corp	PART LOTS 8 -13 DP 2158, PART SECTION 5 AND PART RECLAMATION EVANS BAY DISTRICT	50C/463	KILBIRNIE	2710170
Housing NZ Corp	PART LOTS 8 -13 DP 2158, PART SECTION 5 AND PART RECLAMATION EVANS BAY DISTRICT	50C/463	KILBIRNIE	2710020
Housing NZ Corp	PART LOTS 8 -13 DP 2158, PART SECTION 5 AND PART RECLAMATION EVANS BAY DISTRICT	50C/463	KILBIRNIE	2710040
Housing NZ Corp	PART LOTS 8 -13 DP 2158, PART SECTION 5 AND PART RECLAMATION EVANS BAY DISTRICT	50C/463	KILBIRNIE	2710050

----- -



363

.

AGENCY	LEGAL DESCRIPTION	TITLE REF	ADDRESS	Property ID
Housing NZ Corp	PART LOTS 8 -13 DP 2158, PART SECTION 5 AND PART RECLAMATION EVANS BAY DISTRICT	50C/463	KILBIRNIE	2710070
Housing NZ Corp	PART LOTS 8 -13 DP 2158, PART SECTION 5 AND PART RECLAMATION EVANS BAY DISTRICT	50C/463	KILBIRNIE	2710080
Housing NZ Corp	PART LOTS 8 -13 DP 2158, PART SECTION 5 AND PART RECLAMATION EVANS BAY DISTRICT	50C/463	KILBIRNIE	2710120
Housing NZ Corp	PART LOTS 8 -13 DP 2158, PART SECTION 5 AND PART RECLAMATION EVANS BAY DISTRICT	50C/463	KILBIRNIE	2710010
Housing NZ Corp	LOT 4 DP 9344 AND PART LOT 63 DP 1889	58B/162	MELROSE	2588630
Housing NZ Corp	LOT 1 DP 75680	42B/793	MIRAMAR	2567100
Housing NZ Corp	LOT 68 DP 11187	45C/138	MIRAMAR	2550740
Housing NZ Corp	LOT 1 DP 18633	46B/339	MIRAMAR	2550240
Housing NZ Corp	LOT 3 DP 9018	620/16	MELROSE	2520330
Housing NZ Corp	LOT 40 DP 11186	51A/627	MIRAMAR	2550050
Housing NZ Corp	LOT 22 BLOCK III DP 6175	388/196	MIRAMAR	2505070
Housing NZ Corp	LOT 34 BLOCK II DP 6175	379/266	MIRAMAR	2503610



AGENCY	LEGAL DESCRIPTION	TITLE	ADDRESS	Property ID
Housing NZ Corp	LOT 22 BLOCK XXVIII D P 2258	396/228	SEATOUN	2502270
Housing NZ Corp	LOT 46 BLOCK V DP 1889	411/19	LYALL BAY	2503030
Housing NZ Corp	LOT 45 BLOCK III DP 6175	390/70	MIRAMAR	2503250
Housing NZ Corp	LOT 12 DP 5050	46C/982	MIRAMAR	2500050
Housing NZ Corp	LOT 2 DP 83748	50D/647	MIRAMAR	2805240
Housing NZ Corp	LOT 53 DP 11187	6C/1382	MIRAMAR	2804420
Housing NZ Corp	LOT 5 DP 89240	56C/932	MIRAMAR	2804310
Housing NZ Corp	LOT 4 DP 90250	57D/342	MIRAMAR	2804170
Housing NZ Corp	LOT 1 DP 90250	57D/339	MIRAMAR	2804200
Housing NZ Corp	LOT 9 DP 89240	56C/936	MIRAMAR	2804230
Housing NZ Corp	LOT 2 DP 89240	56C/929	MIRAMAR	2804260
Housing NZ Corp	LOT 8 DP 89240	56C/935	MIRAMAR	2804280
Housing NZ Corp	LOT 3 DP 90250	57D/341	MIRAMAR	2804150
Housing NZ Corp	LOT 3 DP 3699	246/185	HATAITAI	2803570
Housing NZ Corp	LOT 1 DP 17673	52D/144	MIRAMAR	2802630
Housing NZ Corp	LOT 136 DP 40827	12B/998	MIRAMAR	2794360
Housing NZ Corp	LOT 136 DP 40827	12B/998	MIRAMAR	2794370



AGENCY	LEGAL DESCRIPTION	TITLE	ADDRESS	Property ID
Housing NZ	LOT 136 DP 40827	12B/998		2794390
Corp			MIRAMAR	
Housing NZ	LOT 136 DP 40827	12B/998		2794290
Corp			MIRAMAR	
Housing NZ	LOT 136 DP 40827	12B/998		2794310
Corp			MIRAMAR	
Housing NZ	LOT 136 DP 40827	12B/998		2794330
Corp			MIRAMAR	
Housing NZ	LOT 136 DP 40827	12B/998		2794340
Corp			MIRAMAR	
Housing NZ	LOT 4 DP 85913	53C/767	· · · · · · · · · · · · · · · · · · ·	2791930
Corp			LYALL BAY	
Housing NZ	LOT 5 DP 85913	53C/768		2791940
Corp			LYALL BAY	
Housing NZ	LOT 7 DP 85913	53C/770	······	2791960
Corp			LYALL BAY	_
Housing NZ	LOT 1 DP 42824	14D/836		2791820
Corp			MIRAMAR	
Housing NZ	LOT 1 DP 42824	14D/836		2791830
Corp			MIRAMAR	
Housing NZ	LOT 5 DP 43974	50A/287		2791850
Corp			LYALL BAY	
Housing NZ	LOT 1 DP 42824	14D/836		2791710
Corp			MIRAMAR	
Housing NZ	LOT 1 DP 42824	14D/836		2791740
Corp			MIRAMAR	
Housing NZ	LOT 1 DP 42824			2791760
Corp			MIRAMAR	
Housing NZ	LOT 1 DP 42824	14D/836		2791790
Corp	-		MIRAMAR	
Housing NZ	LOT 1 DP 42824	14D/836		2791800
Corp			MIRAMAR	
Housing NZ	LOT 1 DP 40559	12B/288		2791610
Corp			MIRAMAR	



AGENCY	LEGAL DESCRIPTION	TITLE	ADDRESS	Property ID
Housing NZ	LOT 1 DP 40559	12B/288		2791620
Corp			MIRAMAR	
Housing NZ	LOT 1 DP 42824	14D/836		2791640
Corp			MIRAMAR	
Housing NZ	LOT 1 DP 42824	14D/836		2791650
Corp			MIRAMAR	
Housing NZ	LOT 1 DP 42824	14D/836		2791680
Corp			MIRAMAR	
Housing NZ	LOT 1 DP 42824	14D/836		2791700
Corp			MIRAMAR	
Housing NZ	LOT 1 DP 40559	12B/288		2791510
Corp			MIRAMAR	
Housing NZ	LOT 1 DP 40559	12B/288		2791520
Corp			MIRAMAR	
Housing NZ	LOT 1 DP 40559	12B/288		2791530
Corp			MIRAMAR	
Housing NZ	LOT 1 DP 40559	12B/288		2791560
Corp			MIRAMAR	
Housing NZ	LOT 1 DP 40559	12B/288		2791570
Corp			MIRAMAR	
Housing NZ	LOT 1 DP 40559	12B/288		2791590
Corp			MIRAMAR	
Housing NZ	LOT 2 DP 41667	13C/36		2790370
Corp			MIRAMAR	
Housing NZ	LOT 2 DP 41667	13C/36		2790380
Corp			MIRAMAR	
Housing NZ	LOT 1 DP 85852	53C/581		1668810
Corp			MIRAMAR	
Housing NZ	LOT 1 DP 89240			2804270
Corp			MIRAMAR	
Housing NZ	LOT 3 DP 85913	53C/766		2791920
Corp	•		LYALL BAY	
Housing NZ	LOT 2 DP 41667	13C/36		2790360
Corp			MIRAMAR	

367

~


AGENCY	LEGAL DESCRIPTION	TITLE REF	ADDRESS	Property ID
Housing NZ	LOT 1 DP 42824	14D/836		2791690
Corp			MIRAMAR	
Housing NZ Corp	PART LOT 1 DP 9444	46C/299	MIRAMAR	2504590
Housing NZ Corp	LOT 86 DP 2206	188/150	LYALL BAY	1705020
Housing NZ Corp	SECTION 30 EVANS BAY DISTRICT	37C/587	KILBIRNIE	1182120
Housing NZ Corp	LOT 1 DP 42824	14D/836	MIRAMAR	2791670
Housing NZ Corp	LOT 1 DP 42824	14D/836	MIRAMAR	2791730
Housing NZ Corp	LOT 1 DP 42824	14D/836	MIRAMAR	2791770
Housing NZ Corp	LOT 5 DP 43974	50A/287	LYALL BAY	2791860
Housing NZ Corp	LOT 2 DP 85913	53C/765	LYALL BAY	2791900
Housing NZ Corp	LOT 3 DP 89240	56C/930	MIRAMAR	2804250
Housing NZ Corp	LOT 6 DP 90250	57D/344	MIRAMAR	2804160
Housing NZ Corp	PART LOTS 8 -13 DP 2158, PART SECTION 5 AND PART RECLAMATION EVANS BAY DISTRICT	50C/463	KILBIRNIE	2710030
Housing NZ Corp	LOT 1 DP 23856	51A/17	KILBIRNIE	2733570
Housing NZ Corp	PT LOT 15 DP 116 & LOT 1 DP 3963	50C/560	ΗΑΤΑΙΤΑΙ	1182060
Housing NZ Corp	SECTION 30 EVANS BAY DISTRICT	37C/587	KILBIRNIE	1182090

--- -



· -- --

AGENCY	LEGAL DESCRIPTION	TITLE	ADDRESS	Property ID
Housing NZ	SECTION 30 EVANS BAY	37C/587		1182110
Corp	DISTRICT		KILBIRNIE	
Housing NZ	PART LOT 15 DP 116 AND LOT 1	50C/560		1182000
Corp	DP 3963		HATAITAI	
Housing NZ	PART LOT 15 DP 116 AND LOT 1	50C/560		1182020
Corp	DP 3963		ΗΑΤΑΙΤΑΙ	
Housing NZ	PART LOT 15 DP 116 AND LOT 1	50C/560		1182030
Corp	DP 3963		ΗΑΤΑΙΤΑΙ	
Housing NZ	LOT 1 DP 4378	268/272		1157160
Corp			KILBIRNIE	
Housing NZ	LOT 1 DP 4378	268/272		1157110
Corp			KILBIRNIE	
Housing NZ	LOT 23 DP 1931	167/283		2323240
Corp			KILBIRNIE	
Housing NZ	LOT 23 DP 1931	167/283		2323260
Corp			KILBIRNIE	
Housing NZ	LOT 23 DP 1931	167/283		2323280
Corp			KILBIRNIE	
Housing NZ	LOT 4 DP 55181	24D/663		2234640
Corp Housing NZ	LOT 4 DP 55181	04D/660	MIRAMAR	0004050
Corp	LOT 4 DF 55181	24D/663	MIRAMAR	2234650
Housing NZ	LOT 4 DP 90202	57D/242		2229660
Corp		570/242	LYALL BAY	2229000
Housing NZ	LOT 2 DP 90202	57D/240		2229710
Corp		0.1110	LYALL BAY	
Housing NZ	LOTS 1 AND 5 DP 90202	57D/239		2229720
Corp			LYALL BAY	
Housing NZ	LOT 4 DP 55181	24D/663		2234620
Corp			MIRAMAR	
Housing NZ	LOT 40 DP 11186	51A/627		2206860
Corp			MIRAMAR	



- -

AGENCY	LEGAL DESCRIPTION	TITLE REF	ADDRESS	Property ID
Housing NZ	LOT 5 DP 90616	58C/23		2188760
Corp			LYALL BAY	
Housing NZ	LOT 6 DP 90616	58C/24		2188770
Corp			LYALL BAY	
Housing NZ	LOT 8 DP 90616	58C/26		2188840
Corp			LYALL BAY	
Housing NZ	LOT 9 DP 90616	58C/27		2188850
Corp			LYALL BAY	
Housing NZ	LOT 1 DP 90616	58C/19		2188880
Corp			LYALL BAY	
Housing NZ	LOT 2 DP 10310	682/51		1737410
Corp			LYALL BAY	
Housing NZ	LOT 2 DP 10310	682/51		1737440
Corp			LYALL BAY	
Housing NZ	LOT 2 DP 10310	682/51		1737450
Corp			LYALL BAY	
Housing NZ	LOT 86 DP 2206	188/150		1705030
Corp			LYALL BAY	
Housing NZ	LOT 14 DP 5050	325/218		1705470
Corp			MIRAMAR	
Housing NZ	LOT 14 DP 5050	325/218		1705480
Corp			MIRAMAR	
Housing NZ	LOT 86 DP 2206	188/150		1704900
Corp			LYALL BAY	
Housing NZ	LOT 86 DP 2206	188/150		1704920
Corp			LYALL BAY	
Housing NZ	LOT 2 DP 85852	53C/582		1668820
Corp			MIRAMAR	
Housing NZ	LOT 49 BLOCK III DP 6175	389/61		2502850
Corp			MIRAMAR	
Housing NZ	LOT 4 DP 8254	373/300		2504440
Corp			LYALL BAY	
Housing NZ	LOT 32 DP 11186	45C/151		2550130
Corp			MIRAMAR	



AGENCY	LEGAL DESCRIPTION	TITLE REF	ADDRESS	Property ID
Housing NZ Corp	LOT 11 DP 15961	46C/300	MIRAMAR	2565040
Housing NZ Corp	LOT 11 DP 8787 AND PART LOT 63 DP 1889	58B/163	MELROSE	2588590
Housing NZ Corp	PART LOTS 8 -13 DP 2158, PART SECTION 5 AND PART RECLAMATION EVANS BAY DISTRICT	50C/463	KILBIRNIE	2710060
Housing NZ Corp	PART LOTS 8 -13 DP 2158, PART SECTION 5 AND PART RECLAMATION EVANS BAY DISTRICT	50C/463	KILBIRNIE	2710090
Housing NZ Corp	PART LOTS 8 -13 DP 2158, PART SECTION 5 AND PART RECLAMATION EVANS BAY DISTRICT	50C/463	KILBIRNIE	2710110
Housing NZ Corp	PART LOTS 8 -13 DP 2158, PART SECTION 5 AND PART RECLAMATION EVANS BAY DISTRICT	50C/463	KILBIRNIE	2710150
Housing NZ Corp	PART LOTS 8 -13 DP 2158, PART SECTION 5 AND PART RECLAMATION EVANS BAY DISTRICT	50C/463	KILBIRNIE	2710200
Housing NZ Corp	LOT 1 DP 23856	51A/17	KILBIRNIE	2733560
Housing NZ Corp	LOT 1 DP 23856	51A/17	KILBIRNIE	2733590
Housing NZ Corp	LOT 1 DP 40559	12B/288	MIRAMAR	2791550
Housing NZ Corp	LOT 1 DP 40559	12B/288	MIRAMAR	2791580

- - -

 \frown

AGENCY	LEGAL DESCRIPTION	TITLE	ADDRESS	Property ID
Housing NZ	LOT 1 DP 40559	12B/288		2791600
Corp			MIRAMAR	
Housing NZ	LOT 1 DP 42824	14D/836		2791660
Corp			MIRAMAR	
Housing NZ	LOT 1 DP 42824	14D/836		2791750
Corp			MIRAMAR	1
Housing NZ	LOT 1 DP 42824	14D/836		2791780
Corp			MIRAMAR	
Housing NZ	LOT 1 DP 42824	14D/836		2791840
Corp			MIRAMAR	
Housing NZ	LOT 6 DP 43974	46B/9		2791870
Corp			LYALL BAY	
Housing NZ	LOT 6 DP 85913	53C/769		2791950
Corp			LYALL BAY	
Housing NZ	LOT 136 DP 40827	12B/998		2794300
Corp			MIRAMAR	
Housing NZ	LOT 136 DP 40827	12B/998		2794320
Corp			MIRAMAR	
Housing NZ	LOT 136 DP 40827	12B/998		2794350
Corp			MAUPUIA	
Housing NZ	LOT 5 DP 90250	57D/343		2804180
Corp			MIRAMAR	
Housing NZ	LOT 10 DP 89240	56C/937		2804220
Corp			MIRAMAR	
Housing NZ	LOT 4 DP 89240	56C/931		2804240
Corp			MIRAMAR	
Housing NZ	LOT 7 DP 89240	56C/934		2804290
Corp			MIRAMAR	
Housing NZ	LOT 86 DP 2206	188/150		1704910
Corp			LYALL BAY	
Housing NZ	LOT 86 DP 2206	188/150		1704980
Corp			LYALL BAY	
Housing NZ	LOT 2 DP 10310	682/51		1737420
Corp			LYALL BAY	



AGENCY	LEGAL DESCRIPTION	TITLE REF	ADDRESS	Property ID
Housing NZ	LOT 4 DP 90616	58C/22		2188750
Corp			LYALL BAY	
Housing NZ	LOT 7 DP 90616	58C/25		2188810
Corp			LYALL BAY	
Housing NZ	LOT 2 DP 90616	58C/20		2188860
Corp			LYALL BAY	
Housing NZ	LOT 3 DP 90202	57D/241		2229690
Corp			LYALL BAY	
Housing NZ	LOT 23 DP 1931	167/283		2323250
Corp			KILBIRNIE	
Housing NZ	LOT 1 DP 4378	268/272		1157150
Corp			KILBIRNIE	
Housing NZ	PART LOT 15 DP 116 AND LOT 1	50C/560		1182010
Corp	DP 3963		ΗΑΤΑΙΤΑΙ	
Housing NZ	PART LOT 15 DP 116 AND LOT 1	50C/560		1182050
Corp	DP 3963	000,000	ΗΑΤΑΙΤΑΙ	1102000
Housing NZ	SECTION 30 EVANS BAY	37C/587		1182100
Corp	DISTRICT	370/307		1162100
•		00/001	KILBIRNIE	
Housing NZ	LOT 34 DP 11186	C2/881		2550110
Corp			MIRAMAR	
Housing NZ	LOT 1 DP 20743	467/269		2588660
Corp			MIRAMAR	
Housing NZ	PART LOTS 8 -13 DP 2158, PART	50C/463		2710100
Corp	SECTION 5 AND PART			
	RECLAMATION EVANS BAY			
	DISTRICT		KILBIRNIE	
Housing NZ	LOT 1 DP 23856	51A/17		2733530
Corp			KILBIRNIE	
Housing NZ	LOT 1 DP 40559	12B/288		2791540
Corp			MIRAMAR	
Housing NZ	LOT 1 DP 42824	14D/836		2791810
Corp			MIRAMAR	



 \frown

AGENCY	LEGAL DESCRIPTION	TITLE	ADDRESS	Property ID
Housing NZ	LOT 1 DP 85913	53C/764		2791910
Corp			LYALL BAY	
Housing NZ	LOT 136 DP 40827	12B/998		2794280
Corp			MIRAMAR	
Housing NZ	LOT 2 DP 90250	57D/340		2804190
C <u>orp</u>			MIRAMAR	
Housing NZ	LOT 47 DP 6257	22A/4		2805970
Corp			LYALL BAY	
Housing NZ	LOT 86 DP 2206	188/150		1704930
Corp			LYALL BAY	
Housing NZ	LOT 86 DP 2206	188/150		1704950
Corp			LYALL BAY	
Housing NZ	LOT 3 DP 90616	58C/21		2188890
Corp		i	LYALL BAY	
Housing NZ	PT LOT 15 DP 116 & LOT 1 DP	50C/560		1182040
Corp	3963		ΗΑΤΑΙΤΑΙ	
Housing NZ	PART LOTS 8 -13 DP 2158, PART	50C/463		2710180
Corp	SECTION 5 AND PART			
	RECLAMATION EVANS BAY			
	DISTRICT			
		100/00	KILBIRNIE	0700000
Housing NZ	LOT 2 DP 41667	13C/36		2790390
Corp		040/000	MIRAMAR	0004000
Housing NZ	LOT 4 DP 55181	24D/663		2234630
Corp	LOT 1 DP 42824	14D/836	MIRAMAR	0701000
Housing NZ Corp	LOT T DP 42824	140/636	MIRAMAR	2791630
	LOT 6 DP 89240	560/000		
Housing NZ		56C/933		2804300
		500/400	MIRAMAR	0710100
Housing NZ	PART LOTS 8 -13 DP 2158, PART SECTION 5 AND PART	50C/463		2710190
Corp				
	RECLAMATION EVANS BAY DISTRICT			
			KILBIRNIE	

- - -



AGENCY	LEGAL DESCRIPTION	TITLE	ADDRESS	Property ID
Housing NZ	LOT 136 DP 40827	12B/998		2794380
Corp			MIRAMAR	
Housing NZ	LOT 1 DP369035	280748		6000878
Corp			MIRAMAR	
Housing NZ	LOT 2 DP 369035	280749		6000879
Corp			MIRAMAR	
Housing NZ	LOT 4 DP 369035	280751		6000880
Corp			MIRAMAR	
Housing NZ	LOT 3 DP 369035	280750		6000881
Corp			MIRAMAR	
Housing NZ	LOT 1 DP 368398	277944		6000951
Corp			MIRAMAR	
Housing NZ	LOT 2 DP 368398	277945		6000952
Corp			MIRAMAR	
Housing NZ	LOT 3 DP 368398	277946		6000953
Corp			MIRAMAR	
Housing NZ	LOT 4 DP 368398	277947		6000954
Corp		-	MIRAMAR	
Housing NZ	LOT 13 BLOCK DP 1340	28D/990		4000074
Corp			ISLAND BAY	
Housing NZ	LOT 2 DP 83290	50B/517		2579720
Corp			WELLINGTON	
Housing NZ	LOT 2 DP 83290	50B/517		2579730
Corp			WELLINGTON	
Housing NZ	LOT 2 DP 83290	50B/517		2579750
Corp			WELLINGTON	
Housing NZ	LOT 3 DP 84435	52A/433		2781420
Corp			PETONE	
Housing NZ	LOT 163 DP 15345	46C/412		2646410
Corp			LOWER HUTT	
Housing NZ	LOT 1 DP 4485	46C/231		1197590
Corp			MT VICTORIA	1107000
Housing NZ	LOT 1 DP 81230	47C/739		6000079
Corp			28-40 KING STREET	



 \frown

_

 \sim

· · –

AGENCY	LEGAL DESCRIPTION	TITLE REF	ADDRESS	Property ID
Housing NZ	LOT 77 DP 51	365/72	······································	1177240
Corp			PETONE	
Housing NZ	SECTION 1249 TOWN OF	D2/1240		1171160
Corp	WELLINGTON		NEWTOWN	
Housing NZ	LOT 1 DP 84161	51B/782		2368070
Corp			LYALL BAY	
Housing NZ	LOT 9 DP 15372	34D/78		1683630
Corp			LOWER HUTT	
Housing NZ	LOT 46 DP 1612	405/101		3566990
Corp			LOWER HUTT	
Housing NZ	PART LOT 1 DP 9115	511/141		1198070
Corp			MT VICTORIA	
Housing NZ	LOT 2 DP 83290	50B/517		2579740
Corp			WELLINGTON	
Housing NZ	LOT 2 DP 81230	47C/740		6000080
Corp			28-40 KING STREET	
Housing NZ	LOT 3 DP 81230	47C/741		6000081
Corp			28-40 KING STREET	
Housing NZ	LOT 4 DP 81230	47C/742		6000082
Corp			28-40 KING STREET	
Housing NZ	LOT 5 DP 81230	47C/743		6000083
Corp			28-40 KING STREET	
Housing NZ	LOT 5 DP 81230	47C/743		6000084
Corp			28-40 KING STREET	
Housing NZ	PART LOT 13 DP 2458	295/175		6000092
Corp			KILBIRNIE	
Housing NZ	LOT 2 DP 12231	487/109		6000093
Corp			ISLAND BAY	
Housing NZ	LOT 2 DP 82881	49C/328		4000002
Corp			ARO VALLEY	
Housing NZ	SECTION 128 EVANS BAY	D2/1335		4000031
Corp	DISTRICT		KILBIRNIE	
Housing NZ	LOT 2 DP 8114	369/148		4000043
Corp			MIRAMAR	



376

AGENCY	LEGAL DESCRIPTION	TITLE	ADDRESS	Property ID
Housing NZ Corp	LOT 13 BLOCK DP 1340	28D/990	ISLAND BAY	4000073
Housing NZ Corp	LOT 2 DP 5400	293/129		4000113
Housing NZ Corp	LOT 10 DP 2948	225/215	KILBIRNIE KILBIRNIE	4000124
Housing NZ Corp	LOT 1 DP 26231	D3/438	LYALL BAY	4000128
Housing NZ Corp	LOT 2 DP 11751	472/248	KILBIRNIE	4000152
Housing NZ Corp	LOT 2 DP11751	472/248	KILBIRNIE	4000153
Housing NZ Corp	LOT 1 DP 11751	473/102	KILBIRNIE	4000158
Housing NZ Corp	LOT 1 DP 11751	473/102	KILBIRNIE	4000159
Housing NZ Corp	LOT 4 DP 7634	372/177	KILBIRNIE	4000190
Housing NZ Corp	LOT 2 DP 25829	D1/289	KINGSTON	4000200
Housing NZ Corp	LOT 35 DP 1467	733/13	MELROSE	4000269
Housing NZ Corp	LOT 10 DP 55169	24D/687	MAUPUIA	4000277
Housing NZ Corp	LOT 2 DP 88142	55B/494	NEWTOWN	4000424
Housing NZ Corp	LOT 2 DP 88142	55B/494	NEWTOWN	4000425
Housing NZ Corp	LOT 46 DP 12424	513/155	WAINUIOMATA	4000503
Housing NZ Corp	LOT 2 DP 87831	55C/144	MIRAMAR	4002184
Housing NZ Corp	LOT 3 DP 87831	55C/145	MIRAMAR	4002185



377

- -

AGENCY	LEGAL DESCRIPTION	TITLE	ADDRESS	Property ID
Housing NZ	PART LOT 4 DP 883	447/36		4002272
Corp			ISLAND BAY	
Housing NZ	LOT 3 DP 8280	374/84		4002303
Corp			MIRAMAR	
Housing NZ	LOT 1 DP 10096	423/277		4002334
Corp			MT COOK	
Housing NZ	LOT 18 BLOCK IV DP 1340	146/146		4002366
Corp			ISLAND BAY	
Housing NZ	LOT 3 DP 2316	40D/281		4002459
Corp			PETONE	
Housing NZ	LOT 49 DP 2307	21D/418		4002612
Corp			KILBIRNIE	
Housing NZ	LOT 2 DP 18629	C4/760		4002618
Corp			MT COOK	
Housing NZ	LOT 13 DP 424	43A/926		4002651
Corp			NEWTOWN	
Housing NZ	LOT 26 DP 8552	393/222		4002659
Corp			LOWER HUTT	
Housing NZ	LOT 6 DP 3488	260/178		4002708
Corp			LOWER HUTT	
Housing NZ	LOT 3 DP 66894	35D/503		4002761
Corp		1	BROOKLYN	
Housing NZ	LOT 32 DP 47	207/131		1187940
Corp			PETONE	
Housing NZ	LOT 4 DP 6245	301/98		4000133
Corp		· · ·	KILBIRNIE	
Housing NZ	LOT 1 DP 70414	39A/11		2734990
Corp			PETONE	
Housing NZ	LOT 1 DP 70414	39A/11		2735000
Corp			PETONE	
Housing NZ	LOT 1 DP 70414	39A/11		2734860
Corp			PETONE	
Housing NZ	LOT 1 DP 70414	39A/11		2734870
Corp			PETONE	



378

-

 \sim

AGENCY	LEGAL DESCRIPTION	TITLE	ADDRESS	Property ID
Housing NZ	LOT 1 DP 70414	39A/11		2734880
Corp			PETONE	
Housing NZ	LOT 1 DP 70414	39A/11		2734900
Corp			PETONE	
Housing NZ	LOT 1 DP 70414	39A/11		2734910
Corp			PETONE	
Housing NZ	LOT 1 DP 70414	39A/11	· · · ·	2734950
Corp			PETONE	
Housing NZ	LOT 1 DP 70414	39A/11		2734960
Corp			PETONE	
Housing NZ	LOT 1 DP 70414	39A/11		2734970
Corp			PETONE	
Housing NZ	LOT 1 DP 70414	39A/11		2734800
Corp			PETONE	
Housing NZ	LOT 1 DP 70414	39A/11		2734810
Corp			PETONE	
Housing NZ	LOT 1 DP 70414	39A/11		2734940
Corp			PETONE	2/0/0/0
Housing NZ	LOT 1 DP 70414	39A/11		2735010
Corp			PETONE	2700010
Housing NZ	LOT 1 DP 70414	39A/11		2735030
Corp			PETONE	2700000
Housing NZ	LOT 1 DP 70414	39A/11		2734820
Corp			PETONE	2101020
Housing NZ	LOT 1 DP 70414	39A/11		2734850
Corp		00,011	PETONE	2704000
Housing NZ	LOT 1 DP 70414			2734890
Corp			PETONE	
Housing NZ	LOT 1 DP 70414			2734920
Corp			PETONE	
Housing NZ	LOT 1 DP 70414	39A/11		2734830
Corp			PETONE	2754050
Housing NZ	LOT 1 DP 70414			2734840
Corp		397011	PETONE	2734040
קוטכ				

·- -

- · --



AGENCY	LEGAL DESCRIPTION	TITLE REF	ADDRESS	Property ID
Housing NZ	LOT 1 DP 70414	39A/11		2734930
Corp			PETONE	
Housing NZ	LOT 1 DP 70414	39A/11		2735020
Corp			PETONE	
Housing NZ	PART SECTIONS 860 AND 862	37A/951		6000836
Corp	TOWN OF WELLINGTON		NEWTOWN	
Housing NZ	SECTION 70 BLOCK I HUTT	381/105		6001035
Corp	VALLEY SETTLEMENT		LOWER HUTT	
Housing NZ	LOT 4 DP 369035	280751		6000880
Corp			MIRAMAR	
Housing NZ	LOT 3 DP 369035	280750		6000881
Corp			MIRAMAR	
Housing NZ	LOT 2 DP 369035	280749		6000879
Corp			MIRAMAR	
Housing NZ	LOT 1 DP 369035	280748		6000878
Corp			MIRAMAR	
Housing NZ	PART SECTION 921 TOWN OF	14C/668		6001084
Corp	WELLINGTON		NEWTOWN	
Housing NZ		-		
Corp	LOT 34 DP 23808	B3/24	STRATHMORE	2760180
Housing NZ				
Corp	LOT 1 DP 24889	49B/615	STRATHMORE	2743670
Housing NZ				
Corp	LOT 2 DP 57254	46B/640	STRATHMORE	2741010
Housing NZ				
Corp	PT LOT 7 DP 23091	52D/316	STRATHMORE	2739980
Housing NZ				
Corp	PT LOT 7 DP 23091	52D/316	STRATHMORE	2740020
Housing NZ				
Corp	PT LOT 7 DP 23091	52D/316	STRATHMORE	2740040
Housing NZ				
Corp	PT LOT 7 DP 23091	52D/316	STRATHMORE	2740050
Housing NZ				
Corp	PT LOT 7 DP 23091	52D/316	STRATHMORE	2739860



380

 \frown

AGENCY	LEGAL DESCRIPTION	TITLE	ADDRESS	Property ID
Housing NZ				· · · · · · · · · · · · · · · · · · ·
Corp	PT LOT 7 DP 23091	52D/316	STRATHMORE	2739870
Housing NZ				
Corp	PT LOT 7 DP 23091	52D/316	STRATHMORE	2739890
Housing NZ				
Corp	PT LOT 7 DP 23091	52D/316	STRATHMORE	2739920
Housing NZ				
Corp	PT LOT 7 DP 23091	52D/316	STRATHMORE	2739930
Housing NZ				
Corp	PT LOT 7 DP 23091	52D/316	STRATHMORE	2739950
Housing NZ				
Corp	PT LOT 7 DP 23091	52D/316	STRATHMORE	2739960
Housing NZ				
Corp	LOTS 1,2 DP 25392	50C/743	STRATHMORE	2739750
Housing NZ				
Corp	LOTS 1,2 DP 25392	50C/743	STRATHMORE	2739760
Housing NZ				
Corp	LOTS 1,2 DP 25392	50C/743	STRATHMORE	2739780
Housing NZ			<u></u>	
Corp	LOTS 1,2 DP 25392	50C/743	STRATHMORE	2739800
Housing NZ		500 740		
Corp	LOTS 1,2 DP 25392	50C/743	STRATHMORE	2739810
Housing NZ		500/010		0700000
Corp	PT LOT 7 DP 23091	52D/316	STRATHMORE	2739830
Housing NZ Corp	PT LOT 7 DP 23091	52D/316		0700040
Housing NZ	PTLOT / DF 23091	52D/316	STRATHMORE	2739840
Corp	LOTS 1,2 DP 25392	50C/743	STRATHMORE	0700040
Housing NZ	LOIS 1,2 DF 20092	500/743		2739640
Corp	LOTS 1,2 DP 25392	50C/743	STRATHMORE	2720660
Housing NZ				2739660
Corp	LOTS 1,2 DP 25392	50C/743	STRATHMORE	2739670
Housing NZ				2/390/0
Corp	LOTS 1,2 DP 25392	50C/743	STRATHMORE	2720600
		1 500/743		2739690

. .

AGENCY	LEGAL DESCRIPTION	TITLE	ADDRESS	Property ID
Housing NZ				
Corp	LOTS 1,2 DP 25392	50C/743	STRATHMORE	2739710
Housing NZ				
Corp	LOTS 1,2 DP 25392	50C/743	STRATHMORE	2739720
Housing NZ				
Corp	LOTS 1,2 DP 25392	50C/743	STRATHMORE	2739730
Housing NZ				
Corp	LOTS 1,2 DP 25392	50C/743	STRATHMORE	2739540
Housing NZ				
Corp	LOTS 1,2 DP 25392	50C/743	STRATHMORE	2739550
Housing NZ				
Corp	LOTS 1,2 DP 25392	50C/743	STRATHMORE	2739570
Housing NZ				
Corp	LOTS 1,2 DP 25392	50C/743	STRATHMORE	2739580
Housing NZ				
Corp	LOTS 1,2 DP 25392	50C/743	STRATHMORE	2739600
Housing NZ				
Corp	LOTS 1,2 DP 25392	50C/743	STRATHMORE	2739620
Housing NZ				· · · · · · · · · · · · · · · · · · ·
Corp	LOTS 1,2 DP 25392	50C/743	STRATHMORE	2739630
Housing NZ				
Corp	LOTS 1,2 DP 25392	50C/743	STRATHMORE	2739480
Housing NZ				
Corp	LOTS 1,2 DP 25392	50C/743	STRATHMORE	2739500
Housing NZ				
Corp	LOTS 1,2 DP 25392	50C/743	STRATHMORE	2739510
Housing NZ				
Corp	LOTS 1,2 DP 25392	50C/743	STRATHMORE	2739530
Housing NZ				
Corp	LOT 37 DP 23808	49 B /616	STRATHMORE	2738150
Housing NZ				
Corp	LOT 3 DP 88020	55C/595	STRATHMORE	2738180
Housing NZ				
Corp	LOT 1 DP 82727	49C/35	STRATHMORE	2738240

- - - --

.

A P X

_ __

382

- - ---

AGENCY	LEGAL DESCRIPTION	TITLE REF	ADDRESS	Property ID
Housing NZ				
Corp	LOT 1 DP 82727	49C/35	STRATHMORE	2738260
Housing NZ				
Corp	LOT 1 DP 82727	49C/35	STRATHMORE	2738270
Housing NZ				
Corp	LOT 2 DP 31158	8D/642	STRATHMORE	2738030
Housing NZ				
Corp	LOT 3 DP 24722	49B/607	STRATHMORE	2738060
Housing NZ				
Corp	LOT 2 DP 89244	56C/945	STRATHMORE	2738080
Housing NZ				
Corp	LOT 2 DP 30529	46C/981	STRATHMORE	2738090
Housing NZ				
Corp	LOT 2 DP 55392	46C/920	STRATHMORE	2738120
Housing NZ				
Corp	LOT 50 DP 23808	48C/427	STRATHMORE	2737990
Housing NZ				
Corp	LOT 50 DP 23808	48C/427	STRATHMORE	2738000
Housing NZ				
Corp	LOT 54 DP 23808	48C/430	STRATHMORE	2737690
Housing NZ		100/100		
Corp	LOT 53 DP 23808	48C/429	STRATHMORE	2737710
Housing NZ		100/100		
Corp	LOT 53 DP 23808	48C/429	STRATHMORE	2737720
Housing NZ	LOT 1 DB 24722	400/000	STRATUMORE	0707000
Corp	LOT 1 DP 24722	49B/606	STRATHMORE	2737630
Housing NZ Corp		40B/000	STRATUMORE	0707040
Housing NZ	LOT 1 DP 24722	49B/606	STRATHMORE	2737640
Corp	LOT 54 DP 23808	100/100	STRATUMORE	0707680
Housing NZ		48C/430	STRATHMORE	2737680
Corp	LOT 5 DP 23808	49B/620		0707000
Housing NZ		490/020	STRATHMORE	2737280
Corp	LOT 5 DP 23808	49B/620	STRATHMORE	2727210
	LUT 3 DF 23000	490/020		2737310

- ---

AGENCY	LEGAL DESCRIPTION	TITLE	ADDRESS	Property ID
Housing NZ			nanda ana amin'ny fisiana amin'ny tanàna mandritry ny tanàna amin'ny tanàna mandritry ny tanàna man	
Corp	LOT 4 DP 23808	49B/619	STRATHMORE	2737340
Housing NZ				
Corp	LOT 4 DP 23808	49B/619	STRATHMORE	2737350
Housing NZ				
Corp	LOT 3 DP 86725	54B/298	STRATHMORE	2737370
Housing NZ				
Corp	LOT 10 DP 23808	45C/962	STRATHMORE	2736770
Housing NZ				
Corp	LOT 45 DP 23808	49B/611	STRATHMORE	2737210
Housing NZ				
Corp	LOT 44 DP 23808	49B/610	STRATHMORE	2737220
Housing NZ				
Corp	LOT 43 DP 23808	49B/609	STRATHMORE	2737240
Housing NZ				
Corp	LOT 1 DP 56930	46C/917	STRATHMORE	2733790
Housing NZ				
Corp	LOT 3 DP 350242	205548	STRATHMORE	2733830
Housing NZ				
Corp	LOT 1 DP 350242	205546	STRATHMORE	2733850
Housing NZ				
Corp	LOT 24 DP 22863	48C/918	STRATHMORE	2733640
Housing NZ				
Corp	LOT 57 DP 23808	49B/614	STRATHMORE	2733680
Housing NZ				
Corp	LOT 57 DP 23808	49B/614	STRATHMORE	2733690
Housing NZ				
Corp	LOT 52 DP 23808	48C/428	STRATHMORE	2733710
Housing NZ				
Corp	LOT 1 DP 23568	44A/747	STRATHMORE	2733750
Housing NZ				
Corp	LOT 6 DP 22631	52D/902	STRATHMORE	2733310
Housing NZ				
Corp	LOT 2 DP 23101	48C/921	STRATHMORE	2730170

- - -

- -

_

AGENCY	LEGAL DESCRIPTION	TITLE	ADDRESS	Property ID
Housing NZ				
Corp	LOT 1 DP 83112	49C/999	STRATHMORE	2730150
Housing NZ				
Corp	LOT 3 DP 22373	52D/908	STRATHMORE	2728550
Housing NZ				
Corp	LOT 3 DP 22373	52D/908	STRATHMORE	2728560
Housing NZ				
Corp	LOT 2 DP 87648	55A/713	STRATHMORE	2728600
Housing NZ				
Corp	LOT 3 DP 30168	48C/432	STRATHMORE	2728440
Housing NZ				
Corp	LOT 2 DP 22863	48C/922	STRATHMORE	2728460
Housing NZ				
Corp	LOT 6 DP 22373	52D/905	STRATHMORE	2728490
Housing NZ				
Corp	LOT 6 DP 22373	52D/905	STRATHMORE	2728500
Housing NZ				
Corp	LOT 5 DP 22373	52D/906	STRATHMORE	2728520
Housing NZ				
Corp	LOT 4 DP 22373	52D/907	STRATHMORE	2728530
Housing NZ				
Corp	PT LOT 3 DP 23091	52D/315	STRATHMORE	2728300
Housing NZ				
Corp	PT LOT 3 DP 23091	52D/315	STRATHMORE	2728310
Housing NZ				
Corp	LOT 2 DP 26354	48C/920	STRATHMORE	2728380
Housing NZ				
Corp	LOT 1 DP 57886	27A/451	STRATHMORE	2728410
Housing NZ				
Corp	LOT 3 DP 30168	48C/432	STRATHMORE	2728430
Housing NZ				
Corp	LOT 12 DP 23091	51A/553	STRATHMORE	2728200
Housing NZ				
Corp	LOT 52 DP 23091	51A/558	STRATHMORE	2728220

** **

- --



AGENCY	LEGAL DESCRIPTION	TITLE	ADDRESS	Property ID
Housing NZ				
Corp	LOT 1 DP 87105	54D/251	STRATHMORE	2728240
Housing NZ				
Corp	LOT 5 DP 22265	52D/899	STRATHMORE	2726650
Housing NZ				
Corp	LOT 6 DP 22265	52D/900	STRATHMORE	2726660
Housing NZ				
Corp	PT LOT 7 DP 22265	52D/901	STRATHMORE	2726710
Housing NZ				
Corp	PT LOT 7 DP 22265	52D/901	STRATHMORE	2726720
Housing NZ	· · · · · · · · · · · · · · · · · · ·			
Corp	LOT 8 DP 22265	52D/893	STRATHMORE	2726520
Housing NZ				
Corp	LOT 8 DP 22265	52D/893	STRATHMORE	2726530
Housing NZ				
Corp	LOT 8 DP 22265	52D/893	STRATHMORE	2726550
Housing NZ				
Corp	LOT 10 DP 22265	52D/895	STRATHMORE	2726580
Housing NZ				
Corp	LOT 10 DP 22265	52D/895	STRATHMORE	2726590
Housing NZ				
Corp	LOT 5 DP 22265	52D/899	STRATHMORE	2726630
Housing NZ				
Corp	LOT 4 DP 85800	53C/447	STRATHMORE	2726340
Housing NZ				
Corp	LOT 4 DP 85800	53C/447	STRATHMORE	2726350
Housing NZ				
Corp	LOT 1 DP 56700	46C/916	STRATHMORE	2726390
Housing NZ				
Corp	LOT 2 DP 56358	46C/987	STRATHMORE	2726490
Housing NZ				
Corp	LOT 16 DP 22265	52D/897	STRATHMORE	2726500
Housing NZ				
Corp	LOT 2 DP 85800	53C/445	STRATHMORE	2726200



386

AGENCY	LEGAL DESCRIPTION	TITLE	ADDRESS	Property ID
Housing NZ				······
Corp	LOT 1 DP 85800	53C/444	STRATHMORE	2726230
Housing NZ				
Corp	LOT 1 DP 85800	53C/444	STRATHMORE	2726240
Housing NZ				
Corp	LOT 22 DP 22265	52D/896	STRATHMORE	2726270
Housing NZ				
Corp	LOT 5 DP 85800	53C/448	STRATHMORE	2726290
Housing NZ				
Corp	LOT 5 DP 85800	53C/448	STRATHMORE	2726310
Housing NZ				
Corp	LOT 4 DP 30168	48C/433	STRATHMORE	2726100
Housing NZ			_	
Corp	LOT 1 DP 30168	48C/431	STRATHMORE	2726110
Housing NZ				
Corp	LOT 3 DP 85800	53C/446	STRATHMORE	2726140
Housing NZ				
Corp	LOT 2 DP 85800	53C/445	STRATHMORE	2726170
Housing NZ				
Corp	LOT 40 DP 22265	52D/892	STRATHMORE	2725960
Housing NZ		= 10/000		
Corp	LOT 2 DP 25926	54C/632	STRATHMORE	2725990
Housing NZ		544/000		0700000
Corp	LOT 2 DP 86497	54A/806	STRATHMORE	2726030
Housing NZ Corp	LOT 1 DP 86497	54A/805	STRATHMORE	0700040
Housing NZ		54A/805	STRATHMORE	2726040
Corp	LOT 2 DP 26596	52D/318	STRATHMORE	0710540
Housing NZ				2718540
Corp	LOT 47 DP 18596	45C/144	STRATHMORE	2624480
Housing NZ		400/144		2024400
Corp	LOT 40 DP 18596	45C/155	STRATHMORE	2624540
Housing NZ		450/155		2024340
Corp	LOT 39 DP 18596	48C/47	STRATHMORE	2624550

-

A D

AGENCY	LEGAL DESCRIPTION	TITLE	ADDRESS	Property ID	
Housing NZ	· · · · · · · · · · · · · · · · · · ·	· · · · · ·			
Corp	LOT 33 DP 18596	48C/49	STRATHMORE	2624680	
Housing NZ					
Corp	LOT 1 DP 87402	54D/949	STRATHMORE	2620930	
Housing NZ					
Corp	LOT 29 DP 18596	45C/154	STRATHMORE	2613820	
Housing NZ					
Corp	LOT 1 DP 85077	53A/301	STRATHMORE	2610900	
Housing NZ					
Corp	LOT 1 DP 55442	45C/325	STRATHMORE	2610870	
Housing NZ					
Corp	LOT 2 DP 85077	53A/302	STRATHMORE	2610890	
Housing NZ					
Corp	LOT 21 DP 18596	49B/622	STRATHMORE	2600340	
Housing NZ					
Corp	LOT 4 DP 20818	6D/1331	STRATHMORE	2602080	
Housing NZ					
Corp	LOT 66 DP 15490	45C/161	STRATHMORE	2597860	
Housing NZ					
Corp	LOT 1 DP 21380	50A/223	STRATHMORE	2593890	
Housing NZ					
Corp	LOT 2 DP 87332	54D/799	STRATHMORE	2593920	
Housing NZ					
Corp	LOT 64 DP 15490	45C/159	STRATHMORE	2597840	
Housing NZ					
Corp	LOT 2 DP 54643	26A/418	STRATHMORE	2593850	
Housing NZ					
Corp	LOT 2 DP 54643	26A/418	STRATHMORE	2593880	
Housing NZ					
Corp	LOT 2 DP 15181	832/54	STRATHMORE	2589440	
Housing NZ					
Corp	LOT 3 DP 21627	50C/753	STRATHMORE	2589260	
Housing NZ					
Corp	LOT 3 DP 21627	50C/753	STRATHMORE	2589270	

- -

AGENCY	REF		Property ID	
Housing NZ				
Corp	LOT 2 DP 22185	45C/206	STRATHMORE	2589330
Housing NZ				
Corp	LOT 2 DP 15181	832/54	STRATHMORE	2589420
Housing NZ				
Corp	LOT 7 DP 20298	54C/364	STRATHMORE	2588740
Housing NZ				
Corp	LOT 1 DP 85318	53A/994	STRATHMORE	2589140
Housing NZ				
Corp	LOT 2 DP 85318	53A/995	STRATHMORE	2589150
Housing NZ			_	
Corp	LOT 135 DP 15452	45C/280	STRATHMORE	2586850
Housing NZ				
Corp	LOT 37 DP 15414	48C/119	STRATHMORE	2588000
Housing NZ				
Corp	LOT 3 DP 34097	46C/310	STRATHMORE	2583970
Housing NZ		1.50/000		
Corp	LOT 28 DP 15414	45C/208	STRATHMORE	2584180
Housing NZ		450/075		
Corp	LOT 152 DP 15452	45C/275	STRATHMORE	2582690
Housing NZ		100/101		
Corp	LOT 1 DP 33862	48C/424	STRATHMORE	2582770
Housing NZ		450/040	OTDATUNODE	0500000
Corp	LOT 5 DP 33862	45C/210	STRATHMORE	2582820
Housing NZ		400/710	OTDATUMODE	0500000
Corp	LOT 2 DP 81843	48B/718	STRATHMORE	2583090
Housing NZ	LOT 46 DD 18506	400/440	STRATUMORE	0501010
Corp	LOT 46 DP 18596	48C/442	STRATHMORE	2581310
Housing NZ		E1D/070	STRATHMORE	
Corp	LOT 68 DP 15452	51D/376	STRATHMORE	2579770
Housing NZ Corp		E1D/070		0570700
Housing NZ	LOT 68 DP 15452	51D/376	MIRAMAR	2579790
		450/050	STRATHMORE	0570000
Corp	LOT 10 DP 20615	45C/258	STRATHMORE	2579860



AGENCY	LEGAL DESCRIPTION	TITLE	ADDRESS	Property ID	
Housing NZ					
Corp	LOT 3 DP 24132	48C/40	STRATHMORE	2579950	
Housing NZ					
Corp	LOT 5 DP 24132	45C/340	STRATHMORE	2579980	
Housing NZ					
Corp	LOT 7 DP 15414	50C/756	STRATHMORE	2578180	
Housing NZ					
Corp	LOT 13 DP 15452	51A/165	STRATHMORE	2568670	
Housing NZ					
Corp	LOT 13 DP 15452	51A/165	STRATHMORE	2568690	
Housing NZ					
Corp	LOT 2 DP 88566	56B/190	STRATHMORE	2568720	
Housing NZ	_				
Corp	LOT 21 DP 15452	51A/168	STRATHMORE	2568790	
Housing NZ		_			
Corp	LOT 21 DP 15452	51A/168	STRATHMORE	2568810	
Housing NZ					
Corp	LOT 21 DP 15452	51A/168	STRATHMORE	2568820	
Housing NZ					
Corp	LOT 5 DP 15414	50C/755	STRATHMORE	2568360	
Housing NZ					
Corp	LOT 5 DP 15414	50C/755	STRATHMORE	2568370	
Housing NZ					
Corp	LOT 1 DP 83290	50B/516	STRATHMORE	2568400	
Housing NZ					
Corp	LOT 211 DP 15452	51D/723	STRATHMORE	2568590	
Housing NZ					
Corp	LOT 211 DP 15452	51D/723	STRATHMORE	2568600	
Housing NZ					
Corp	LOT 211 DP 15452	51D/723	STRATHMORE	2568620	
Housing NZ					
Corp	LOT 2 DP 87461	55A/177	STRATHMORE	2568240	
Housing NZ					
Corp	LOT 93 DP 15452	832/58	STRATHMORE	2567300	

-- -

ART

AGENCY	LEGAL DESCRIPTION	TITLE	ADDRESS	Property ID	
Housing NZ					
Corp	LOT 2 DP 18289	51D/766	STRATHMORE	2567460	
Housing NZ					
Corp	LOT 2 DP 88147	55B/506	STRATHMORE	2567480	
Housing NZ					
Corp	LOT 2 DP 29627	50C/775	STRATHMORE	2567170	
Housing NZ					
Corp	LOT 4 DP 20615	45C/256	STRATHMORE	2567200	
Housing NZ					
Corp	PT LOT 6 DP 20615	46C/306	STRATHMORE	2567230	
Housing NZ					
Corp	LOT 2 DP 86295	54A/129	STRATHMORE	2567240	
Housing NZ					
Corp	LOT 1 DP 76847	43B/119	STRATHMORE	2557880	
Housing NZ					
Corp	LOT 15 DP 15452	51A/166	STRATHMORE	2557890	
Housing NZ					
Corp	LOT 25 DP 15452	51A/169	STRATHMORE	2557990	
Housing NZ					
Corp	LOT 32 DP 15452	51A/325	STRATHMORE	2558070	
Housing NZ					
Corp	LOT 77 DP 11187	45C/139	MIRAMAR	2550750	
Housing NZ			_		
Corp	LOT 9 DP 23718	48C/371	STRATHMORE	2801540	
Housing NZ			_		
Corp	LOT 10 DP 23718	46B/15	STRATHMORE	2801550	
Housing NZ			_		
Corp	LOT 2 DP 86115	53D/590	STRATHMORE	2738220	
Housing NZ					
Corp	LOT 46 DP 23091	44A/751	STRATHMORE	2733880	
Housing NZ					
Corp	LOT 4 DP 86725	54B/299	STRATHMORE	2737360	
Housing NZ					
Corp	LOT 6 DP 22265	52D/900	STRATHMORE	2726690	



AGENCY	LEGAL DESCRIPTION	LEGAL DESCRIPTION TITLE ADDRESS REF		Property ID	
Housing NZ					
Corp	LOT 2 DP 23569	44A/749	STRATHMORE	2733800	
Housing NZ					
Corp	LOT 43 DP 23808	49B/609	STRATHMORE	2737250	
Housing NZ					
Corp	LOT 55 DP 23808	49B/613	STRATHMORE	2737660	
Housing NZ					
Corp	LOT 4 DP 23808	49B/619	STRATHMORE	2737320	
Housing NZ					
Corp	LOT 2 DP 31158	8D/642	STRATHMORE	2738020	
Housing NZ					
Corp	LOT 3 DP 24722	49B/607	STRATHMORE	2738050	
Housing NZ					
Corp	LOT 37 DP 23808	49B/616	STRATHMORE	2738160	
Housing NZ					
Corp	LOT 55 DP 23808	49B/613	STRATHMORE	2737650	
Housing NZ					
Corp	LOT 58 DP 5054	51A/512	STRATHMORE	1668770	
Housing NZ					
Corp	LOT 1 DP 80630	47B/48	STRATHMORE	2776860	
Housing NZ					
Corp	LOT 25 DP 15452	_51A/169	STRATHMORE	2557980	
Housing NZ					
Corp	LOT 29 DP 15452	51A/171	STRATHMORE	2558040	
Housing NZ					
Corp	LOT 2 DP 87221	54D/573	STRATHMORE	2567220	
Housing NZ					
Corp	LOT 1 DP 86295	54A/128	STRATHMORE	2567250	
Housing NZ					
Corp	LOT 1 DP 86088	53D/393	STRATHMORE	2567420	
Housing NZ					
Corp	LOT 5 DP 15452	51D/721	STRATHMORE	2568380	
Housing NZ					
Corp	LOT 1 DP 83290	50B/516	STRATHMORE	2568410	



Housing NZ	LOT 10 DP 15452	51D/722	STRATHMORE	2568550
Housing NZ Corp	• •••		STRATHMORE	2569550
Corp I	LOT 13 DP 15452			2000000
	LOT 13 DP 15452			
Housing NZ		51A/165	STRATHMORE	2568680
	LOT 2 DP 23184	51A/167	STRATHMORE	2568740
Housing NZ				
	LOT 21 DP 15452	51A/168	STRATHMORE	2568800
Housing NZ				
	LOT 6 DP 15414	46C/302	STRATHMORE	2578160
Housing NZ			_	
	LOT 68 DP 15452	51D/376	STRATHMORE	2579780
Housing NZ				
	LOT 11 DP 20615	51A/324	STRATHMORE	2579880
Housing NZ				
	PT LOT 85 DP 15452	46C/307	STRATHMORE	2579970
Housing NZ		100/110		
	LOT 46 DP 18596	48C/442	STRATHMORE	2581300
Housing NZ		450/000		
	LOT 4 DP 34097	45C/260	STRATHMORE	2583980
Housing NZ		450/004		0500000
	LOT 1 DP 26281	45C/284	STRATHMORE	2586830
Housing NZ		450/070		0500100
Corp I Housing NZ	LOT 181 DP 15452	45C/273	STRATHMORE	2589160
	LOT 3 DP 21627	50C/753	STRATHMORE	2580280
Housing NZ		500/755		2589280
	LOT 27 DP 15414	50C/754	STRATHMORE	2589300
Housing NZ	LOT 27 DF 10414	500/154		2009300
	LOT 2 DP 15181	832/54	STRATHMORE	2589430
Housing NZ		002/04		2309430
e	LOT 2 DP 51218	21B/382	STRATHMORE	2597410
Housing NZ		210/002		2397410
	LOT 25 DP 18596	49B/623	STRATHMORE	2600380



AGENCY	LEGAL DESCRIPTION	TITLE	ADDRESS	Property ID	
Housing NZ					
Corp	LOT 92 DP 18596	51A/424	STRATHMORE	2620900	
Housing NZ					
Corp	PT LOT 50 DP 18596	45C/146	STRATHMORE	2624450	
Housing NZ					
Corp	LOT 40 DP 22265	52D/892	STRATHMORE	2725950	
Housing NZ					
Corp	LOT 2 DP 54375	50C/978	STRATHMORE	2726050	
Housing NZ					
Corp	LOT 3 DP 85800	53C/446	STRATHMORE	2726160	
Housing NZ					
Corp	LOT 2 DP 85800	53C/445	STRATHMORE	2726190	
Housing NZ					
Corp	LOT 22 DP 22265	52 D /896	STRATHMORE	2726260	
Housing NZ					
Corp	LOT 2 DP 26280	52D/904	STRATHMORE	2726360	
Housing NZ					
Corp	LOT 16 DP 22265	52D/897	STRATHMORE	2726510	
Housing NZ					
Corp	LOT 8 DP 22265	52D/893	STRATHMORE	2726540	
Housing NZ					
Corp	LOT 5 DP 22265	52D/899	STRATHMORE	2726640	
Housing NZ					
Corp	LOT 6 DP 22265	52D/900	STRATHMORE	2726670	
Housing NZ					
Corp	LOT 2 DP 87105	54D/252	STRATHMORE	2728250	
Housing NZ		100/05-			
Corp	LOT 6 DP 27905	48C/265	STRATHMORE	2728320	
Housing NZ					
Corp	LOT 5 DP 22373	52D/906	STRATHMORE	2728510	
Housing NZ					
Corp	LOT 4 DP 22373	52D/907	STRATHMORE	2728540	
Housing NZ					
Corp	LOT 2 DP 22373	52D/909	STRATHMORE	2728580	



AGENCY	LEGAL DESCRIPTION	TITLE	ADDRESS	Property ID	
Housing NZ					
Corp	LOT 3 DP 22631	52D/903	STRATHMORE	2733280	
Housing NZ					
Corp	LOT 21 DP 22863	48C/919	STRATHMORE	2733490	
Housing NZ					
Corp	LOT 52 DP 23808	48C/428	STRATHMORE	2733700	
Housing NZ					
Corp	LOT 43 DP 23091	44A/750	STRATHMORE	2733950	
Housing NZ					
Corp	LOT 12 DP 23808	46B/290	STRATHMORE	2736750	
Housing NZ					
Corp	LOT 44 DP 23808	49B/610	STRATHMORE	2737230	
Housing NZ					
Corp	LOT 1 DP 55036	46C/986	STRATHMORE	2737260	
Housing NZ					
Corp	LOT 1 DP 24722	49B/606	STRATHMORE	2737620	
Housing NZ					
Corp	LOT 55 DP 23808	49B/613	STRATHMORE	2737670	
Housing NZ					
Corp	LOT 54 DP 23808	48C/430	STRATHMORE	2737700	
Housing NZ					
Corp	LOT 1 DP 55392	46C/919	STRATHMORE	2738110	
Housing NZ					
Corp	LOT 4 DP 88020	55C/596	STRATHMORE	2738170	
Housing NZ					
Corp	LOT 1 DP 88020	55C/593	STRATHMORE	2738200	
Housing NZ					
Corp	LOTS 1,2 DP 25392	50C/743	STRATHMORE	2739470	
Housing NZ					
Corp	LOTS 1,2 DP 25392	50C/743	STRATHMORE	2739490	
Housing NZ					
Corp	LOTS 1,2 DP 25392	50C/743	STRATHMORE	2739520	
Housing NZ					
Corp	LOTS 1,2 DP 25392	50C/743	STRATHMORE	2739590	



AGENCY	LEGAL DESCRIPTION	TITLE REF	ADDRESS	Property ID	
Housing NZ			n		
Corp	LOTS 1,2 DP 25392	50C/743	STRATHMORE	2739610	
Housing NZ					
Corp	LOTS 1,2 DP 25392	50C/743	STRATHMORE	2739680	
Housing NZ					
Corp	LOTS 1,2 DP 25392	<u>5</u> 0C/743	STRATHMORE	2739700	
Housing NZ					
Corp	LOTS 1,2 DP 25392	50C/743	STRATHMORE	2739770	
Housing NZ					
Corp	LOTS 1,2 DP 25392	50C/743	STRATHMORE	2739790	
Housing NZ					
Corp	PT LOT 7 DP 23091	52D/316	STRATHMORE	2739850	
Housing NZ		1			
Corp	PT LOT 7 DP 23091	52D/316	STRATHMORE	2739880	
Housing NZ					
Corp	PT LOT 7 DP 23091	52D/316	STRATHMORE	2739970	
Housing NZ					
Corp	PT LOT 7 DP 23091	52D/316	STRATHMORE	2740000	
Housing NZ					
Corp	PT LOT 7 DP 23091	52D/316	STRATHMORE	2740030	
Housing NZ					
Corp	LOT 3 DP 23718	48C/371	STRATHMORE	2741000	
Housing NZ					
Corp	LOT 32 DP 15452	51A/325	STRATHMORE	2558060	
Housing NZ					
Corp	LOT 3 DP 29627	6B/46	STRATHMORE	2567180	
Housing NZ		1.50/055			
Corp	LOT 14 DP 20615	45C/259	STRATHMORE	2567400	
Housing NZ					
Corp	LOT 2 DP 86088	53D/394	STRATHMORE	2567410	
Housing NZ					
Corp	LOT 10 DP 15452	51D/722	STRATHMORE	2568560	
Housing NZ					
Corp	LOT 1 DP 88566	56B/189	STRATHMORE	2568710	

 \sim

 \sim

AGENCY	LEGAL DESCRIPTION	TITLE REF	ADDRESS	Property I
Housing NZ				
Corp	LOT 68 DP 15452	51D/376	STRATHMORE	2579800
Housing NZ				
Corp	LOT 14 DP 16890	45C/323	STRATHMORE	2581360
Housing NZ Corp	LOT 2 DP 15181	832/54	STRATHMORE	2589410
Housing NZ		032/34	STRATHWORE	2589410
Corp	LOT 2 DP 54643	26A/418	STRATHMORE	2593860
Housing NZ				200000
Corp	LOT 4 DP 26186	45C/209	STRATHMORE	2593990
Housing NZ				
Corp	LOT 13 DP 17237	45C/322	STRATHMORE	2610980
Housing NZ				
Corp	LOT 1 DP 85214	53A/742	STRATHMORE	2613840
Housing NZ				
Corp	LOT 43 DP 18596	45C/156	STRATHMORE	2624530
Housing NZ				
Corp	LOT 3 DP 85800	53C/446	STRATHMORE	2726130
Housing NZ				
Corp	LOT 1 DP 85800	53C/444	STRATHMORE	2726220
Housing NZ		500/447		0700000
Corp	LOT 4 DP 85800	53C/447	STRATHMORE	2726320
Housing NZ Corp	LOT 4 DP 85800	53C/447	STRATHMORE	2726330
Housing NZ		530/447	STRATHWORE	2720330
Corp	LOT 14 DP 22265	52D/898	STRATHMORE	2726460
Housing NZ				2720400
Corp	LOT 14 DP 22265	52D/898	STRATHMORE	2726470
Housing NZ				
Corp	LOT 9 DP 22265	52D/894	STRATHMORE	2726570
Housing NZ				
Corp	LOT 6 DP 22265	52D/900	STRATHMORE	2726680
Housing NZ				
Corp	LOT 17 DP 22863	48C/923	STRATHMORE	2728390

397

	NCY LEGAL DESCRIPTION	TITLE	ADDRESS	Property ID
Housing				
Corp	LOT 1 DP 87648	55A/712	STRATHMORE	2728590
Housing		400/004		0700400
Corp Housing	LOT 2 DP 23101	48C/921	STRATHMORE	2730180
Corp	LOT 2 DP 83100	49C/973	STRATHMORE	2733610
Housing		430/3/3	STRATINORL	2733010
Corp	LOT 24 DP 22863	48C/918	STRATHMORE	2733630
Housing				2,00000
Corp	LOT 1 DP 26828	44A/753	STRATHMORE	2733870
Housing				
Corp	LOT 45 DP 23808	49B/611	STRATHMORE	2737200
Housing	NZ			
Corp	LOT 5 DP 23808	49B/620	STRATHMORE	2737300
Housing	NZ			
Corp	LOT 2 DP 86725	54B/297	STRATHMORE	2737380
Housing				
Corp	LOT 1 DP 86725	54B/296	STRATHMORE	2737390
Housing				
Corp	LOT 2 DP 31158	8D/642	STRATHMORE	2738040
Housing				
Corp	LOT 38 DP 23808	49B/617	STRATHMORE	2738130
Housing				0700010
Corp Housing	LOT 1 DP 86115	53D/589	STRATHMORE	2738210
Corp	LOT 3 DP 86115	53D/591	STRATHMORE	2738230
Housing		330/331	STRATIMORE	2736230
Corp	LOTS 1,2 DP 25392	50C/743	STRATHMORE	2739460
Housing			OTHATTIMOTIE	2753400
Corp	LOTS 1,2 DP 25392	50C/743	STRATHMORE	2739560
Housing				
Corp	LOTS 1,2 DP 25392	50C/743	STRATHMORE	2739650
Housing				
riousing	LOTS 1,2 DP 25392	50C/743	STRATHMORE	2739740

AGENCY	LEGAL DESCRIPTION	TITLE ADDRESS REF		Property ID
Housing NZ				
Corp	PT LOT 7 DP 23091	52D/316	STRATHMORE	2739820
Housing NZ				
Corp	PT LOT 7 DP 23091	52D/316	STRATHMORE	2739900
Housing NZ				
Corp	PT LOT 7 DP 23091	52D/316	STRATHMORE	2739910
Housing NZ				
Corp	PT LOT 7 DP 23091	52D/316	STRATHMORE	2739990
Housing NZ				
Corp	PT LOT 7 DP 23091	52D/316	STRATHMORE	2740010
Housing NZ		400/074		0740000
Corp Housing NZ	LOT 3 DP 23718	48C/371	STRATHMORE	2740990
Corp	LOT 1 DP 24889	49B/615		0740000
Housing NZ	LOT T DF 24669	490/015	STRATHMORE	2743680
Corp	LOT 2 DP 76847	43B/120	STRATHMORE	2557870
Housing NZ		430/120	STRATTIMORE	2337870
Corp	LOT 211 DP 15452	51D/723	STRATHMORE	2568610
Housing NZ			OTTATIMOTIE	2300010
Corp	LOT 6 DP 33862	46C/309	STRATHMORE	2588030
Housing NZ				
Corp	LOT 4 DP 30168	48C/433	STRATHMORE	2726090
Housing NZ				
Corp	LOT 1 DP 23570	52D/317	STRATHMORE	2726440
Housing NZ				
Corp	LOT 4 DP 23808	49B/619	STRATHMORE	2737330
Housing NZ				
Corp	LOT 2 DP 31158	8D/642	STRATHMORE	2738010
Housing NZ				
Corp	LOT 1 DP 82727	49C/35	STRATHMORE	2738250
Housing NZ				
Corp	PT LOT 7 DP 23091	52D/316	STRATHMORE	2739940
Housing NZ				
Corp	LOT 2 DP 22373	52D/909	STRATHMORE	2728570

- · · - · ·

CUECY

AGENCY	LEGAL DESCRIPTION	TITLE	ADDRESS	Property ID
Housing NZ				
Corp	LOT 17 DP 22863	48C/923	STRATHMORE	2728400
Housing NZ				
Corp	LOT 12 DP 23091	51A/553	STRATHMORE	2728210
Housing NZ				
Corp	LOT 5 DP 22265	52D/899	STRATHMORE	2726620
Housing NZ				
Corp	LOT 2 DP 57350	46C/988	STRATHMORE	2726420
Housing NZ				
Corp	LOT 2 DP 85800	53C/445	STRATHMORE	2726180
Housing NZ				
Corp	LOT 1 DP 28511	F4/1146	STRATHMORE	2726080
Housing NZ				
Corp	LOT 3 DP 85800	53C/446	STRATHMORE	2726150
Housing NZ				
Corp	LOT 41 DP 22265	52D/891	STRATHMORE	2725980
Housing NZ				
Corp	LOT 34 DP 18596	48C/48	STRATHMORE	2624690
Housing NZ				
Corp	LOT 2 DP 87402	54D/950	STRATHMORE	2620920
Housing NZ				
Corp	LOT 75 DP 15490	45C/142	STRATHMORE	2596320
Housing NZ				
Corp	LOT 27 DP 15414	50C/754	STRATHMORE	2589290
Housing NZ				
Corp	LOT 3 DP 19953	46C/303	STRATHMORE	2589190
Housing NZ				
Corp	LOT 3 DP 33862	48C/425	STRATHMORE	2582800
Housing NZ				
Corp	LOT 11 DP 20615	51A/324	STRATHMORE	2579870
Housing NZ				
Corp	LOT 7 DP 15414	50C/756	STRATHMORE	2578170
Housing NZ				
Corp	LOT 3 DP 23184	51A/172	STRATHMORE	2568750



 \sim

AGENCY	LEGAL DESCRIPTION	TITLE	ADDRESS	Property ID	
Housing NZ					
Corp	LOT 5 DP 15452	51D/721	STRATHMORE	2568390	
Housing NZ					
Corp	LOT 2 DP 86684	54B/233	STRATHMORE	2558010	
Housing NZ					
Corp	LOT 1 DP 86684	54B/232	STRATHMORE	2558020	
Housing NZ					
Corp	LOT 1 DP 88147	55B/505	STRATHMORE	2567470	
Housing NZ		,			
Corp	LOT 1 DP 33862	48C/424	STRATHMORE	2582780	
Housing NZ					
Corp	LOT 3 DP 21627	50C/753	STRATHMORE	2589250	
Housing NZ					
Corp	LOT 1 DP 87332	54D/798	STRATHMORE	2593910	
Housing NZ					
Corp	LOT 24 DP 16890	45C/324	STRATHMORE	2610970	
Housing NZ		504 540	070 47 10 40 0 0		
Corp	LOT 2 DP 85214	53A/743	STRATHMORE	2613850	
Housing NZ		505/004		0705070	
Corp	LOT 41 DP 22265	52D/891	STRATHMORE	2725970	
Housing NZ		500/440		0700000	
Corp	LOT 5 DP 85800	53C/448	STRATHMORE	2726300	
Housing NZ	LOT 1 DP 55219	46B/99	STRATUMORE	0700010	
Housing NZ		400/99	STRATHMORE	2726610	
Corp	LOT 2 DP 57886	27A/452	STRATHMORE	2728420	
Housing NZ	COT 2 DF 57880	2770452	STRATHWORE	2720420	
Corp	LOT 2 DP 22863	48C/922	STRATHMORE	2728450	
Housing NZ		400/922		2120400	
Corp	LOT 2 DP 83112	49C/1000	STRATHMORE	2730160	
Housing NZ		430/1000		2730100	
Corp	LOT 2 DP 56930	46C/918	STRATHMORE	2733780	
Housing NZ					
Corp	LOT 50 DP 23808	48C/427	STRATHMORE	2737980	

____ _ _



AGENCY	LEGAL DESCRIPTION	TITLE	ADDRESS	Property ID
Housing NZ				
Corp	LOT 2 DP 15452	51D/720	STRATHMORE	2568420
Housing NZ				
Corp	LOT 13 DP 15452	<u>51A/165</u>	STRATHMORE	2568700
Housing NZ				
Corp	LOT 5 DP 17237	50A/90	STRATHMORE	2581500
Housing NZ		Į		
Corp	LOT 2 DP 54643	26A/418	STRATHMORE	2593870
Housing NZ			_	
Corp	LOT 2 DP 53844	46C/985	STRATHMORE	2726010
Housing NZ				
Corp	LOT 1 DP 85800	53C/444	STRATHMORE	2726210
Housing NZ				
Corp	LOT 52 DP 23091	51A/558	STRATHMORE	2728230
Housing NZ		50.0/00		
Corp	LOT 5 DP 17237	50A/90	STRATHMORE	2581510
Housing NZ				0500000
Corp	LOT 68 DP 5054	50A/556	STRATHMORE	2500220
Housing NZ Corp		500/004		0700500
Housing NZ	LOT 9 DP 22265	52D/894	STRATHMORE	2726560
Corp	LOT 5 DP 23808	49B/620	STRATHMORE	0707000
Housing NZ		490/020		2737290
Corp	PT LOT 7 DP 22265	52D/901	STRATHMORE	2726700
Housing NZ		320/301	STRATIMONE	2720700
Corp	LOT 38 DP 23808	49B/617	STRATHMORE	2738140
Housing NZ				
Corp	LOT 4 DP 350242	205549	STRATHMORE	6000341
Housing NZ				
Corp	LOT 5 DP 350242	205550	STRATHMORE	6000340
Housing NZ				
Corp	LOT 1 DP 27905	22D/484	STRATHMORE	6001004
Housing NZ				
Corp	LOT 2 DP 350242	205547	STRATHMORE	4002900



402

Transit New Zealand properties

Property name	ID Number	ADDRESS	LEGAL DESCRIPTION
Part Railway reserve (sectn 16 Hutt reg district)	90001	Tranz Rail land near SH2/Dowse Drive	0.1171 hectares more or less, being Sections 1 & 2 SO 341776
Percy's Reserve	90014	SH2	0.7507 hectares more or less, being Part Section 4 Hutt District
Thorndon Quay - motorway piers ex lashlie	90015	Thorndon Quay 243	0.0010 hectares more or less, being Secs 3 & 4 SO 347618
Buckle Street 60	90036	60 Buckle Street	0.3910 hectares, being Part Sections 226 and 1151 Town of Wellington. All computer freehold register 288861.
Abel Smith Street; 77 - Land	260003	77 Abel Smith Street	0.0248 hectares more or less, being Part Section 94 Town of Wellington
Abel Smith Street; 81, Newmans (removed)	260004	81 Abel Smith Street	0.2813 hectares more or less, being Lots 1 & 2 DP 17632 & Lot 19 DP 1349
Abel Smith Street; 89 - Land	260005	89 Abel Smith Street	0.0346 hectares more or less, being Lot 2 DP 549
Abel Smith Street; 126 - Land	260006	126 Abel Smith Street	0.0121 hectares more or less, being Lot 3 DP 626
Abel Smith St; 130 - Carpark	260007	130 Abel Smith Street	0.0161 hectares more or less, being Lot 1 DP 626
Abel Smith St; 132B - Building (removed)	260008	132B Abel Smith Street	0.0864 hectares more or less, being Lots 1, 2 & 3 DP 4151 & Pt Sec 113 TN of Wellington
Arthur Street; 8 - House (removed)	260023	8 Arthur Street	0.0122 hectares more or less, being Lot 2 DP 6814

A F J

Property name	ID Number	ADDRESS	LEGAL DESCRIPTION
Arthur Street; 10 - Land	260024	10 Arthur Street	0.0151 hectares more or less, being Lot 1 DP 6814
Arthur Street; 12 - Land	260025	12 Arthur Street	0.0228 hectares more or less, being Lot 36 Deeds Plan 28
Arthur Street; 14-16 - Land	260026	14-16 Arthur Street	0.0456 hectares more or less, being Lots 30 & 33 Deeds Plan 28
Arthur Street; 18-20 - Shop (removed)	260027	18-20 Arthur Street	0.1317 hectares more or less, being Pt Lot 1 DP 26058, Pt Lot 10 DP 32281 & Lot 2 Deeds Plan 28
Arthur Street; 22-24 - Garages (removed)	260028	22-24 Arthur Street	0.0342 hectares more or less, being Pt lot 18 & Lot 21 Deeds Plan 28
Arthur Street; 26 - Land	260029	26 Arthur Street	0.0214 hectares more or less, being Pt Lot 18 Deeds Plan 28
Arthur Street; 28 - House (removed)	260030	28 Arthur Street	0.0173 hectares more or less, being pt Lot 18 Deeds Plan 28
Arthur Street; 30 - Building	260031	30 Arthur Street	0.0293 hectares more or less, being pt Lot 18 Deeds Plan 28
Arthur Street; 32 - House (removed)	260032	32 Arthur Street	0.0152 hectares more or less, being pt Lot 15 Deeds Plan 28
Arthur Street; 34 - Carpark	260033	34 Arthur Street	0.0152 hectares more or less, being pt Lot 15 Deeds Plan 28
Arthur Street; 36 - Building (removed)	260034	36 Arthur Street	0.0234 hectares more or less, being Lot 1 DP 24941
Arthur Street; 38 - Land	260035	38 Arthur Street	0.0107 hectares more or less, being Lot 3C Deeds Plan 28
Austin St; 138 - 3 Flats	260036	138 Austin Street	0.0607 hectares more or less, being Lot 1 DP 59631

	ID Number	ADDRESS	LEGAL DESCRIPTION
Austin St; 142 - 2 Flats	260037	142 Austin Street	0.0193 hectares more or less, being Lot 2 DP 5718
Bowen Street; Ballantrae Carpark	260054	Ballantrae Place carpark	0.1057 hectares more or less, being Pt Lot 1 A Plan 1599, Pt Lot 4 DP 2, Pt Lot 1 E 1225, Pt Lots 1 & 2 DP 5362, Pt Lots 1 & 2 DP 7845, Pt Secs 1 & 2 SO 27854, Pt S 4 SO 20883, and Pt Secs 524 & 525 Town of Wellington. Subject to Survey
Broughectaresm St; 145 - 2 Flats	260055	145 Brougham Street	0.0362 hectares, being Part Lot 2 DP 1172.
Brougham St; 151 - 2 Flats	260057	151 Brougham Street	0.0373 hectares, being Part Lot 4 DP 1172.
Buckle Street; - Ex Saint Pats	260059	22 Buckle Street	1.0066 hectares more or less, being Pt Lot 1 & Lots 2, & 4 A Plan 71, Lot 1 A Plan and Pts Sections 256, 257, 263 & 264 Town of Wellington
Buller St; 8 - 2 Flats	260061	8 Buller Street	0.0411 hectares more or less, being Pt Lot 6 DP 2681 and Pt Lots 1 and 2 DP 104
Buller St; 8 - 2 Flats Buller St; 12 - House	260061	8 Buller Street 12 Buller Street	0.0411 hectares more or less, being Pt Lot 6 DP 2681 and Pt Lots 1 and 2 DP 104 0.0443 hectares more or less, being Lot 8 DP 2681

Property name	ID Number	ADDRESS	LEGAL DESCRIPTION
Buller St; 29 - Land	260064	29 Buller Street	0.0308 hectares more or less being Part Lots 17 and 18 DP 577. Part GN 091681.1.
Buller St; 31 - Carpark	260065	Buller Street	0.0553 hectares more or less being Part Lots 8 and 9 DP 1511 and Part Lot 1 DP 18520. All GN A004163. 0.0173 hectares more or less being Part Lot 6 DP 1511. All GN 955496.
Buller St; 33 - Land	260066	33 Buller Street	0.0325 hectares more or less being Part Lots 18 and 19 DP 577. Balance GN 486035.1.
Buller St; 34 - House & Garage	260067	34 Buller Street	0.0250 hectares more or less, being Lot 2 DP 577
Bolton Street Overbridge	260071	Bolton Street Overbridge	0.3000 hectares more or less, being Pt Lot 1 A Plan 803, Pts Lots 1 DP 2355, Pts Lot 1 DP 8370 (SO 26952) and Lot 1 & Pts Lots 2 & 3 DP 9921. Subject to survey
Cornish Street, 13 - Buildings	260078	13 Cornish Street	0.6361 hectares more or less, being Lots 6, 7, 8, 9, 10, 11, & 12 DP 33346
Cuba St; 270-274 - House (relocated)	260083	270-274 Cuba Street	0.0227 hectares more or less, being Pt Secs 97 & 99 Town of Wellington. All computer register 246481
Cuba St; 283-285 - Carpark	260084	283-285 Cuba Street	0.0429 hectares more or less, being Pt Sec 102 Town of Wellington
Cuba St; 287 - 2 Shops & Flat	260085	287 Cuba Street	0.0261 hectares more or less, being Lot 3B Deeds Plan 28
Cuba St; 289-291 & 40 Arthur St (relocated)	260086	289-291 Cuba St & 40 Arthur St	0.0247 hectares more or less, being Lots 1 & 2 A Plan 1078



- - -

406

- -

Property name	ID Number	ADDRESS	LEGAL DESCRIPTION
Dowse Drive; North of - Land	260107	North of Dowse Drive	2.8354 hectares more or less, being Part Subdivisions 13, 15, 16, 19 and 20 of Section 16 Hutt District.
Dufferin St; 1-7 - Land	260109	1-7 Dufferin Street	0.2549 hectares more or less, being Lot 1 DP 62390 & Sec 2 SO 328966
Ellice Street; 5-5A - Building	260120	5-5A Ellice Street	0.0139 hectares more or less, being Pt Lot 9 DP 15
Ellice Street; 7 - Shop	260121	7 Ellice Street	0.0216 hectares more or less, being Lot 1 DP 26700
Ellice Street; 9 - Shop & Flat	260122	9 Ellice Street	0.0202 hectares more or less, being Pt Lot 17 DP 15
Ellice Street; 11-13 - Caryard	260123	11-13 Ellice Street	0.0228 hectares more or less, being Pt Lot 18 DP 15
Evelyn Place - Land	260124	Cnr Victoria & Webb	0.0239 hectares more or less, being Pt Sec 1435 Town of Wellington and Sec 93 Town of Wellington
Footscray Avenue; 4 - Cottage	260144	4 - 6 Footscray Avenue	0.1346 hectares more or less, being Pt Sec 98 Town of Wellington
Footscray Avenue; 8 - Cottage	260146	8 Footscray Avenue	0.1273 hectares more or less, being Pts Sec 98 Town of Wellington

_ _ _

. . . .



407

 \sim

Property name	ID Number	ADDRESS	LEGAL DESCRIPTION
Ghuznee St; 131 - Carpark	260162	131 Ghuznee Street	0.0833 hectares more or less, being Pt Lot 3 A Plan 152 & Pts Lot 6 A Plan 152 and Pts Lots 11 & 12 DP 577. Area subject to survey
Ghuznee St; 138 - Land	260163	138 Ghuznee Street	0.2309 hectares more or less, being Lots 1 & 2 DP 1016, Pts Sec 1 SO 31188, Pt Lot15 & 16 Deeds Plan 115, Pt Sec 1357 Town of Wellington, Pt Lot 1 DP 13915, Pt Lots 3, 4, 5 & 6 DP 1016, Pt Lot 1 A Plan 1306, Pt Sec 163 Town of Wellington, Pt Lot 6 DP 9, Lot 1 & Pt Lot 2 DP 8784, Pt Lot 1 DP 888, Lots 1 & 2 DP 8446 and Lot 1 & Pt Lot 2 A Plan 1315. Area subject to Survey
Ghuznee St; 139 - Land	260164	Cnr with 2 Buller Street	0.0296 hectares more or less, being Pt Lot 1 DP 10472
Ghuznee St; 141 - 2 Flats	260165	141 Ghuznee Street	0.0239 hectares more or less, being Pt Lot 2 DP 10472
Tinakori Site - Hawkestone St; Land	260175	Hawkestone Street	0.1392 hectares more or less, being Pts Sec 566 Town of Wellington, Pt Sec 1236 Town of Wellington, Pts Lot 1, 2, 12 &13 DP 3162 and Pt Lot 14 DP 3162. Subject to survey
Hill St; 95 (prev 89-91) -PART SOLD	260180	95 (prev 89 - 91) Hill Street	0.1028 hectares more or less, being Lot 1 DP 23, Pts Lot 2 DP 6202 and Pt Sec 524 Town of Wellington. Subject to survey
Hill St; 105-105A - Land	260181	105-105A Hill Street	0.0165 hectares more or less, being Pts Sec 523 Town of Wellington. Subject to survey
Hill St; 107 - Land	260182	107 Hill Street	0.1265 hectares more or less, being Lot 2 DP 38133

—



Property name	ID Number	ADDRESS	LEGAL DESCRIPTION
Hutt Road; Motorcentre - Land	260186	Hutt Road	0.3026 hectares more or less, being Secs 3 & 5 SO 36654, Pt Lots 1 & 2 DP 11786 and Lot 1 DP 12263
Hutt Road; 424 - House	260187	424 Hutt Road	0.0508 hectares more or less, being Lot 1 DP 2407.
Hutt Road; 422 - House	260188	422 Hutt Road	0.0536 hectares more or less, being Lot 2 DP 2407
Johnsonville; Pumping Station	260201	Johnsonville off-ramp SH1	2.4133 hectares more or less, being Sec 204 Porirua District, Pt Lots 13, 14, 15, 16 & 17 Blk VIII DP 2442. Subject to survey
Kelvin Grove; 9 & 11 - Carpark	260218	9 + 11 Kelvin Grove	0.0556 hectares more or less, being Pt Sec 104 Town of Wellington
Kensington St; 13 – House removed	260222	13 Kensington Street	0.0294 hectares more or less being Lot 6 DP 1349. All GN 87513
Kensington St; 14 - House	260223	14 Kensington Street	0.0301 hectares more or less, being Lot 17 DP 1349
Kensington St; 15 - Building (removed)	260224	15 Kensington Street	0.0301 hectares more or less being Lot 7 & Pt Lot 8 DP 1349
Kensington St; 16-18 - Land	260225	16-18 Kensington Street	0.1396 hectares more or less, being Lot 19 DP 1349: Lot 18 now legal road - 531271.1
Kensington St 17-19 – Carpark	260226	17-19 Kensington Street	0.0584 hectares more or less being Lot 8 and 9 DP 1349. Part GN 954022

.



- -

Property name	ID Number	ADDRESS	LEGAL DESCRIPTION
Kensington St; 20-24 - Land	260227	20-24 Kensington Street	0.1098 hectares more or less, being Pts Lot 11 DP 549, Pts Lot B A Plan 1670 and Lot 1 DP 8112
Kent Terrace; 83 - 3 Flats	260231	83 Kent Terrace	0.0304 hectares more or less, bieng Pt Lot 8 and Pt Lot 9 DP 15
MacDonald Crescent - Terrace	260240	MacDonald Crescent	0.1893 hectares more or less, being Lots 21, 22, 23, 24 & 25 DP 150, Lots 1 & 2 DP 6935 & Lot 1 DP 8441
Magnolia Grove; 20 - Land	260241	20 Magnolia Grove	0.0956 hectares more or less, being Pt Lot 4 DP 24792
Magnolia Grove; Part 24 - Land	260242	Pt 24 Magnolia Grove	0.0185 hectares more or less, being Pt Lot 22 DP 23697
Martin Square; 51-55 - Land	260246	51-55 Martin Square	0.0503 hectares more or less, being Lots 31 & 32 DP 69 and Pt Sec 227 Town of Wellington
Martin Square; 57-65 - Yard	260247	57-65 Martin Square	0.1484 hectares more or less, being Pt Lot 6, Lot 7, Lot 8, Pts Lot 15, Lot 16 & Pt Lots 33 DP 69
Murphy Street; Land	260258	Murphy Street	Pts Lots 1 & 2 DP 15631, Pts Lot 2 DP 6151, Pts Sec 590 Town of Wellington, Pts Lot 4 Deeds Plan 204 & Pts Sec 591 Town of Wellington
Ngauranga Gorge; Lower - Land	260260	Ngauranga Gorge	0.0212 hectares more or less being Pts Subdivision B Ngauranga Gorge Reserve.
Tyer Road; access strip	260264	Tyer Road	0.0019 hectares more or less, being Sec 2 SO 37854



Property name	ID Number	ADDRESS	LEGAL DESCRIPTION
Oak Park Avenue; 1 - Building (removed)	260280	1 Oak Park Avenue	0.0965 hectares more or less, being Pts Sec 114 Town of Wellington
Pharazyn St, 0 - Land	260296	0 Pharazyn Street	0.2113 hectares more or less, being Pts Subdivision 1 Sec 75 Hutt District and Pt Sec 75 Hutt District
Parliament Street; 13 - Land	260308	13 Parliament Street	0.0102 hectares more or less, being Lot 2 DP 303746
Parliament St; 15 - Motorway	260309	15 - 17 Parliament Street	0.0014 hectares more or less, being Pts Sec 523 Town of Wellington. Subject to survey
Parliament St; 17 - Motorway	260311	17 Parliament Street	0.0117 hectares more or less, being Pts Sec 523 Town of Wellington. Balance CFR 215047
Paterson Street; 3 - 3 Flats	260313	3 Paterson Street	0.0357 hectares more or less, being Pt Lots 2,3,4 & 5 DP 1172
Paterson Street; 5 - 2 Flats	260314	5 Paterson Street	0.0354 hectares more or less, being Pt Lot 5 DP 1172
Paterson Street; 7 - 2 Flats	260315	7 Paterson Street	0.01968 hectares more or less, being Pts Lot 5 DP 1172
Paterson Street; 9 - 2 Flats	260316	9 Paterson Street	0.0230 hectares more or less, being Pt Lot 5 DP 1172
Paterson Street; 11 - House	260317	11 Paterson Street	0.0243 hectares more or less, being Pt Lot 5 DP 1172
Paterson Street; 13 - Land	260318	13 Paterson Street	0.0511 hectares more or less, being Lot 6 DP 1172
Paterson Street; 15 - Land	260319	15 Paterson Street	0.0450 hectares more or less, being Pt Lot 7 DP 1172
Paterson Street; 17 - House	260320	17 Paterson Street	0.0334 hectares more or less, being P Lots 7 & 8 DP 1172
Paterson Street; Pts 19,21,23	260321	19 Paterson Street	0.0334 hectares more or less, being Pt Lots 8 & 9 DP 1172
Paterson Street; 21 - Garage	260322	21 Paterson Street	0.0483 hectares more or less, being Lot 9 DP 1172



Property name	ID Number	ADDRESS	LEGAL DESCRIPTION
Paterson Street; 23 - Land	260323	23 Paterson Street	0.0210 hectares more or less, being Lot 1 DP 5718
Priest Avenue; 33-35 - House	260340	33-35 Priests Avenue	0.4999 hectares more or less, being Lots 9, 10, 11, 12, 13, 14, 16 & Pt Lot 18 DP 1454
Priest Avenue; 37-43 - Yard	260342	37-43 Priests Avenue	0.3264 hectares more or less, being Lot 17 DP 1454, Pt Subdivision 10 Sec 3 Hutt District and Lots 1, 2 & 3 DP 1365
Sussex Street; 2 - Land	260381	2 Sussex Street	0.0212 hectares more or less being Part Section 664 Town of Wellington. All GN B453370.1.
Taranaki St; 171-175 - Building	260390	171-175 Taranaki Street	0.0.0846 hectares more or less, being Pts Sec 226 Town of Wellington. (See Martin Square for Lots 7, 8 & 15 DP 69)
Taranaki St; 196-206 -Car Yard	260391	206 Taranaki Street	0.1247 hectares more or less, being Lots 1 & 2 DP 25527
Taranaki St; 208-212 - Building	260392	208-212 Taranaki Street	0.0829 hectares more or less, being Lot 1 DP 9560
The Esplanade; ex Iron Foundry	260400	The Esplanade	0.2202 hectares more or less, being Pts Sec 1 Hutt District, Pt Lots 1, 2, 3, 4, 5, 6 & 7 DP 351 and Secs 8, 9 & 10 SO 24491.

____ . _ _

.



 \sim

Property name	ID Number	ADDRESS	LEGAL DESCRIPTION
The Esplanade; 9-15 - Building	260402	9-15 The Esplanade, 2-8 Hutt R	0.1386 hectares more or less, being Subdivision 1A1G Sec 2 Hutt District, Pts Lot 26, Lot 27 and Lots 23, 24, 25 DP 351 & Sec 11 SO 24491
The Terrace; 44-52 - Rear Land	260403	44-52 The Terrace	0.2575 hectares more or less, being Pts Lots 1 & 2 DP 2355, Lot 1 & Pt Lots 2 & 3 DP 9921, Pts A Plan 803, Pt Lot 8 Deeds Plan 390 & Pt Lots 1 & 2 DP 6691. Subject to survey.
The Terrace; 202 - Rear Land	260404	202 The Terrace	0.1090 hectares more or less, being Pts Lot 1 DP 12015. Subject to survey
The Terrace; 210-214A - Carpark	260405	210-214A The Terrace	0.2076 hectares more or less, being Pts lots 1 & 2 DP 12663 & Pts Lot 2 A Plan 2124. Subject to survey
The Terrace; 216 - Land Rear	260406	216 The Terrace	0.2777 hectares more or less, being Pts Lot 2 & Pt Lot 3 DP 11166 and Pt Lot 2 & Lot 3 DP 9674. Subject to survey
The Terrace; 226 - Land Rear	260407	226 The Terrace	0.1310 hectares more or less, being Pt Sec 450 Town of Wellington
The Terrace; 230 - Land Rear	260408	230A The Terrace	0.1323 hectares more or less, being Pt Lot 1 A Plan 976
The Terrace; 232 - Right of Way	260409	232 The Terrace	0.1627 hectares more or less, being Pt Sec 449 Town of Wellington
The Terrace; 238 - Land Rear	260410	238 The Terrace	0.1243 hectares more or less, being Pt Secs 448 & 449 Town of Wellington



Property name	ID Number	ADDRESS	LEGAL DESCRIPTION
Thorndon Quay; 243 - Storage	260411	243 Thorndon Quay	0.1487 hectares more or less being Parts Lot 1 and Part Lot 2 DP 6095, Part Lot 6 DP 996, Part Lot 7 DP 1362 and Part Lot 2 DP 21640, Stratum title only below RL 10.6m.
Thorndon Quay; 248-252 - Land	260412	252 Thorndon Quay	0.0185 hectares more or less, being Pt Lot 48, Pts Lot 49 & 50 & Pt Lots 51 DP 1000. Subject to survey
Tinakori Road; 17 - Land Rear	260413	17 Tinakori Road	0.0194 hectares more or less, being Pt Lot 2 DP 21640
Tinakori Road; - Land	260414	Tinakori Road	0.4318 hectares more or less being Pts Sec 570 Town of Wellington, Pts Sec 569 Town of Wellington, Pt Lots 1& 2 DP 17025, Pt Lot 1 DP 11247, Pt Lots 1, 2 & 3 DP 4805, Pt Lots 1, 2 & 3 DP 5468, Pt Sec 566 Town of Wellington, Pt Lots 1 & 2 DP 6747, Pt Lot 3 DP 6485, Pt Lots 4 & 5 DP 6747, Pt Lots 1 - 6 DP 8738, Pt Lots 1 & 2 DP 9248, Pt Lot 2 DP 3923, Pts Lot 1 DP 4929, Pt Lot 1 A Plan 893, Pt Sec 549 Town of Wellington, Pt Lots 1 & 2 DP 6008, Pt Lot 8 DP 383, Pts Lot 7 DP 383, Pts Lot 4 DP 5056 & Lot 3 DP 5056. Area subject to survey
Tirohanga Road; 28 - Land	260415	28 Tirohanga Road	0.2347 hectares more or less being Pt Lot 31 DP 2251
Tonks Avenue; 1-3 - 2 Cottages (relocated)	260419	1-3 Tonks Avenue	0.0150 hectares more or less, being Pt Secs 97 & 92 Town of Wellington. Formerly all computer freehold register WNC1/901



414

Property name	ID Number	ADDRESS	LEGAL DESCRIPTION
Tonks Avenue 2 – Land	260420	2 Tonks Avenue	0.0766 hectares more or less being Lot 2 DP 11821. All GN 223218.1
Tonks Avenue; 4 - Land	260421	4 Tonks Avenue	0.0202 hectares more or less being Part Section 99 Town of Wellington. All GN 624166.1.
Tonks Avenue; 5 - Cottage (relocated)	260422	5 Tonks Avenue	0.0202 hectares more or less being Part Section 97 Town of Wellington. All GN 499441.1.
Tonks Avenue; 8 - Land	260424	8 Tonks Avenue	0.0227 hectares more or less, being Part Section 97 Town of Wellington. All GN 082118.1
Transmission Gully - Trotter	260426	Land	0.3728 hectares more or less being Pt Lot 1 DP 82381
Tinakori Rd; 43 - Land rear	260429	Land at rear, 43 Tinakori Rd	0.1981 hectares more or less being Part Sections 606, 607 and 608 Town of Wellington. Balance GN A041663.
Tinakori Rd; - Land	260430	Cnr of Tinakori Road & Hobson St & Tinakori Rd	0.0191 hectares more or less being Part Lot XX Deeds Plan 461. Part GN 723352.1.
The Terrace Tunnel; land	260432	Terrace Tunnel	0.3993 hectares more or less being Lots 1 - 8 DP 8062, Lot 1 A Plan 2804, Pts Lots 1, 2, 3, 4 & Pt Lots 15, &16 DP 1511, Pt Lots 9, 10, 11, 12, 13 & 16 Deeds Plan 115, Pts sec 2 SO 31188, Pt Sec 1357 Town of Wellington, Pts Lot 3 DP 2383, Pt Lot 1 A Plan 2473 and Pt Sec 167 Town of Wellington. Subject to survey
Vivian St; 207-211 - 8 Flats	260440	207-211 Vivian Street	0.0841 hectares more or less being Part Section 116 Town of Wellington. All GN 89075.
Vivian St; 215 - Avonside (relocated)	260441	215 Vivian Street	0.0983 hectares more or less being Lot 1 DP 7078. All GN B623388.1.



Property name	ID Number	ADDRESS	LEGAL DESCRIPTION
Vivian St; 217 -Oak Park House (removed)	260442	217 Vivian Street	0.0292 hectares more or less being Lot 2 DP 7706. Balance GN 776793.1.
Vivian St; 217 - Carpark	260443	217 Vivian Street	0.0362 hectares more or less being Lot 1 DP 7706. Part GN 776793.1.
Vivian St; 219 - 2 Flats (removed)	260444	219 Vivian Street	0.0288 hectares more or less being Part Section 114 Town of Wellington. All GN 760964.
Vivian St; 232 - Land	260445	232 Vivian Street	0.0250 hectares more or less being Part Lots 20 and 21 DP 577. All GN 276841.1.
Vivian St; 234 - Land	260446	234 Vivian Street	0.0291 hectares more or less being Part Lots 19 and 20 DP 577. All GN 302326.1.
Western Hutt Rd; 28 - Land	260458	28 Western Hutt Rd	0.4505 hectares more or less being Lot 1 DP 77141. All CFR WN45B/634.
Western Hutt Rd; Koro Cres	260459	Petone	0.0340 hectares more or less being Sec 1 SO 38350
Western Hutt Rd; 86	260466	86 Western Hutt Road	0.1085 hectares more or less being Lot 2 DP 13054. All Proc 5963.
Western Hutt Rd; 125 - Lochabe	260467	125 Western Hutt Road	3.5400 hectares more or less being Section 1 SO 37208. All CFR WN46B/399.
Western Hutt Rd; Melling - Land	260468	Western Hutt Road Melling	0.1414 hectares more or less being Part Lots 28 and 30 DP 2251. All GN 508046.
Western Hutt Rd; 125a - Land	260469	125A Western Hutt Road	0.0711 hectares more or less being Part Lot 1 DP 32299. Balance GN 142443.1.

Property name	ID Number	ADDRESS	LEGAL DESCRIPTION
Willis St; 184-186 - Land Rear	260473	184-186 Willis Street	0.0303 hectares more or less being Part Lots 8 and 9 DP 1511. Part GN A048912.
Willis St; 188 - Land Rear	260474	188 Willis Street	0.0250 hectares more or less being Part Lot 1DP 18520. Balance GN A048912.
Willis St; 190 - Land	260475	190 Willis Street	0.0173 hectares more or less being Part Lot 6 DP 1511. All GN 955496.
Willis St; 192/194 - Land Rear	260476	194 Willis Street	0.1051 hectares more or less being Part Lots 1 and 2 DP 2383 and Part Lot 5 DP 1511. All GN A040486.
Willis St; 222-236 - Carpark	260477	222-236 Willis Street	0.0153 hectares more or less being Parts Section 141 Town of Wellington. Balance GN A050474.
Willis St; 238 - Carpark	260478	238 Willis Street	0.0281 hectares more or less being Lot 2 DP 41011. All GN 056657.1.
Willis St; 270; Building	260479	270 Willis Street	0.0424 hectares more or less being Part Section 115 Town of Wellington. All GN 205901.1.
Willis St; 272 - House (relocated)	260480	272 Willis Street	0.0536 hectares more or less being Part Section 115 Town of Wellington. All GN 312680.1.
Willis St; 274 - Carpark	260481	274 Willis Street	0.0425 hectares more or less being Part Section 115 Town of Wellington. All GN A008965.
Willis St; 276 - Building (removed)	260482	276 Willis Street	0.0434 hectares more or less being Part Section 115 Town of Wellington. All GN 789170.
Willis St; 278-280 - 2 Houses (relocated)	260483	278 - 280 Willis Street	0.0936 hectares more or less being Lot 6 DP 626. All GN 152313.1.
Willis St; 282-286 -3 Building (relocated)	260485	282-286 Willis Street	0.0361 hectares more or less being Lots 3 and 4 DP DP 626. All GN 485391.1.

Un E

Property name	ID Number	ADDRESS	LEGAL DESCRIPTION
Willis St; 290 - House	260486	290 Willis Street	0.0435 hectares more or less being Lot 3 and Part Lots 2 and 5 DP 3. All GN 821941.1.
Willis St; 311 - Shop & Flat	260487	311 Willis Street	0.0293 hectares more or less being Part Section 117 Town of Wellington. All GN B129470.3.
Willis St, 319 – House	260488	319 Willis Street	0.0455 hectares more or less being Lot 3 DP 549. All GN 215414.1
Willis St; 321 - Land	260489	321 Willis Street	0.0303 hectares more or less being Part Lot 4 DP 549. Part GN 607972.
Willis St; 327 - House	260492	327 Willis Street	0.0599 hectares more or less being Lot 7 and Part Lot 6 DP 549. All GN 628453.
Encroach; Ngauranga Gorge	260510	7B Malvern Road	0.0089 hectares more or less being Pt Lot 1 DP 9828
Hutt Road;408 - Unit 5	260515	Unit 5, 408 Hutt Road	Unit 5 DP 68792. All CFR WN39A/597
420 Hutt Road	260517	420 Hutt Road	0.0531 hectares more or less being Lot 49 DP 2407. All CFR WN54C/652.
Unit 11, AU11A, AU11B, AU11C, AU11D	260518	Unit 11, 5 Western Hutt Road	Unit 11, AU 11A, 11B, 11C, 11D, DP 62361 All CFR WN31B/471.
Hutt Rd; 414 Ex Septem Properties	260519	414 Hutt Rd	0.0452 hectares more or less being Lot 1 DP 23853. All CFR WNA3/1334.
Hutt Rd; 410-412 (Ex Jasmine)	260520	410-412 Hutt Road	0.2278 hectares more or less being Part Subdivision 7B1 and 7B2 of Section 16 Hutt District. All CFR WN499/136.



Property name	ID Number	ADDRESS	LEGAL DESCRIPTION
Cornish St; 9-11 (Ex John Green)	260521	9-11 Cornish Street	0.1738 hectares more or less being Lot 6 DP 33346. All CFR WN10A/730. 0.0407 hectares more or less being Lot 7 DP 33346. All CFR WN10A/731. 0.0407 hectares more or less being Lot 8 DP 33346. All CFR WN10A/732. 0.2261 hectares more or less being Lot 12 DP 33346. All CFR WN10A/736.
Hutt Rd; 418 (Ex Kas Lease Ltd)	260523	418 Hutt Road	0.0562 hectares more or less being Lot 50 and Part Lot 51 DP 2407. All CFR WN209/51.
Hutt Rd; 416 (Ex Barton Fiest)	260524	416 Hutt Rd	0.2005 hectares more or less being Part Subdivisions 5 and 6 of Section 16 Hutt District. All CFR WNA3/1335.
Western Hutt Road;5 - Unit 4	260525	4/5 Western Hutt Road	Unit 4 DP 62361. All CFR WN31B/464.
Western Hutt Rd; 5, Unit 7 (Ex Chung & Kwong)	260528	7/5 Western Hutt Road	Unit 7 DP 62361. All CFR WN31A/397
Hutt Rd; 408, Unit 4 (Ex Wallace & Campbell)	260529	4/408 Hutt Road	Unit 4 DP 68792. All CFR WN39A/596.
Hutt Rd; 6/408 Hutt Rd (Ex KWA Jones Investments Ltd)	260530	6/408 Hutt Road	Unit 6 DP 68792. All CFR WN39A/598.
Unit 7 / 408 Hutt Rd (Ex 5 Wakefield St Limited)	260531	7/408 Hutt Road	Unit 7 DP 68792. All CFR WN39A/599.
Unit 1, AU1A - AU1I & Pt Common Property	260536	5 Western Hutt Rd	Unit 1 DP 62361. All CFR WN31B/462.
Hutt Road 408 Unit 3, AU10- AU11(ex Mikelatos)	260537	3/408 Hutt Road	Unit 3 DP 68792. All CFR WN39A/595.
AU6B AU6C, & Pt Common Property 6/408 Hutt Road	260538	Rear of 5 Western Hutt Road	Unit Entitlement
AU13D, & Pt Common property (ex Morrow Crane)	260543	Rear of 5 Western Hutt Road	Unit Entitlement
AU8A - AU8F & Pt Common Property	260544	Rear of 5 Western Hutt Road	Unit Entitlement



Property name	ID Number	ADDRESS	LEGAL DESCRIPTION
AU10D & Pt Common Property (ex Monk)	260545	Rear of 5 Western Hutt Road	Unit Entitlement
AU5C & Pt Common Property	260546	Rear of 5 Western Hutt Road	Unit Entitlement
Traffic Management Centre	260550	Helston Road	0.0056 hectares more or less, being Pt Sec 12 Poririua District
Willis Street, 266 A & B	260552	Willis Street	0.0001 hectares more or less, being Sec 3 SO 38222
Buckle St Land; Transfer to MCH	260553	Buckle Steeet	0.6329 hectares more or less, being Pts Sec 226 Town of Wellington, Pt Sec 233, Pts Sec 234 Town of Wellington and Secs 1151 & 1152 Town of Wellington
408 Hutt Road - Carparks - deVries and Dewsnap	260554	408 Hutt Road - devries and Dewsnap	Unit entitlement DP 68792. HMQ.
408 Hutt Road - Carparks	260555	408 Hutt Road - Carparks	Unit entitlement DP 68792. HMQ.
266A Willis Street	260556	266A Willis Street	0.0234 hectares more or less being Section 1 SO 38222. All GN 5592702.1.

.