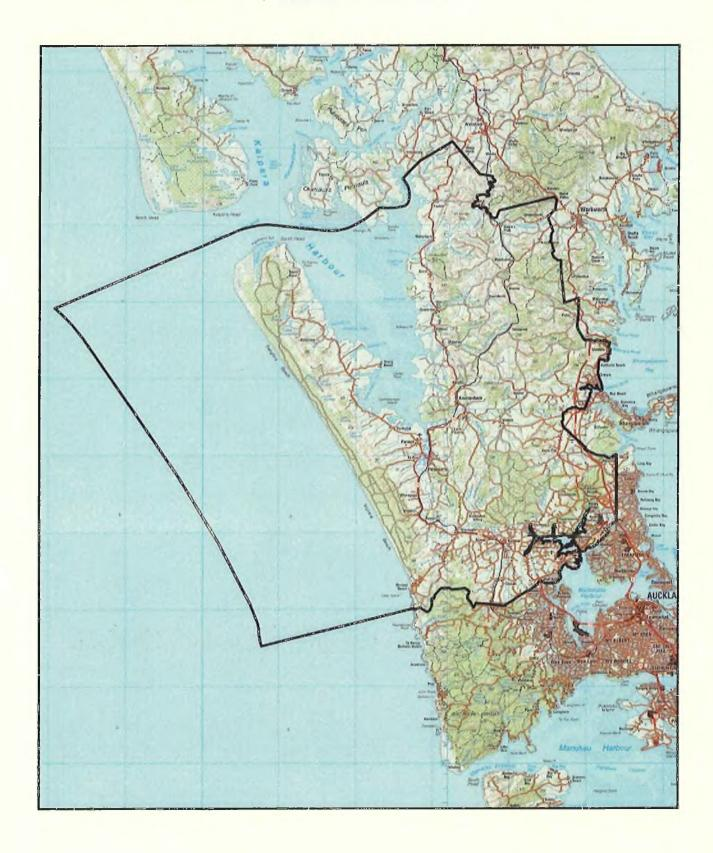
NGĀTI WHĀTUA O KAIPARA **AND** THE CROWN **DEED OF SETTLEMENT: ATTACHMENTS**

ATTACHMENTS

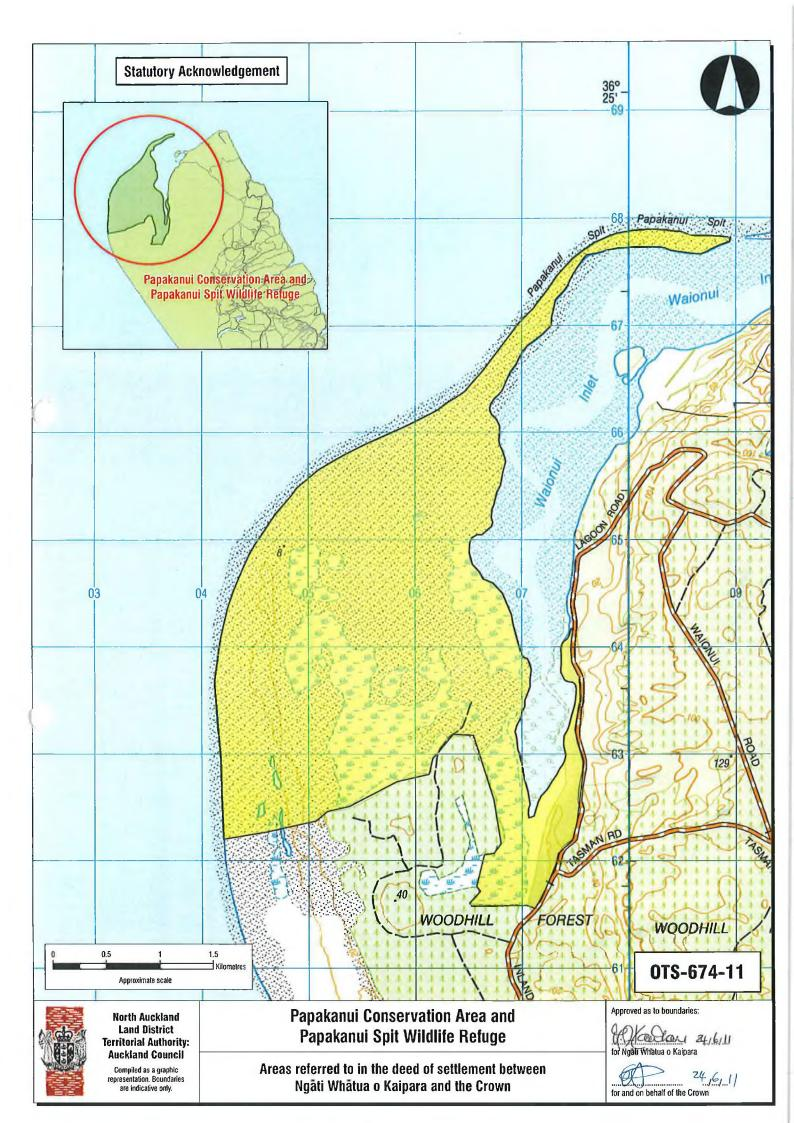
TABLE OF CONTENTS

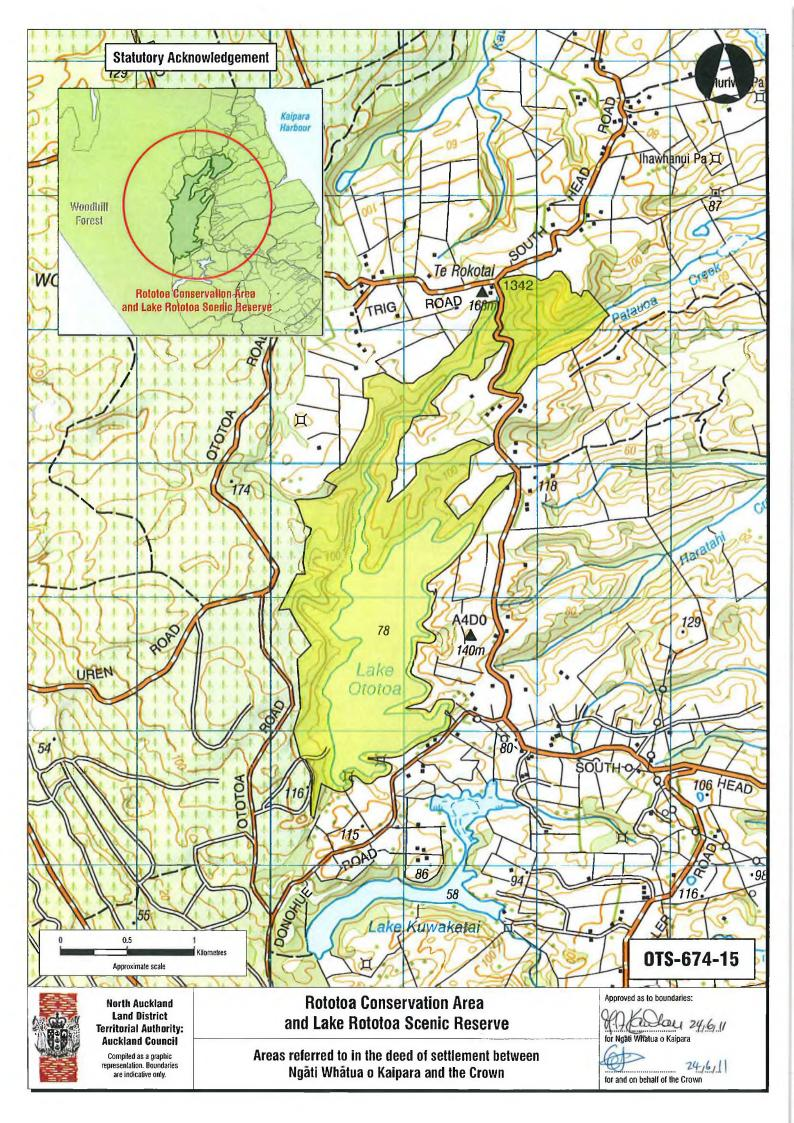
1	AREA OF INTEREST	. 2
	DEED PLANS	
	TAUHOA SCHOOL HOUSE SITE	
	EXCLUSIVE RFR LAND AREA	
5	PAREMOREMO PRISON	. 6
6	NON-EXCLUSIVE RFR LAND	. 7
WΔ	IATA TAUTOKO – TE MAMAE O KAIPARA	C

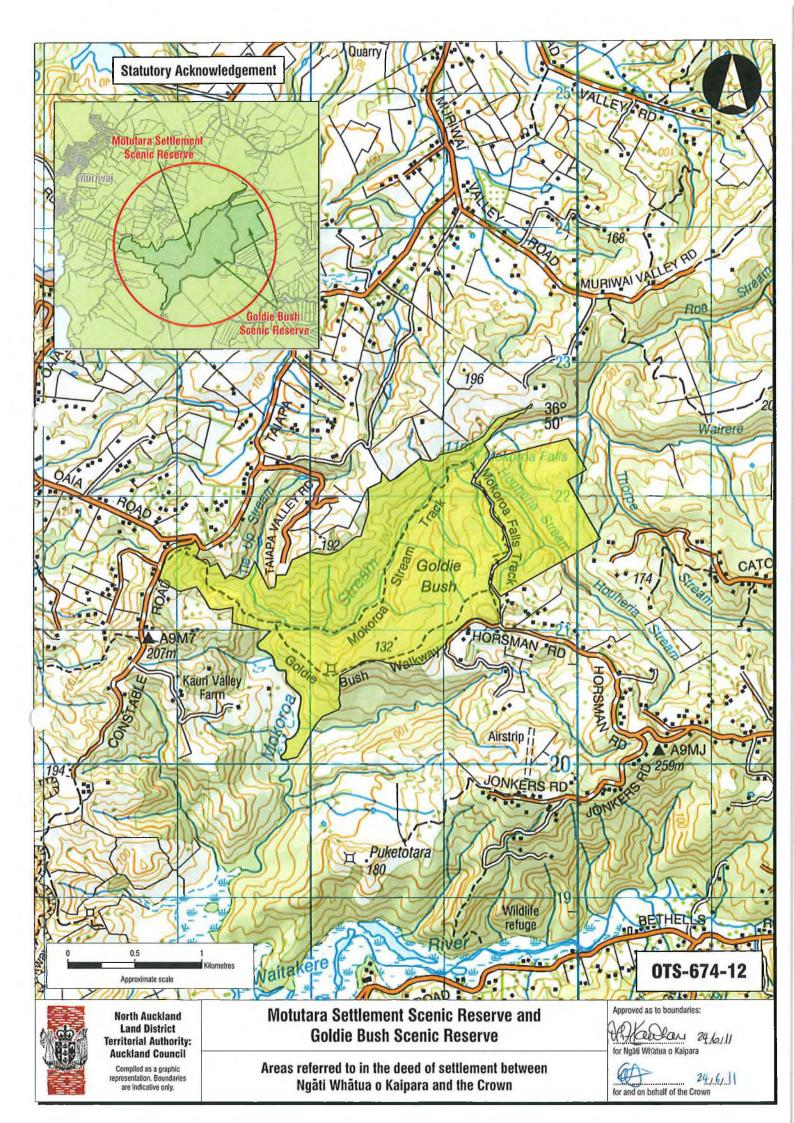
1 AREA OF INTEREST



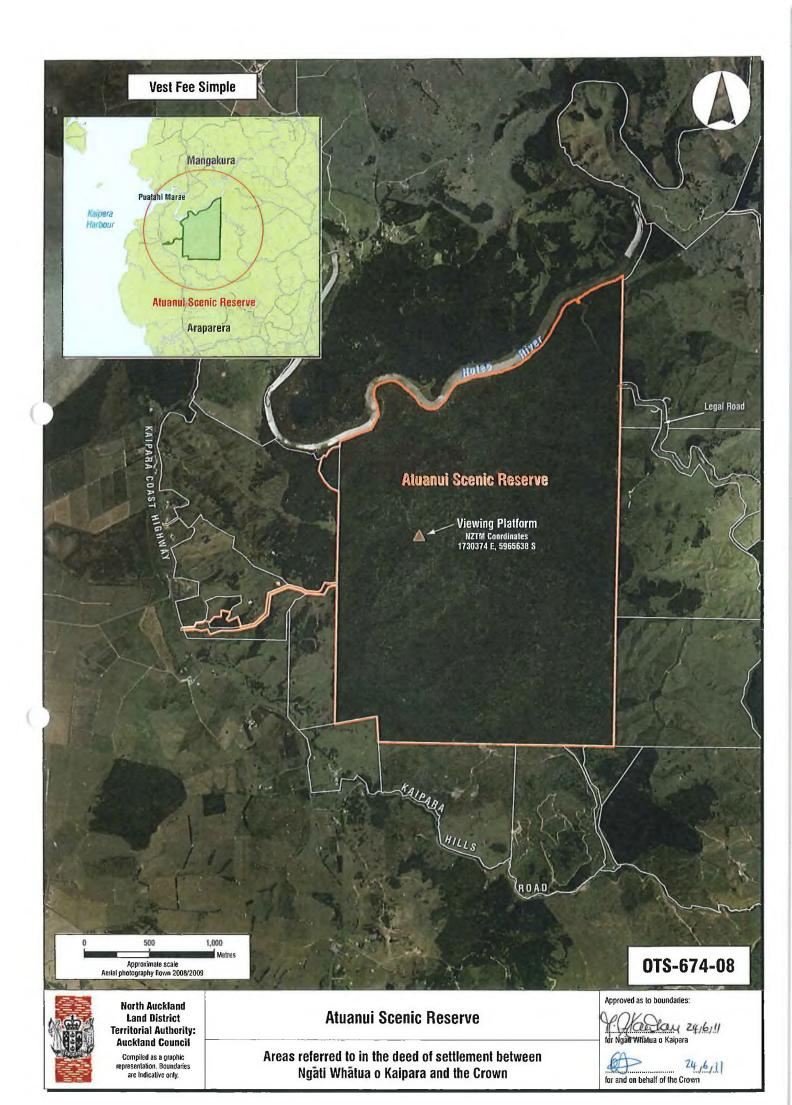
2 DEED PLANS



















Territorial Authority: Auckland Council

Compiled as a graphic representation. Boundaries are indicative only.

Areas referred to in the deed of settlement between Ngāti Whātua o Kaipara and the Crown

actor 24,6,11





Auckland Council

Compiled as a graphic representation, Boundaries are indicative only.

Areas referred to in the deed of settlement between Ngāti Whātua o Kaipara and the Crown



for and on behalf of the Crown

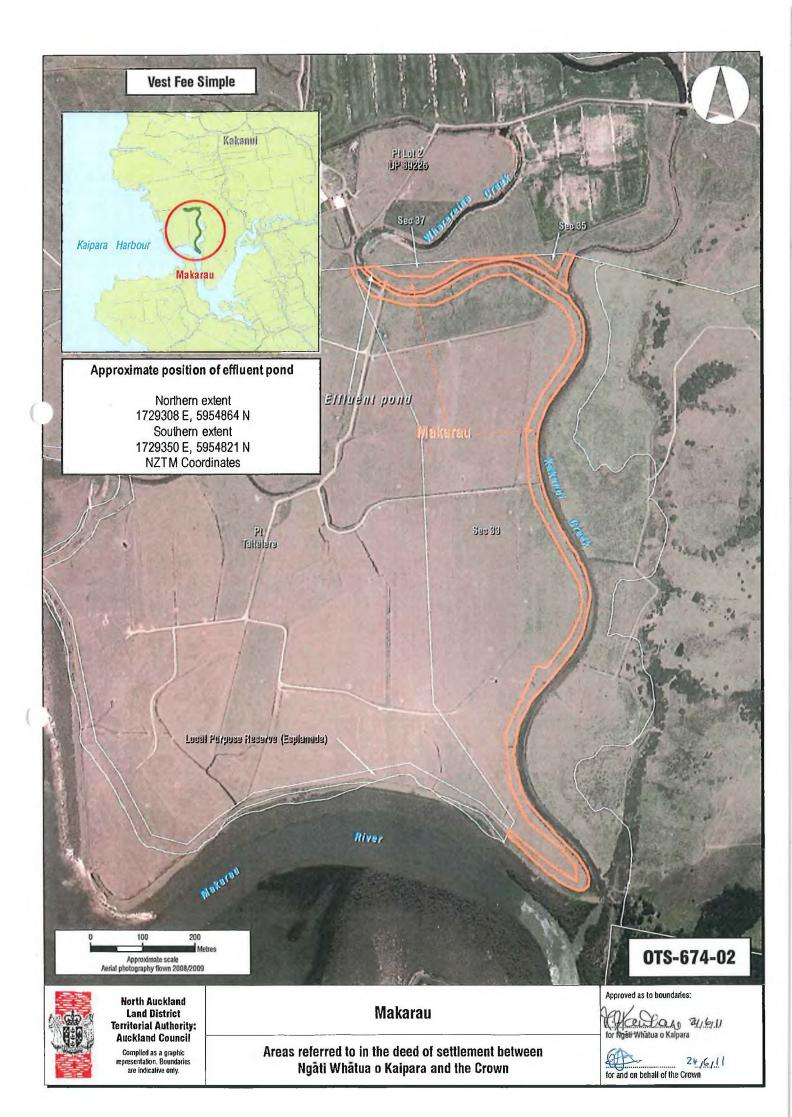


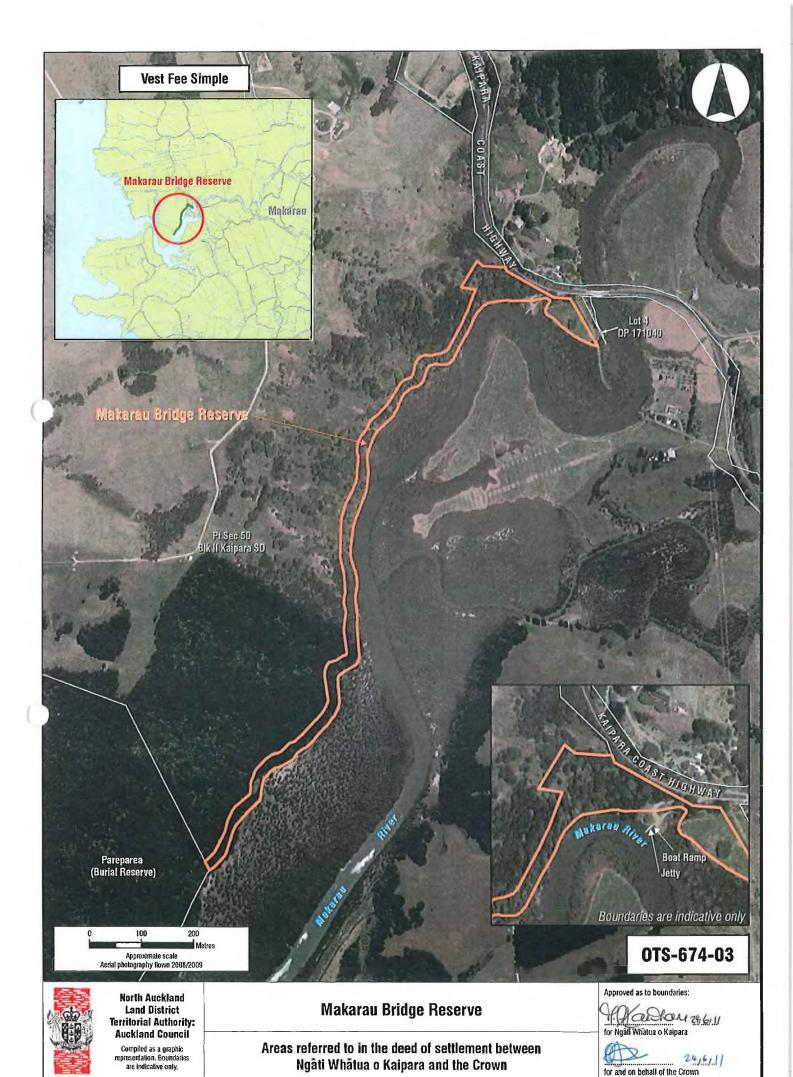
Auckland Council

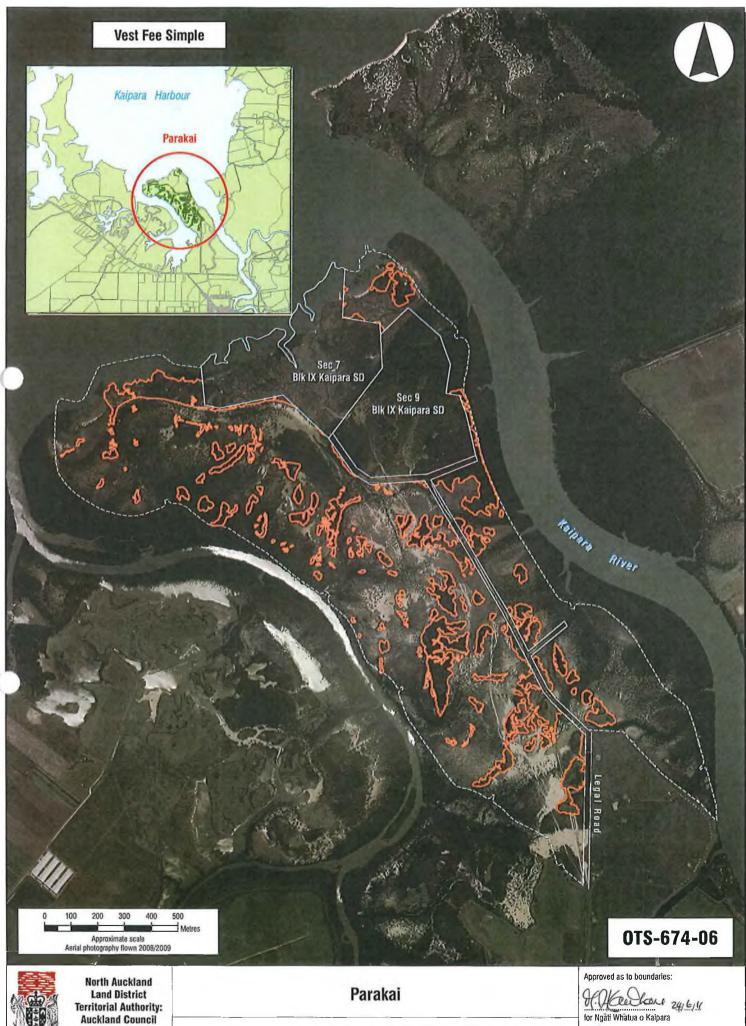
Complied as a graphic representation. Boundaries are indicative only.

Areas referred to in the deed of settlement between Ngāti Whātua o Kaipara and the Crown











North Auckland Land District Territorial Authority: Auckland Council

Compiled as a graphic representation, Boundaries are indicative only.

Areas referred to in the deed of settlement between Ngāti Whātua o Kaipara and the Crown



for and on behalf of the Crown





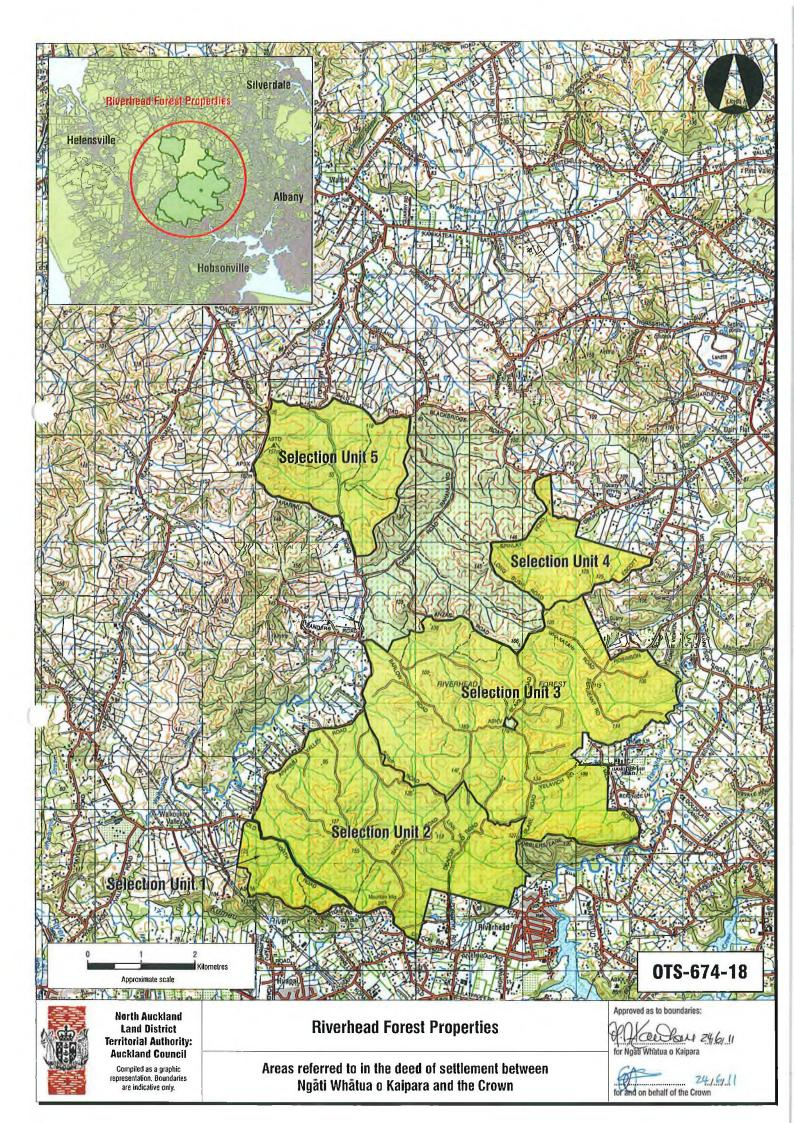
Auckland Council

Compiled as a graphic representation. Boundaries are indicative only.

Areas referred to in the deed of settlement between Ngāti Whātua o Kaipara and the Crown

Ngati Whatua o Kaipara

24,6,1 for and on behalf of the Crown









Territorial Authority: Auckland Council

Compiled as a graphic representation. Boundaries are Indicative only.

Purposes at Hobsonville

Areas referred to in the deed of settlement between Ngati Whatua o Kaipara and the Crown

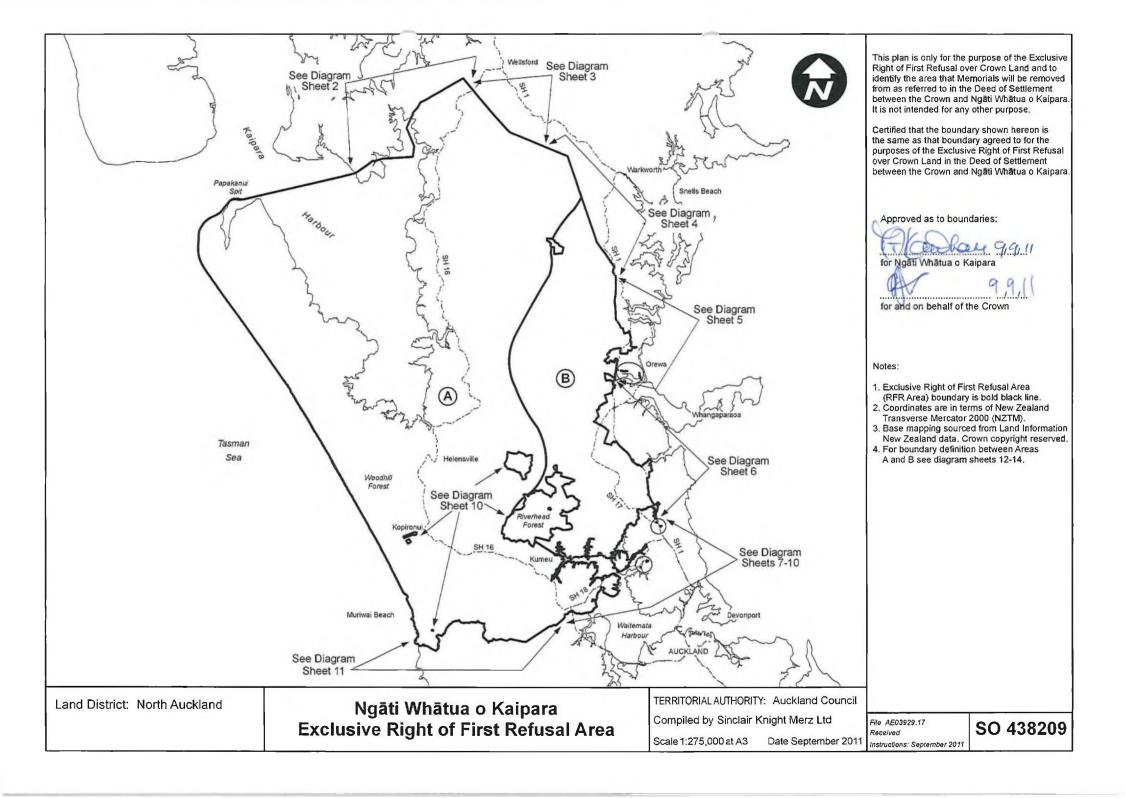




3 TAUHOA SCHOOL HOUSE SITE



4 EXCLUSIVE RFR LAND AREA



5 PAREMOREMO PRISON

Land Holding Agency: Department of Corrections						
Property	Address	ddress Legal Description (All North Auckland Land District)				
Auckland (Paremoremo) Prison	Paremoremo Rd, Albany	54.6206 hectares, more or less, being Lot 1 DP 181551 and Allotment 683 Parish of Paremoremo. All computer freehold register NA107B/736.				
		21.2474 hectares, more or less, being Section 1 SO 66967 and Lot 4 DP 24508. All computer freehold register NA100C/864.				
		4.1581 hectares, more or less, being Lot 3 DP 64525. All computer freehold register NA21B/219.				
		0.9230 hectares, more or less, being Allotment 680 Parish of Paremoremo. All computer freehold register NA102D/363.				
		0.6400 hectares, more or less, being Section 1 SO 66966. All computer freehold register NA108D/127.				
	2 Attwood Rd, Albany	0.2413 hectares, more or less, being Part Lot 10 DP 59580. All computer freehold register NA108D/38.				

6 NON-EXCLUSIVE RFR LAND

Property	Description (all North Auckland Land District)	Agency	
Waihunga / Moirs Hill Scenic Reserve	29.0000 hectares, more or less, being Lot 1 DP 101980. All computer freehold register NA57B/656.	Department of Conservation	
	9.2592 hectares, more or less, being Lot 2 DP 101980. All computer freehold register NA57B/657.		
	30.7561 hectares, more or less, being Allotment 17 Parish of Ahuroa. All computer freehold register NA769/120.		
	65.6764 hectares, more or less, being Lot 1 DP 76496. All computer freehold register NA38A/154.		
Nukumea Scenic Reserve	47.1205 hectares, more or less, being Allotment 304 Parish of Waiwera. Part Gazette 1954 page 461.		
	41.0000 hectares, more or less, being Lot 1 DP 327701. All computer freehold register 112569.		
	25.0000 hectares, more or less, being Lot 2 DP 327701. All computer freehold register 112570.		
Lucas Creek Scenic Reserve	0.3743 hectares, more or less, being Allotment 607 Parish of Paremoremo. All Gazette 1972 page 492.	Department of Conservation	
	10.5764 hectares, more or less, being Part Lot 1 DP 13571. Balance computer freehold register NA319/156.		
Orewa College	11.6761 hectares, approximately, being Part Lot 1 DP 29589. Balance Proclamation 14023. Subject to survey.	Ministry of Education	
	0.2341 hectares, more or less, being Part Lot 1 DP 41186. All Gazette Notice B922498.1.		
eigh Rd, Silverdale 4.8000 hectares, more or less, being Part Section 1 SO 70025 and Section 3 SO 364653. All computer freehold register 486232.		Ministry of Education	

ATTACHMENTS

6: NON-EXCLUSIVE RFR LAND

Property	Description (all North Auckland Land District)	Agency
105 Kowhai Rd, Orewa		
115 Kowhai Rd, Orewa	3.9536 hectares, more or less, being Lot 2 DP 197353. All computer freehold register NA125B/319.	Office of Treaty Settlements

WAIATA TAUTOKO - Te Mamae o Kaipara

Ko mātou e tū atu nei, ki te tuku wero. Ko Te Tiriti o Waitangi, te mamae nui I takahia te mana o tātou tūpuna e. Kia huihui mai tātou e, karanga atu nei. I te kotahitanga o Kaipara e tangi nei.

I koretake te kāwanatanga, mai rānō mō ngā tūkino e. Mō ngā tāhae i ngā whenua, me ngā taonga o Ngāti Whātua e. Ko te mahi tūturu i oti ai te kāwana, Ko te mahi kuhu me te mahi huna. Kei hea tō mātou mana, te ihi me tapu e E huihui te iwi e, mauri ora.

Ko Te Tiriti o Waitangi, te mamae nui I takahia te mana o tātou tūpuna e. Kia huihui mai tātou e, karanga atu nei. I te kotahitanga o Kaipara e tangi nei.

I koretake te kāwanatanga, mai rānō mō ngā tūkino e. Mō ngā tāhae i ngā whenua, me ngā taonga o Ngāti Whātua e. Ko te mahi tūturu i oti ai te kāwana, Ko te mahi kuhu me te mahi huna. Kei hea tō mātou mana, te ihi me tapu e E huihui te iwi e, mauri ora. E huihui te iwi e, Ngāti Whātua. Ko mātou e tū atu nei, ki te tuku wero. Ki te kāwanatanga. Aue!