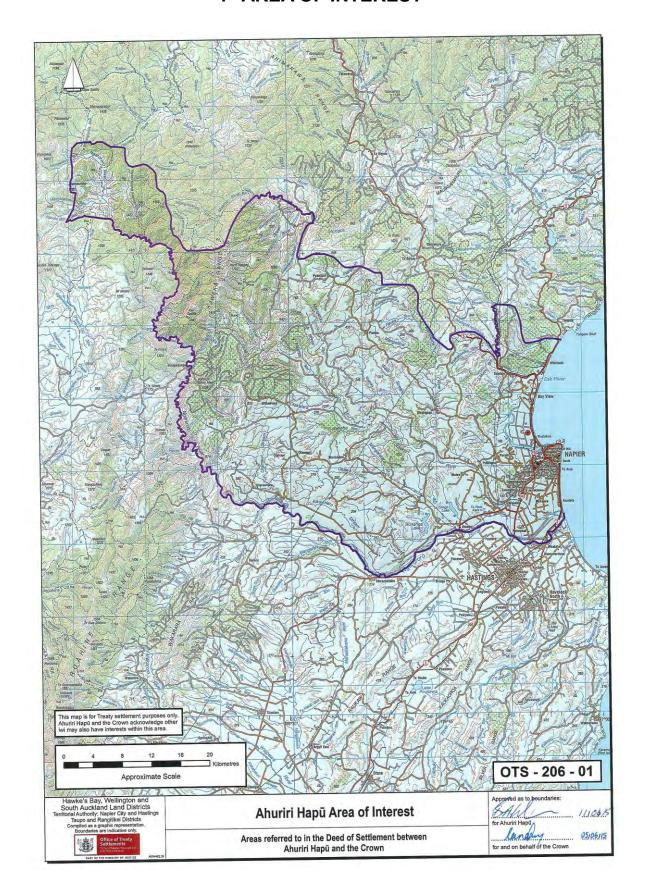
AHURIRI HAPŪ
and
THE TRUSTEES OF THE MANA AHURIRI TRUST
and
THE CROWN
DEED OF SETTLEMENT SCHEDULE: ATTACHMENTS

# **TABLE OF CONTENTS**

1	AREA OF INTEREST1	İ
2	DEED PLANS2	2
2.1	OVERLAY CLASSIFICATION	3
2.2	STATUTORY ACKNOWLEDGEMENT6	ì
	STATUTORY ACKNOWLEDGEMENT AND DEEDS OF RECOGNITION	
2.4	CULTURAL REDRESS PROPERTIES21	i
3	RFR LAND25	5
4	TE MURIWAI O TE WHANGA27	7
5	DRAFT SETTLEMENT BILL28	3

# 1 AREA OF INTEREST



# 2 DEED PLANS

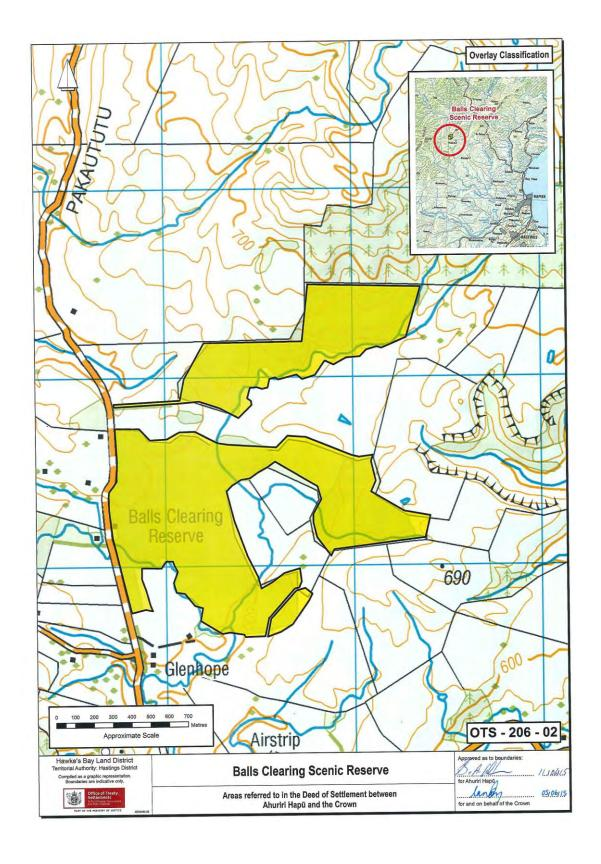
## 2: DEED PLANS: OVERLAY CLASSIFICATION

## 2.1 OVERLAY CLASSIFICATION

- BALLS CLEARING SCENIC RESERVE
- OTATARA PA HISTORIC RESERVE

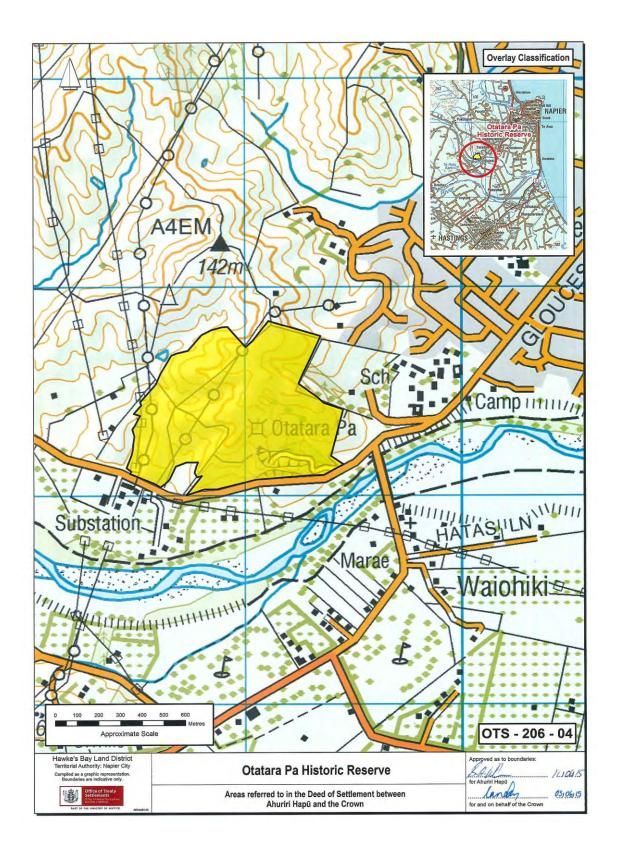
## 2: DEED PLANS: OVERLAY CLASSIFICATION

## **BALLS CLEARING SCENIC RESERVE**



## 2: DEED PLANS: OVERLAY CLASSIFICATION

## **OTATARA PA HISTORIC RESERVE**



## 2: DEED PLANS: STATUTORY ACKNOWLEDGEMENT

## 2.2 STATUTORY ACKNOWLEDGEMENT

- AHURIRI HAPŪ COASTAL MARINE AREA

## 2: DEED PLANS: STATUTORY ACKNOWLEDGEMENT

## AHURIRI HAPŪ COASTAL MARINE AREA



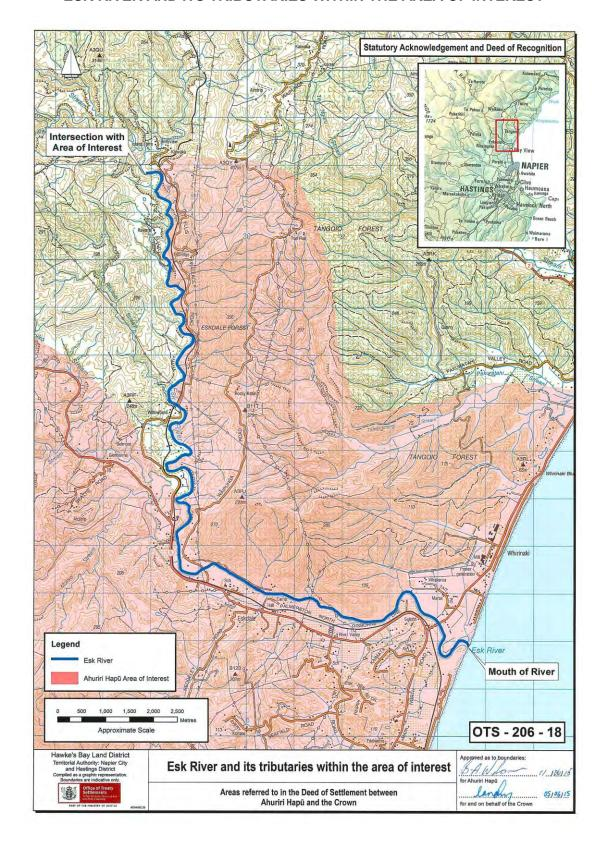
#### 2: DEED PLANS: STATUTORY ACKNOWLEDGEMENT AND DEEDS OF RECOGNITION

# 2.3 STATUTORY ACKNOWLEDGEMENT AND DEEDS OF RECOGNITION

- ESK RIVER AND ITS TRIBUTARIES WITHIN THE AREA OF INTEREST
- FERN BIRD BUSH NATURE RESERVE
- HUTCHINSON SCENIC RESERVE
- PART OF KAIMANAWA FOREST PARK
- PART OF KAWEKA FOREST CONSERVATION AREA
- PART OF KAWEKA STATE FOREST PARK
- KURIPAPANGO DOC FIELD BASE
- MANGAONE RIVER AND ITS TRIBUTARIES WITHIN THE AREA OF INTEREST
- MOHAKA RIVER AND ITS TRIBUTARIES WITHIN THE AREA OF INTEREST
- NGARURORO RIVER AND ITS TRIBUTARIES WITHIN THE AREA OF INTEREST
- PUKETITIRI (PUKETITIRI FIELD CENTRE)
- TUTAEKURI RIVER AND ITS TRIBUTARIES WITHIN THE AREA OF INTEREST

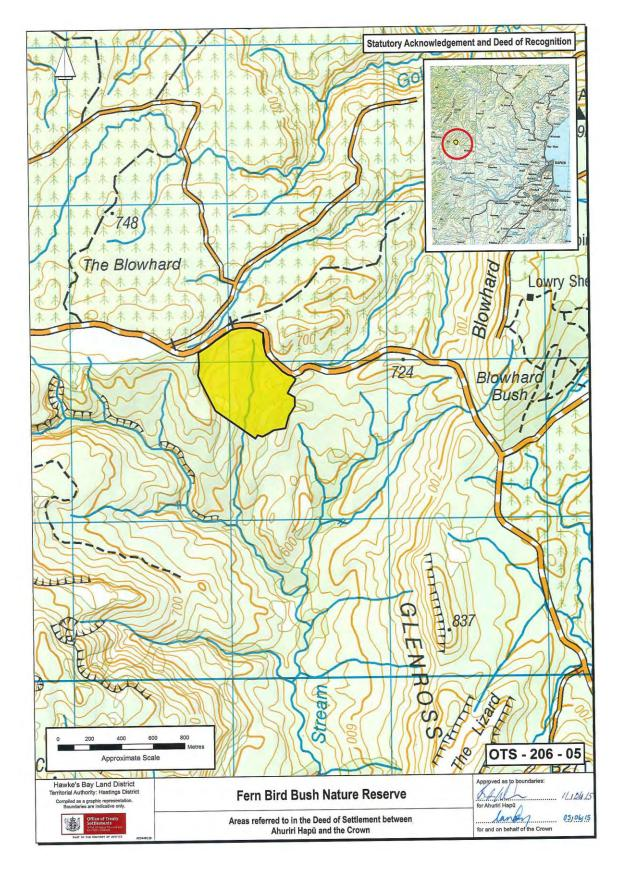
## 2: DEED PLANS: STATUTORY ACKNOWLEDGEMENT AND DEEDS OF RECOGNITION

## ESK RIVER AND ITS TRIBUTARIES WITHIN THE AREA OF INTEREST



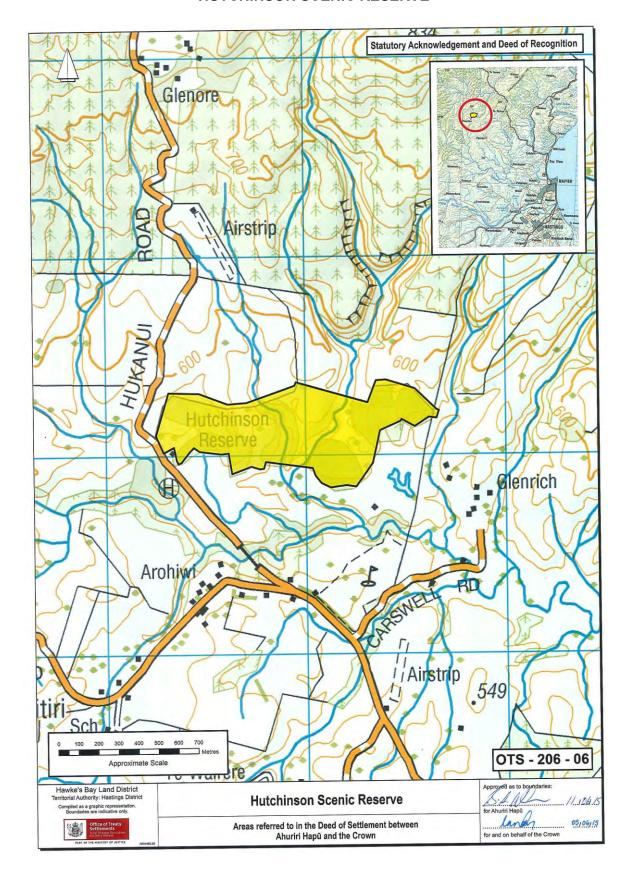
## 2: DEED PLANS: STATUTORY ACKNOWLEDGEMENT AND DEEDS OF RECOGNITION

## FERN BIRD BUSH NATURE RESERVE



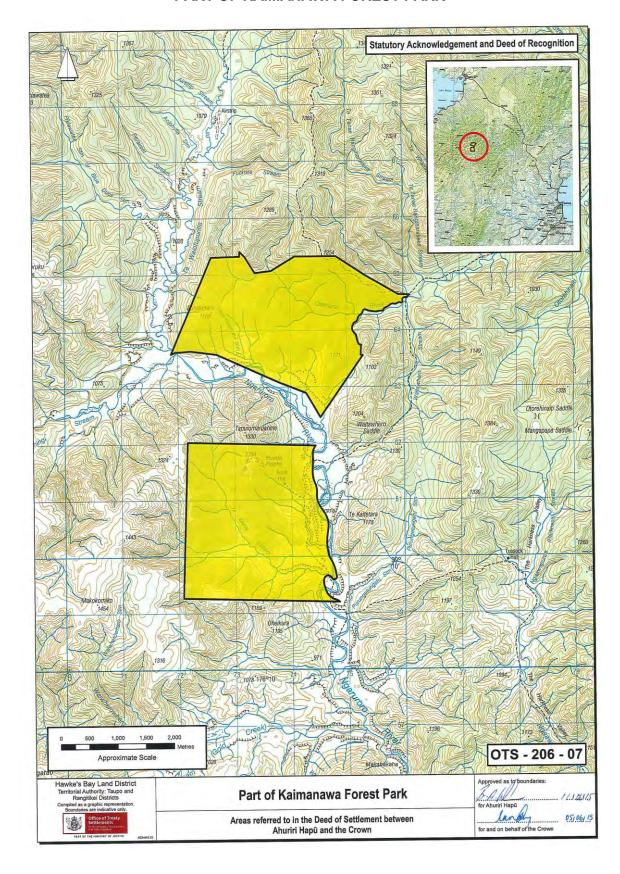
## 2: DEED PLANS: STATUTORY ACKNOWLEDGEMENT AND DEEDS OF RECOGNITION

## **HUTCHINSON SCENIC RESERVE**



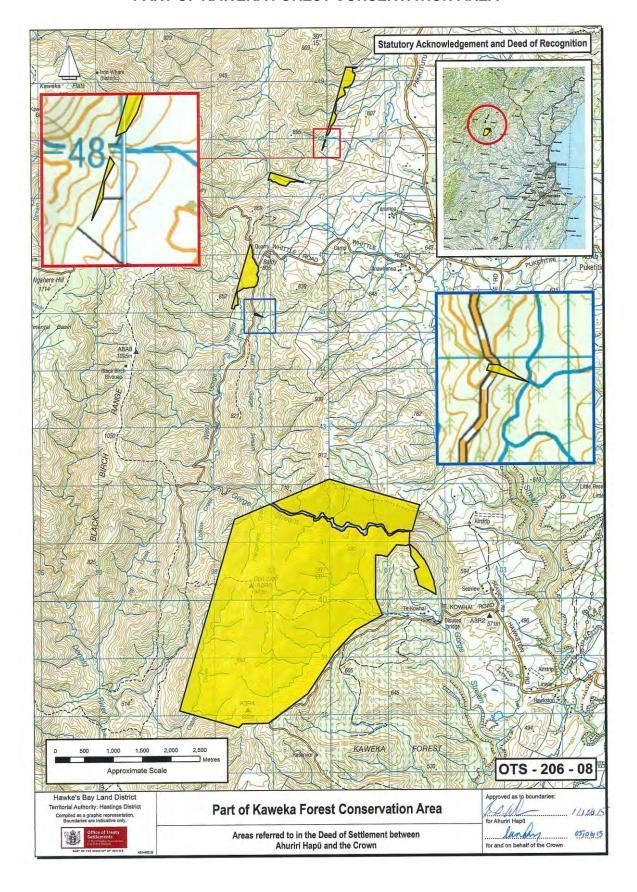
## 2: DEED PLANS: STATUTORY ACKNOWLEDGEMENT AND DEEDS OF RECOGNITION

## PART OF KAIMANAWA FOREST PARK



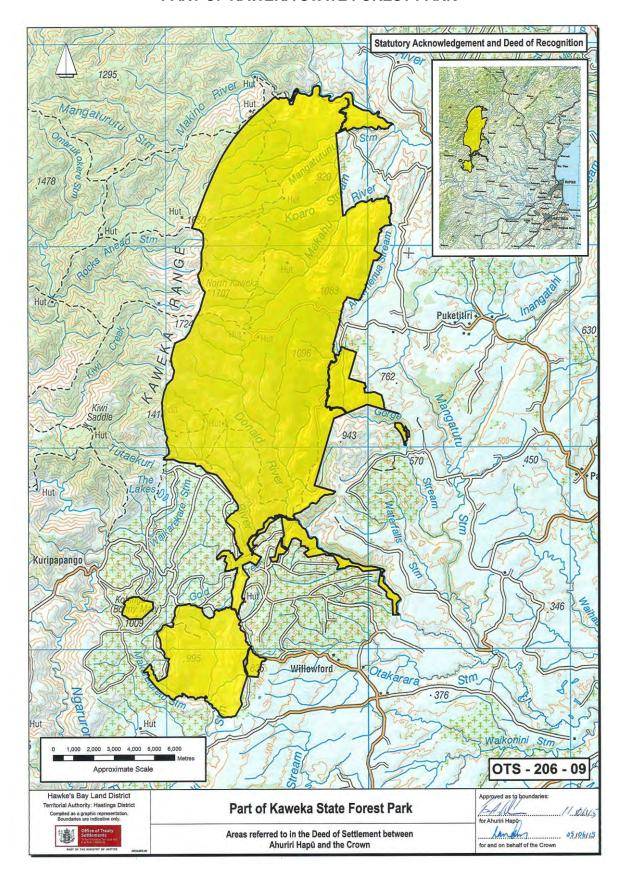
## 2: DEED PLANS: STATUTORY ACKNOWLEDGEMENT AND DEEDS OF RECOGNITION

## PART OF KAWEKA FOREST CONSERVATION AREA



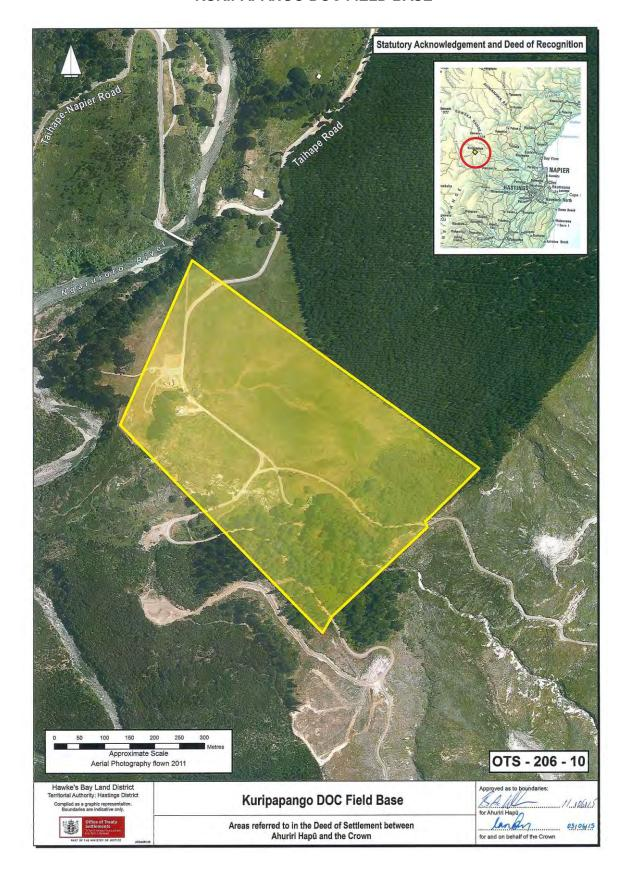
## 2: DEED PLANS: STATUTORY ACKNOWLEDGEMENT AND DEEDS OF RECOGNITION

## PART OF KAWEKA STATE FOREST PARK



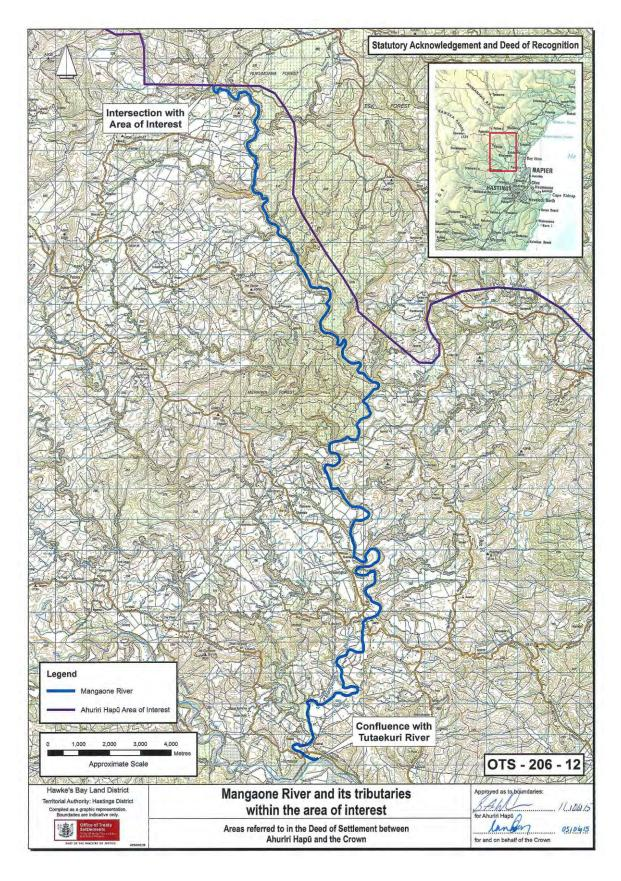
## 2: DEED PLANS: STATUTORY ACKNOWLEDGEMENT AND DEEDS OF RECOGNITION

## **KURIPAPANGO DOC FIELD BASE**



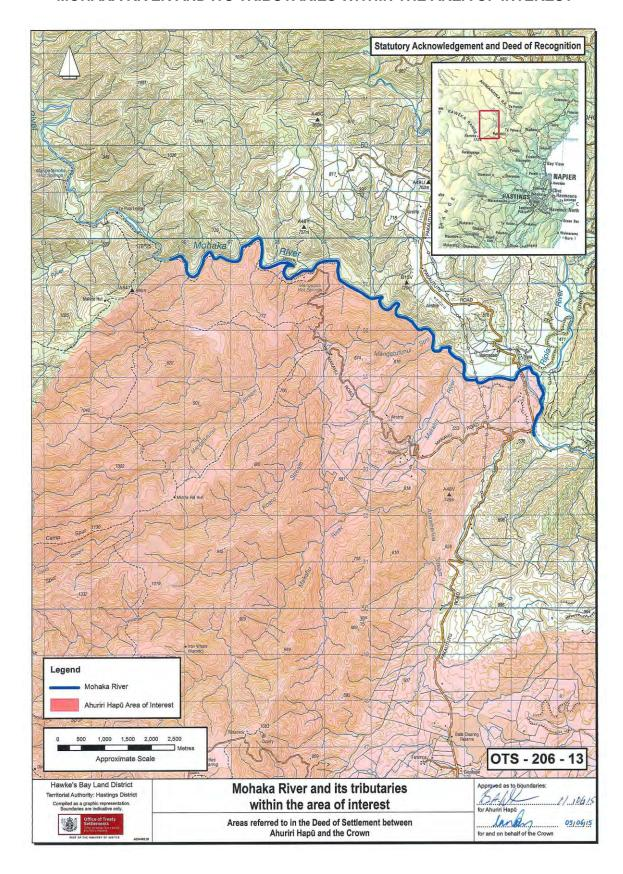
## 2: DEED PLANS: STATUTORY ACKNOWLEDGEMENT AND DEEDS OF RECOGNITION

## MANGAONE RIVER AND ITS TRIBUTARIES WITHIN THE AREA OF INTEREST



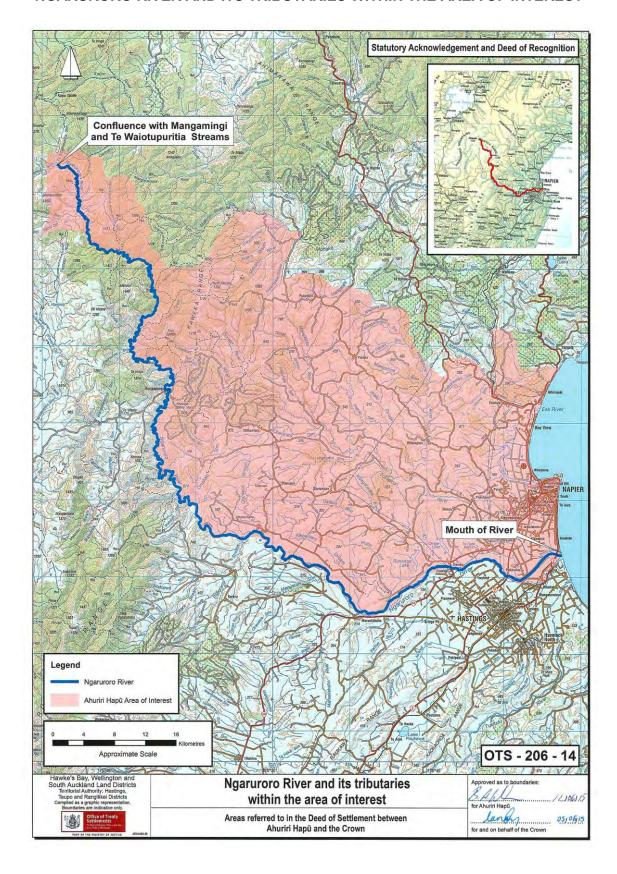
## 2: DEED PLANS: STATUTORY ACKNOWLEDGEMENT AND DEEDS OF RECOGNITION

## MOHAKA RIVER AND ITS TRIBUTARIES WITHIN THE AREA OF INTEREST



## 2: DEED PLANS: STATUTORY ACKNOWLEDGEMENT AND DEEDS OF RECOGNITION

## NGARURORO RIVER AND ITS TRIBUTARIES WITHIN THE AREA OF INTEREST



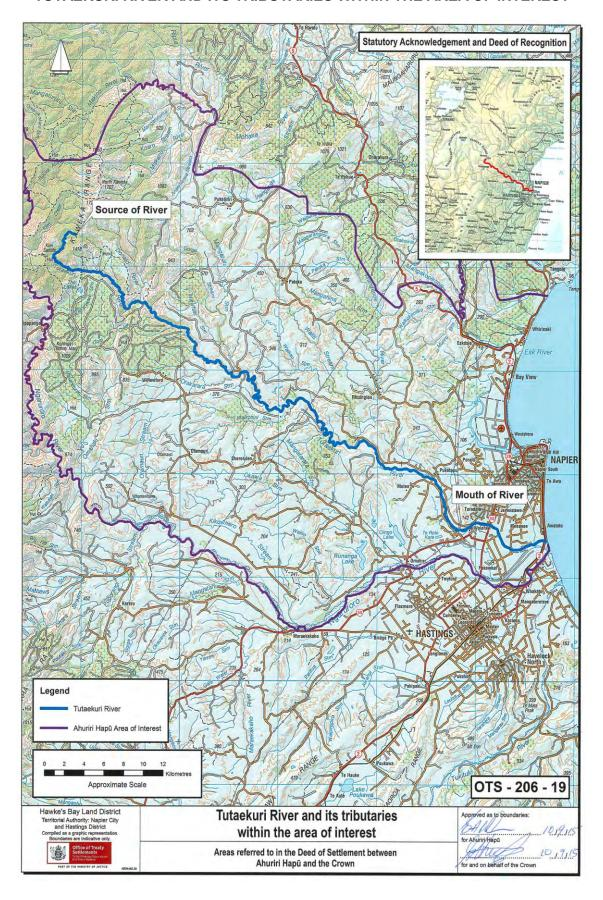
## 2: DEED PLANS: STATUTORY ACKNOWLEDGEMENT AND DEEDS OF RECOGNITION

## PUKETITIRI (PUKETITIRI FIELD CENTRE)



## 2: DEED PLANS: STATUTORY ACKNOWLEDGEMENT AND DEEDS OF RECOGNITION

## TUTAEKURI RIVER AND ITS TRIBUTARIES WITHIN THE AREA OF INTEREST



## 2: DEED PLANS: CULTURAL REDRESS PROPERTIES

## 2.4 CULTURAL REDRESS PROPERTIES

- PAKAKE
- CONSERVATION HOUSE PROPERTY
- HEIPIPI PA

## 2: DEED PLANS: CULTURAL REDRESS PROPERTIES

## **PAKAKE**



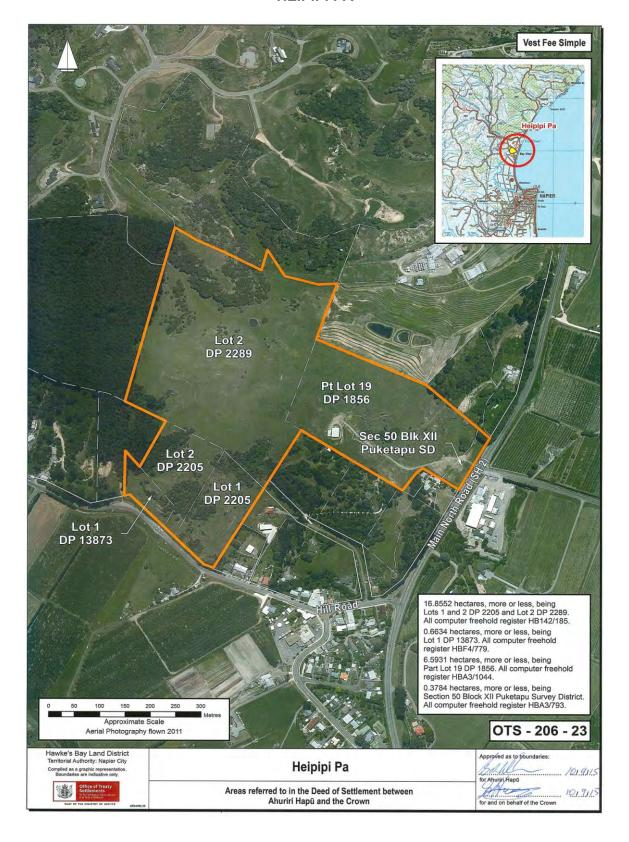
## 2: DEED PLANS: CULTURAL REDRESS PROPERTIES

## **CONSERVATION HOUSE PROPERTY**



## 2: DEED PLANS: CULTURAL REDRESS PROPERTIES

## **HEIPIPI PA**



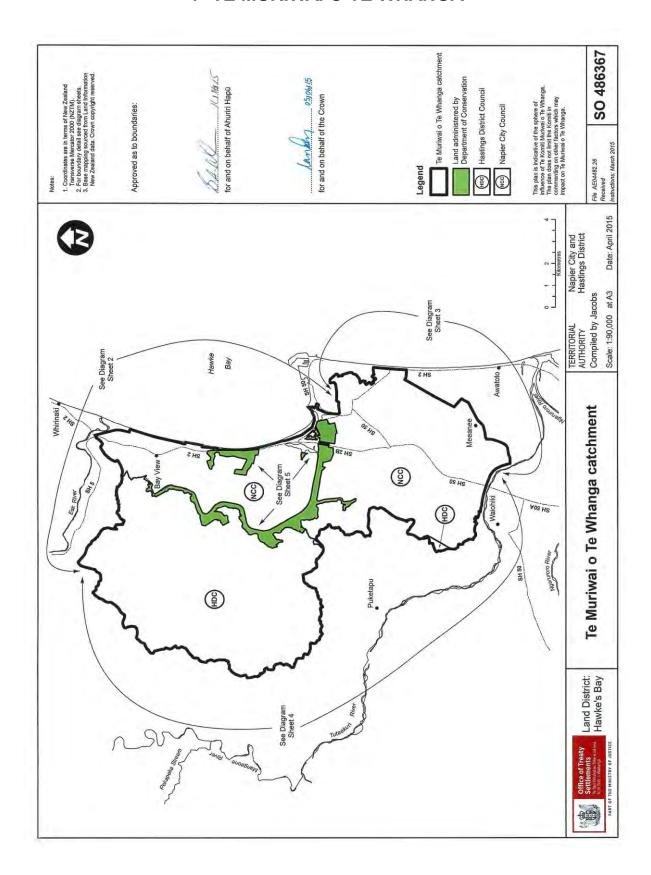
# 3 RFR LAND

Agency ID	Property	Description	Land holding agency
2708548	58 Severn Street (LIPS 11493)	Hawke's Bay Land District – Napier City 29.76 hectares, approximately, being Part Lot 1 DP 13036, Part Lot 1 DP 6313 and Part Lot 1 DP 13731. Part Gazette notice 319682.3. Subject to survey.  0.7 hectares, approximately, being Part Ahuriri Lagoon. Part Proclamation 1093. Subject to survey.  2.03 hectares, approximately, being Part Section 4 SO 9956 and Part Lot 1 DP 26579. Part computer freehold register HBW2/221. Subject to survey.	Land Information New Zealand
809	79 Napier Terrace (Hinepare Hostel)	Hawke's Bay Land District – Napier City  0.4 hectares, approximately, being Lots 1 and 2 and Part Lot 3 Deeds Plan 715, Lots 10 and 11 Deeds Plan 36, Lot 5 DP 4501 and Town Section 733, Napier. All Transfer 675061.2. Subject to survey.	Ministry of Justice (Office of Treaty Settlements)
1730	4959 Puketitiri Road (former school)	Hawke's Bay Land District – Hastings District  6.8341 hectares, more or less, being Section 30A Block XIV Pohue Survey District. All computer freehold register 422903.	Ministry of Justice (Office of Treaty Settlements)
780	2 Parade Street	Hawke's Bay Land District – Napier City  0.0536 hectares, more or less, being Lot 2 DP 6726. Part Transfer 698772.2.	Ministry of Justice (Office of Treaty Settlements)
1308	56 Coote Road	Hawke's Bay Land District – Napier City  0.1917 hectares, more or less, being Town Section 713 Town of Napier. All Gazette notice 707464.1.	Ministry of Justice (Office of Treaty Settlements)

## 3: RFR LAND

	T	T	T
1224	55 – 57 Coote Road (Ex- Napier prison)	Hawke's Bay Land District – Napier City  1.6146 hectares, more or less, being Lot 1 DP 22991. All computer freehold register HBP3/1127.	Ministry of Justice (Office of Treaty Settlements)
2733	Westshore School, Napier	Hawke's Bay Land District – Napier City  1.0117 hectares, more or less, being Lot 1 DP 3498. All computer freehold register HB72/65.  0.3060 hectares, more or less, being Lots 1, 2, 3, 4 and 5 DP 6167. All Proclamation 1977.	Ministry of Education
1947	2110 Puketitiri Road Rissington (former school)	Hawke's Bay Land District – Hastings District  0.8149 hectares, more or less, being Lot 2 DP 2177. All computer freehold register 628349.	Ministry of Justice (Office of Treaty Settlements)
	Kuripapango Field Base	Hawke's Bay Land District – Hastings District  25.5936 hectares, approximately, being Part Kohurau 2B Part Proclamation 483887.1.	Department of Conservation
	Puketitiri Field Base	Hawke's Bay Land District – Hastings District  1.0117 hectares, more or less, being Block 144 Patoka Crown Grant District. All Gazette 1974, p 1153.	Department of Conservation

## 4 TE MURIWAI O TE WHANGA



## **5 DRAFT SETTLEMENT BILL**